

India Meteorological Department (Ministry of Earth Sciences)

NATIONAL BULLETIN NO.12 (BOB/01/2024)

TIME OF ISSUE: 0530 HOURS IST DATED: 26.05.2024 FROM: INDIA METEOROLOGICAL DEPARTMENT (FAX NO. 24643965/24699216/24623220)

TO: CONTROL ROOM, NDM, MINISTRY OF HOME AFFAIRS (FAX.NO. 23093750)

CONTROL ROOM NDMA (FAX.NO. 26701729)

CABINET SECRETARIAT (FAX.NO.23012284, 23018638)

PS TO HON'BLE MINISTER FOR S & T AND EARTH SCIENCES (FAX NO.23316745)

SECRETARY, MOES (FAX NO. 24629777)

H.Q. (INTEGRATED DEFENCE STAFF AND CDS) (FAX NO. 23005137/23005147)

DIRECTOR GENERAL, DOORDARSHAN (23385843)

DIRECTOR GENERAL, AIR (23421105, 23421219)

PIB MOES (FAX NO. 23389042)

UNI (FAX NO. 23355841)

D.G. NATIONAL DISASTER RESPONSE FORCE (NDRF) (FAX NO. 26105912, 2436 3260)

DIRECTOR, PUNCTUALITY, INDIAN RAILWAYS (FAX NO. 23388503)

CHIEF SECRETARY, ANDAMAN & NICOBAR ISLANDS (FAX NO. 03192-232656)

CHIEF SECRETARY, GOVT. WEST BENGAL (FAX NO. 033-22144328)

CHIEF SECRETARY, GOVT. OF ODISHA (FAX NO. 0674 -2536660)

CHIEF SECRETARY, GOVT. OF ANDHRA PRADESH (FAX NO. 0863-2441029, 08645-246600)

CHIEF SECRETARY, GOVT. OF TAMIL NADU (FAX NO. 044-25672304)

CHIEF SECRETARY, GOVT. OF PUDUCHERRY (FAX NO. 0413-2337575, 2334145)

CHIEF SECRETARY, GOVT. OF TRIPURA (FAX NO. 0381-2414013, 2413200)

CHIEF SECRETARY, GOVT. OF MIZORAM (FAX NO. 0389-2322745, 2320588)

CHIEF SECRETARY, GOVT. OF MANIPUR (FAX NO. 0385-2452629)

CHIEF SECRETARY, GOVT. OF NAGALAND (FAX NO. 0370-2270057)

CHIEF SECRETARY, GOVT. OF ASSAM (FAX NO. 0361-2260900)

CHIEF SECRETARY, GOVT. OF MEGHALAYA (FAX NO. 0364-2225978)

Sub: Cyclonic Storm "Remal" (pronounced as "Re-Mal") over North Bay of Bengal (Cyclone Warning for West Bengal Coast: Orange Message)

The Cyclonic Storm "Remal" (pronounced as "Re-Mal") over North Bay of Bengal moved nearly northwards with a speed of 06 kmph during past 06 hours and lay centered at 0230 hrs IST of today, the 26th May, 2024 over North Bay of Bengal near latitude 19.4°N and longitude 89.4°E about 300 km south-southwest of Khepupara (Bangladesh), 290 km south-southeast of Sagar Islands (West Bengal), 410 km south-southeast of Digha (West Bengal) and 320 km south-southeast of Canning (West Bengal).

It is very likely to continue to move nearly northwards and intensify further into a **Severe Cyclonic Storm** during next 06 hours over North Bay of Bengal and **cross Bangladesh** and adjoining West Bengal coasts between Sagar Island and Khepupara, close to southwest of Mongla (Bangladesh) by 26th May midnight as a Severe Cyclonic Storm with wind speed of 110-120 gusting to 135 kmph.

Forecast track and intensity are given in the following table:

Date/Time	Position	Maximum sustained surface	Category of cyclonic
(IST)	(Lat. ⁰ N/ long. ⁰ E)	wind speed (Kmph)	disturbance
26.05.24/0230	19.4/89.4	80-90 gusting to 100	Cyclonic Storm
26.05.24/0530	19.8/89.4	85-95 gusting to 105	Severe Cyclonic Storm
26.05.24/1130	20.5/89.3	100-110 gusting to 120	Severe Cyclonic Storm
26.05.24/1730	21.4/89.3	110-120 gusting to 135	Severe Cyclonic Storm
26.05.24/2330	22.0/89.3	110-120 gusting to 135	Severe Cyclonic Storm
27.05.24/1130	23.2/89.7	60-70 gusting to 80	Cyclonic Storm
27.05.24/2330	24.3/90.3	40-50 gusting to 60	Depression

Warnings (Graphics Attached):

Heavy Rainfall Warning:

- (a) **West Bengal**: Light to moderate rainfall at most places with **heavy to very heavy** rainfall at a few places is likely over coastal districts of West Bengal and eastern districts of Gangetic West Bengal adjacent to Bangladesh on 26th & 27th with isolated **extremely heavy rainfall** (≥ 20 cm) over these districts on 26th May. The peak rainfall activity is likely during noon of 26th to noon of 27th May.
 - Light to moderate rainfall at most places with **heavy to very heavy rainfall** at isolated places likely over eastern districts of Sub-Himalayan West Bengal on 27th and 28th May.
- (b) **Odisha**: Light to moderate rainfall at most places with isolated **heavy rainfall** likely over North Coastal Odisha on 26th May.
- (c) **Northeastern States**: Light to moderate rainfall at most places with **heavy to very heavy rainfall** at isolated places is likely over Mizoram, Tripura and South Manipur on 26th and over Assam, Meghalaya, Arunachal Pradesh, Nagaland, Mizoram, Manipur & Tripura on 27th & 28th May. Isolated **extremely heavy rainfall** (≥ 20 cm) is also likely over Assam, Meghalaya on 27th & 28th May, Arunachal Pradesh on 28th May and Mizoram & Tripura on 27th May.

Wind Warning:

(a) Bay of Bengal:

- ❖ Gale wind speed reaching 80-90 kmph gusting to 100 kmph is likely to prevail over central Bay of Bengal till morning of 26th May and decrease thereafter becoming Squally wind speed reaching 50-60 kmph gusting to 70 kmph till morning of 27th May.
- ❖ Gale wind speed reaching 80-90 kmph gusting to 100 kmph prevailing over North Bay of Bengal is likely to increase becoming 85-95 kmph gusting to 105 kmph from early morning and 110-120 kmph gusting to 135 kmph from noon till midnight of 26th May. It is likely decrease thereafter becoming 70-80 kmph gusting to 90 kmph by morning on 27th May and squally wind speed reaching 45-55 kmph gusting to 65 kmph by evening of 27th May.

(b) Along & off Bangladesh and West Bengal coasts:

- ❖ Squally wind speed reaching 40-50 kmph gusting to 60 kmph is prevailing along & off Bangladesh and West Bengal & adjoining North Odisha coasts. It is likely to increase becoming gale wind speed reaching 60-70 kmph gusting to 80 kmph from morning of 26th May and 100-120 kmph gusting to 135 kmph along & off Bangladesh and adjoining West Bengal coasts from evening of 26th May till early morning of 27th May. It is likely decrease thereafter to become 60-70 kmph gusting to 80 kmph by afternoon and squally wind 50-60 kmph gusting to 70 kmph by night of 27th May.
- ❖ Squally wind speed reaching 40-50 kmph gusting to 60 kmph is likely to commence over Howrah, Hoogly, Kolkata and East Medinipur districts from evening of 26th May. It will increase gradually becoming Gale wind speed reaching 70-80 kmph gusting to 90 kmph over these districts during night of 26th May except East Medinipur where the wind speed may reach up to 60-70 kmph gusting to 80 kmph during the same period.

(c) Along & off Odisha coasts:

Squally wind speed reaching 40-50 kmph gusting to 60 kmph is likely to prevail till 27th May morning.

(d) South Bay of Bengal, Andaman Islands and Andaman Sea:

Squally wind speed reaching 40-50 kmph gusting to 60 kmph is likely over Andaman Islands and North Andaman Sea during next 12 hours.

(e) Northeastern States:

Squally wind speed reaching 50-60 kmph gusting to 70 kmph is likely over Mizoram Tripura & south Manipur on 26th & 27th May and **40-50 kmph gusting to 60 kmph** is likely over South Assam and Meghalaya on 27th May.

Storm surge warning:

Storm surge of about 1 meter height above astronomical tide is likely to inundate low lying areas of coastal West Bengal and 3-4 m above astronomical tide likely to inundate low lying areas of coastal Bangladesh around the time of landfall.

Sea condition warning:

(a) Central and North Bay of Bengal:

Very rough to high sea condition is likely to prevail over central Bay of Bengal on 26th May and High to Very High over North Bay of Bengal till 27th May morning.

(b) Along & off Bangladesh and West Bengal coasts

Rough to very rough sea condition is prevailing along & off Bangladesh and West Bengal coasts. It would become high to very high along & off Bangladesh and West Bengal coasts from 26th morning onwards till 27th May morning.

(c) Along &off North Odisha coast:

Rough to very rough sea condition is likely along & off North Odisha coast till 27th May morning.

(d) Along & off Andaman Islands:

Rough to very rough sea condition is likely over Andaman Islands and North Andaman Sea during next 12 hours.

Damage Expected over South & North 24 Parganas, Howrah, Hoogly, Kolkata & adjoining East Medinipur districts of west Bengal:

- ➤ Major damage to thatched houses/ huts. Possibilities of damage to vulnerable structure.
- Unattached metal sheets may fly.
- > Breaking of tree branches, uprooting of trees. Major damage to banana and papaya trees. Dead limbs may blow off from trees.
- ➤ Damage to power and communication lines due to breaking of branches and uprooting of trees.
- ➤ Damage to Kutcha and minor damage to Pucca roads due to heavy rain.
- ➤ Damage to paddy crops, horticultural crops and orchards.
- ➤ Inundation of low-lying areas and localized flooding
- Occasional reduction in visibility due to heavy rainfall.
- > Disruption of traffic due to water logging and squally winds

Action Suggested for South & North 24 Parganas, Howrah, Hoogly, Kolkata & adjoining East Medinipur districts of West Bengal:

- > Total suspension of fishing operations.
- > Surface transport and shipping operations need to be regulated
- ➤ Onshore & Offshore operation need to be regulated as per guidelines
- > Coastal hutment dwellers to move to safer places.
- People in affected areas to remain indoors.
- Avoid going to areas that face the water logging problems often.
- Avoid staying in vulnerable structure.

Fishermen Warning (graphics attached):

Fishermen are advised not to venture into South Bay of Bengal and Andaman Sea till 26th May, central Bay of Bengal till 26th May and North Bay of Bengal till 27th May. Fishermen out at sea are advised to return to the coast.


The system is under continuous surveillance and the next message will be issued at 0530 hours IST of today, the 26th May, 2024.

(Krishna Mishra)

Scientist C, Cyclone Warning Division, New Delhi

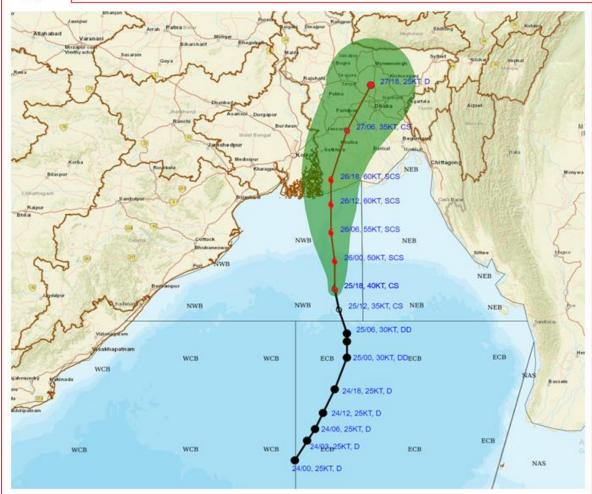
Copy to: ACWC Kolkata/ ACWC Chennai/ CWC Bhubaneswar/CWC Visakhapatnam/MO Port Blair/RMC Guwahati







FORECAST TRACK ALONGWITH CONE OF UNCERTAINITY IN ASSOCIATION WITH CYCLONIC STORM 'REMAL' OVER NORTH AND ADJOINING EASTCENTRAL BAY OF BENGAL BASED ON 1800 UTC (2330 IST) OF 25TH MAY 2024.



DATE/TIME IN UTC IST=UTC + 0530

L: LOW PRESSURE AREA

WML: WELL MARKED LOW PRESSURE AREA

D: DEPRESSION (17-27 KT)
DD: DEEP DEPRESSION (28-33 KT)
CS: CYCLONIC STORM (34-47 KT)

CS: CYCLONIC STORM (34.47 KT)
SCS: SEVERE CYCLONIC STORM (48.63KT)
VSCS: VERY SEVERE CYCLONIC STORM (64.89 KT)
ESCS: EXTREMELY SEVERE CYCLONIC STORM (90.119 KT)

SuCS: SUPER CYCLONIC STORM № 120 KT)

LESS THAN 34 KT

34.47 KT

≥ 48 KT

OBSERVED TRACK

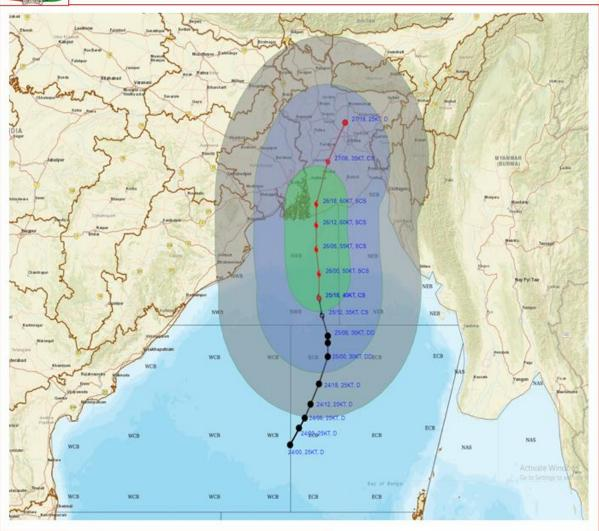
FORECAST TRACK

CONE OF UNCERTAINTY

Forecast	DISTANCE (KM) AND DIRECTION FROM STATIONS			
Date and Time (UTC)	Canning	Khepupara	SAGAR ISLAND	
25.05.24/1800	330, SSE	310, SSW	290, SSE	
26.05.24/1800	80, ESE	100, W	140, ENE	
27.05.24/1800	290, NE	260, N	380, NE	



FORECAST TRACK ALONGWITH QUADRANT WIND DISTRIBUTION IN ASSOCIATION WITH CYCLONIC STORM 'REMAL' OVER NORTH AND ADJOINING EASTCENTRAL BAY OF BENGAL BASED ON 1800 UTC (2330 IST) OF 25TH MAY 2024.



DATE/TIME IN UTC IST=UTC + 0530 L: LOW PRESSURE AREA

WML: WELL MARKED LOW PRESSURE AREA

D: DEPRESSION (17-27 KT) DD: DEEP DEPRESSION (28-33 KT)

CS: CYCLONIC STORM (3447 KT)
SCS: SEVERE CYCLONIC STORM (48.63KT)
VSCS: VERY SEVERE CYCLONIC STORM (64.89 KT) ESCS: EXTREMELY SEVERE CYCLONIC STORM (90-119 KT)

Sucs: SUPER CYCLONIC STORM @ 120 KT)

LESS THAN 34 KT

34-47 KT

≥ 48 KT

OBSERVED TRACK FORECAST TRACK CONE OF UNCERTAINTY

AREA OF MAXIMUM SUSTAINED WIND SPEED:

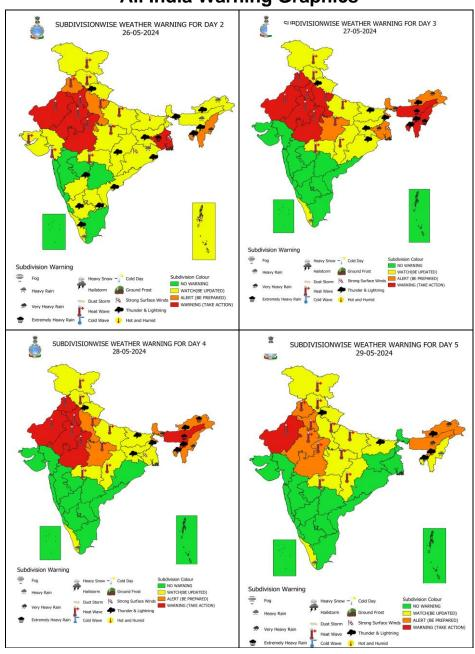
28-33 KT (52-61 KMPH) 34-49 KT (62-91 KMPH)

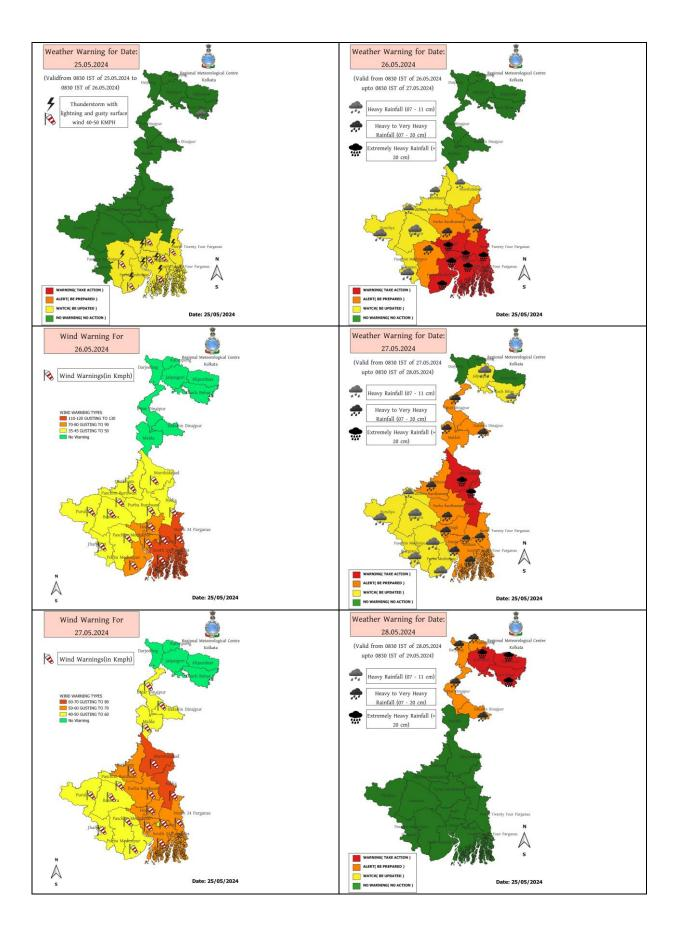
50-63 KT (92-117 KMPH) ≥ 64 KT (≥118 KMPH)

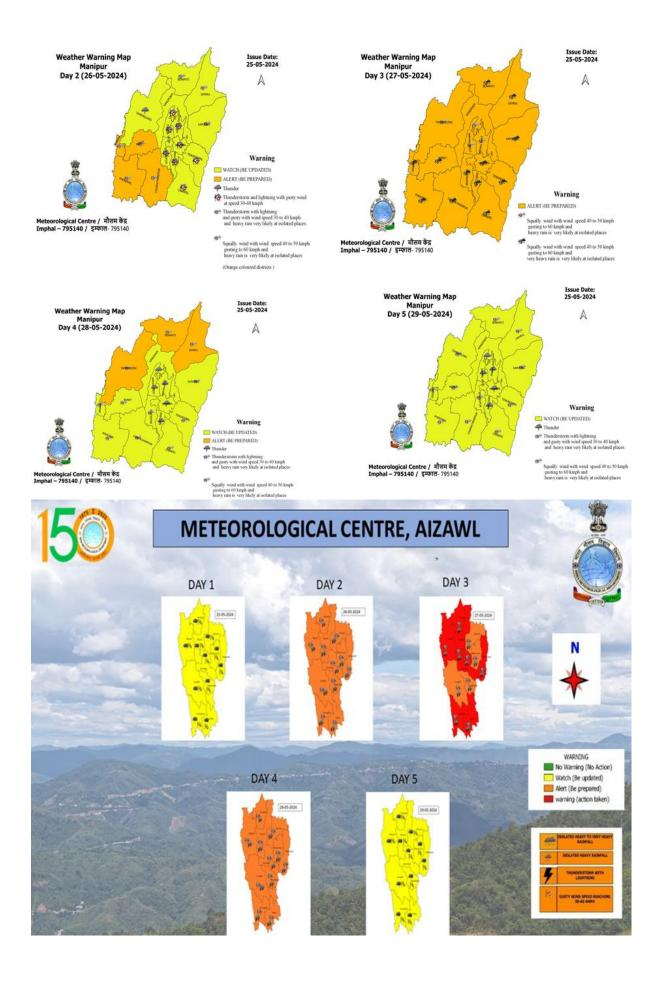
	IMPACT OVER THE SEA
	· · · · · · · · · · · · · · · · · · ·

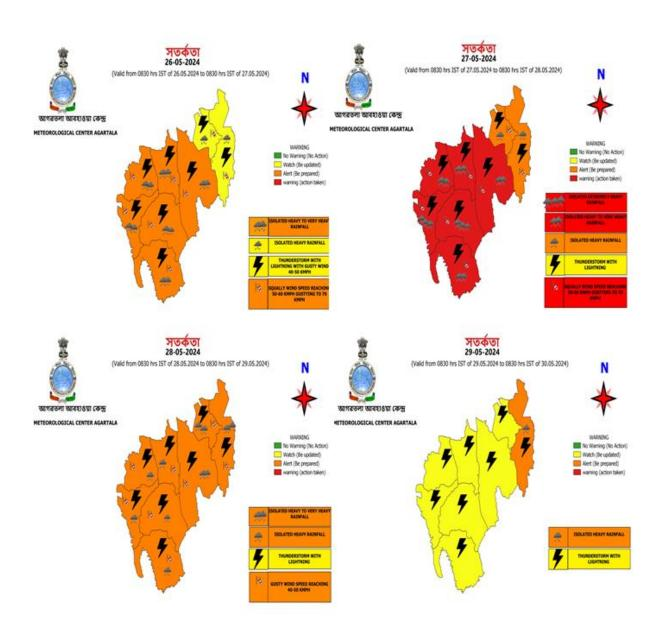
MSW (knot/kmph)	Impact	Action
28-33 (52-61)	Very rough seas	Total suspension of fishing operations
34-49 (62-91)	High to very high seas	Total suspension of fishing operations
50-63 (92-117)	Very high seas	Total suspension of fishing operations
≥ 64 (≥118)	Phenomenal	Total suspension of fishing operations

All India Warning Graphics

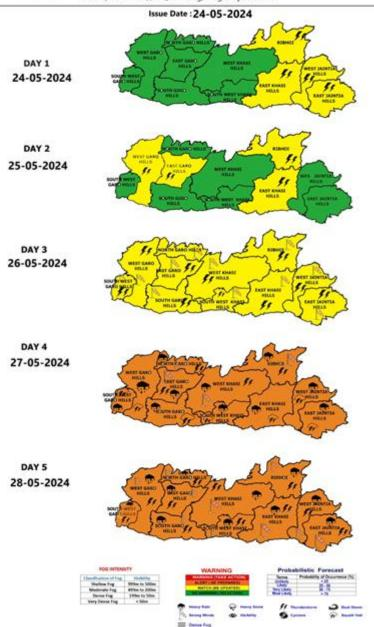


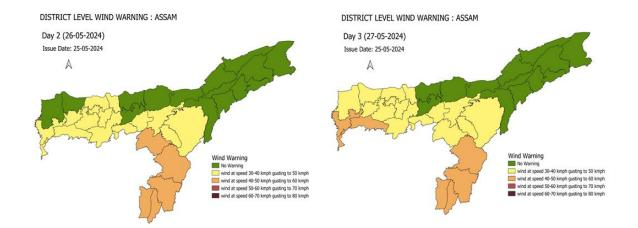








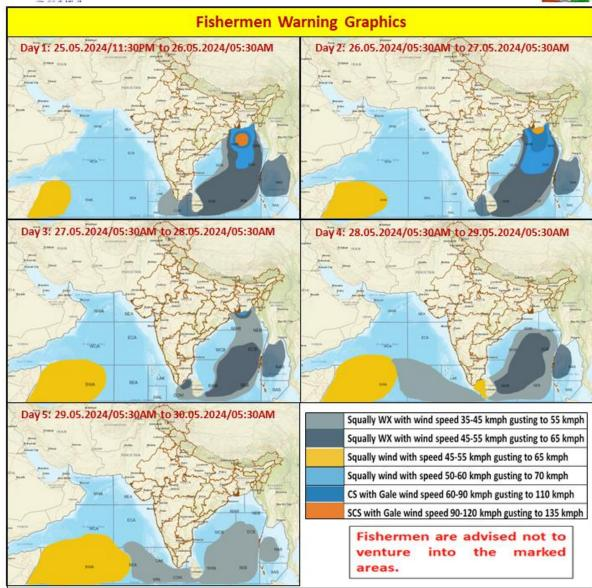




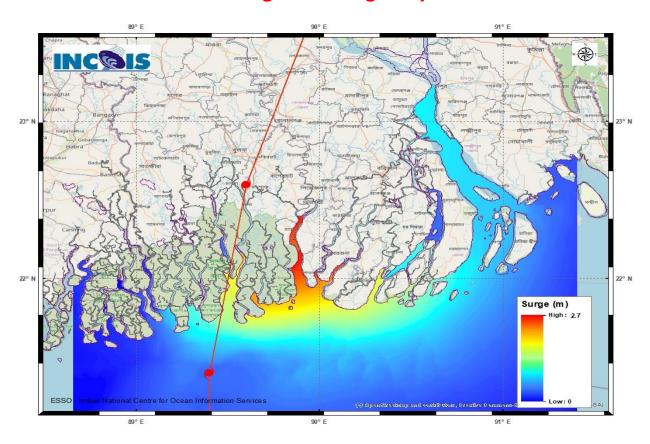
Fishermen Warning Graphics







Storm Surge Warning Graphics



WIND AND FLOOD HAZARD MAPS FOR WEST

