

India Meteorological Department (Ministry of Earth Sciences)

NATIONAL BULLETIN NO. 14 (LAND/01/2024)

TIME OF ISSUE: 1200 HOURS IST

DATED:05.08.2024

FROM: INDIA METEOROLOGICAL DEPARTMENT (FAX NO. 24643965/24699216/24623220)

TO: CONTROL ROOM, NDM, MINISTRY OF HOME AFFAIRS (FAX.NO. 23093750) CONTROL ROOM NDMA (FAX.NO. 26701729) CABINET SECRETARIAT (FAX.NO.23012284, 23018638) PS TO HON'BLE MINISTER FOR S & T AND EARTH SCIENCES (FAX NO.23316745) SECRETARY, MOES (FAX NO. 24629777) H.Q. (INTEGRATED DEFENCE STAFF AND CDS) (FAX NO. 23005137/23005147) **DIRECTOR GENERAL, DOORDARSHAN (23385843)** DIRECTOR GENERAL, AIR (23421105, 23421219) PIB MOES (FAX NO. 23389042) UNI (FAX NO. 23355841) D.G. NATIONAL DISASTER RESPONSE FORCE (NDRF) (FAX NO. 26105912, 2436 3260) DIRECTOR, PUNCTUALITY, INDIAN RAILWAYS (FAX NO. 23388503) CHIEF SECRETARY, WEST BENGAL (FAX NO. 033-22144328) CHIEF SECRETARY, JHARKHAND (FAX NO. 0651-2400255) CHIEF SECRETARY, CHHATTISGARH (FAX NO. 0771-2221206) CHIEF SECRETARY, BIHAR (FAX NO. 0612-2217085) CHIEF SECRETARY, MADHYA PRADESH (FAX NO. 0755-2441076) CHIEF SECRETARY, UTTAR PRADESH (FAX NO.0522-2239283) CHIEF SECRETARY, RAJASHTHAN (FAX NO. 0141-2227114) CHIEF SECRETARY, GUJARAT (FAX NO. 079-23250305)

Sub: Depression over Northeast Rajasthan and neighbourhood

The depression over Northeast Rajasthan and adjoining northwest Madhya Pradesh moved west-northwestwards with a speed of 22 kmph during past 6 hours and lay centered at 0830 hours IST of today, the 5th August over Northeast Rajasthan and neighbourhood near latitude 26.5°N and longitude 75.6°E, about 40 km south-southwest of Jaipur (Rajasthan), 100 km east of Ajmer (Rajasthan), 130 km south-southeast of Sikar (Rajasthan) and 280 km southeast of Bikaner (Rajasthan).

It is likely to continue to move west-northwestwards across North Rajasthan and weaken further into a well marked low pressure area during next 12 hours.

Warnings (Graphics Attached):

(i) Rainfall Warning:

East Rajasthan:

Light to moderate rainfall at most places is very likely with **heavy to very heavy rainfall** at isolated places on 5th and heavy rainfall at isolated places on 6th August.

West Rajasthan:

Light to moderate rainfall at most places is very likely with **heavy to extremely heavy rainfall** at isolated places on 5th and heavy to very heavy rainfall at isolated places on 6th August.

Gujarat region:

Light to moderate rainfall at most places is very likely with **heavy to very heavy rainfall** at a few places on 5th and **heavy rainfall** at isolated places on 6th August.

Saurashtra & Kutch:

Light to moderate rainfall at many places is very likely with heavy rainfall at isolated places on 5th August.

West Madhya Pradesh:

Light to moderate rainfall at most places is very likely with **heavy rainfall** at isolated places on 05th August.

Madhya Maharashtra:

Light to moderate rainfall at most places is very likely with **heavy to very heavy rainfall** at a few places on 5th and **heavy rainfall** at isolated places on 6th August.

Konkan & Goa:

Light to moderate rainfall at most places with **heavy rainfall** at a few places is very likely on 5th & 6th August.

(ii) Flash Flood Guidance (Graphics Attached):

24 hours Outlook for the Flash Flood Risk (FFR) till 0530 IST of 06-08-2024 :

Low to Moderate flash flood risk likely over few watersheds & neighbourhoods of East Rajasthan and West Rajasthan Met Sub-divisions during next 24 hours. Surface runoff/ Inundation may occur at some fully saturated soils & low-lying areas over (Area of Concern) AoC as shown in map due to expected rainfall occurrence in next 24 hours.

Low to Moderate flash flood risk likely over few watersheds & neighbourhoods of South Gujarat Region and Konkan & Goa Met Sub-divisions during next 24 hours. Surface runoff/ Inundation may occur at some fully saturated soils & low-lying areas over AoC as shown in map due to expected rainfall occurrence in next 24 hours.

(iii) Wind warning:

 Strong wind speed reaching 30-40 kmph gusting to 50 kmph is very likely over Rajasthan and adjoining West Madhya Pradesh on 5th August.

(iv) Impact Expected

- Localized Flooding of roads, water logging in low lying areas and closure of underpasses mainly in urban areas of the above region.
- > Occasional reduction in visibility due to heavy rainfall.
- Disruption of traffic in major cities due to water logging in roads leading to increased travel time.
- > Surface runoff/ inundation may occur at some fully saturated soils & low-lying areas
- Minor damage to kutcha roads.
- > Possibilities of damage to vulnerable structure.
- > Localized Landslides/Mudslides/landslips/mud slips/land sinks/mud sinks.
- > Damage to horticulture and standing crops in some areas due to inundation.
- It may lead to riverine flooding in some river catchments (for riverine flooding please visit Web page of CWC)

(v) Action Suggested

> Check for traffic congestion on your route before leaving for your destination.

- > Follow any traffic advisories that are issued in this regard.
- > Avoid going to areas that face the water logging problems often.
- > Avoid staying in vulnerable structure.

(vi) Agromet advisories for Heavy Rainfall likely over various parts of the country

- Make provision for draining out excess water from crop fields to avoid water stagnation in West Bengal, Sub Himalayan West Bengal, Odisha, Jharkhand, Bihar, Rajasthan, Madhya Pradesh, Chhattisgarh.
- > Provide mechanical support to horticultural crops and staking to vegetables.

Next bulletin will be issued at 1430 hours IST of today, the 5th August, 2024.

(Ananda Kumar Das) Scientist-F, Cyclone Warning Division, New Delhi

Copy to: ACWC Kolkata/RMC, New Delhi/RMC, Nagpur/MC, Ranch/MC, Raipur/MC, Patna/MC, Bhopal/MC, Jaipur/CWC Bhubaneswar/MC, Lucknow/RMC, Mumbai/MC, Ahmedabad

24 hours cumulative realised rainfall (in cm) ending at 0830 hours IST of 5th August

East Rajasthan: Nagrarfort (Tonk) 32, Hindoli (Bundi) 22, Jahazpur (Bhilwara) 21, Bundi (Bundi) 19, Sarwar (Ajmer) 18, Kekri (Ajmer) 18, Sawar (Ajmer) 17, Geola Sr (Ajmer) 17, Deoli (Tonk) 17, Kishanganj (Baran) 16, Mangliawas (Ajmer) 15, Mangrol (Baran) 15, Bakani (Jhalawar) 13, Pisagan (Ajmer) 13, Uniara / Aligarh (Tonk) 12, Deogarh (Rajsamand) 12, Bhinay (Ajmer) 11, Badesar (Chittorgarh) 11, Shahpura (Bhilwara) 11, Baran (Baran) 11, Malpura (Tonk) 11, Patan (Bundi) 11, Mandalgarh (Bhilwara) 11, Nayanagar/beawar (Ajmer) 11, Todaraisingh (Tonk) 11, Talera (Bundi) 11, Bhainsroadgarh (Chittorgarh) 10, Nainwa (Bundi) 10, Tatgarh (Ajmer) 10, Pratapgarh (Pratapgarh) 10, Tonk Tehsil (Tonk) 10, Atru (Baran) 10, Nimbahera (Chittorgarh) 10, Masuda (Ajmer) 9, Pachpahar (Jhalawar) 9, Pushkar (Ajmer) 9, Jhalarapatan (Jhalawar) 9, Piplu (Tonk) 9, Nasirabad (Aimer) 9, Bijoliya (Bhilwara) 8, Kotri (Bhilwara) 8, Pirawa (Jhalawar) 8, Shahabad (Baran) 8, Ladpura (Kota) 8, Indergarh (Bundi) 8, Gangdhar (Jhalawar) 8, Aklera (Jhalawar) 8, Chothkabarwara (Sawai Madhopur) 7, Degod (Kota) 7, Kota (Kota) 7, Mavli (Udaipur) 7, Anta (Baran) 7, Ramganjmandi (Kota) 7, Arai (Ajmer) 7, Railmagra (Rajsamand) 7, Chittorgarh (Chittorgarh) 7, Begu (Chittorgarh) 7, Jhalawar (Jhalawar) 7, Rashmi (Chittorgarh) 7, Dug (Jhalawar) 7,

West Rajasthan: Sojat (Pali) 26, Degana (Nagaur) 10, Raipur (Pali) 9, Bilara (Jodhpur) 9, Jaitran (Pali) 6,

Gujarat Region: Khergam (Navsari) 23, Dharampur (Valsad) 18, Kaprada (Valsad) 17, Dangs (Dangs) 16, Chikhli (Navsari) 15, Vansda (Navsari) 14, Waghai (Dangs) 14, Valsad (Valsad) 14, Dang (Dangs) 13, Pardi (Valsad) 13, Daman (Daman) 13, Subir (Dangs) 11, Dolvan (Tapi) 11, Valsad (Valsad) 11,

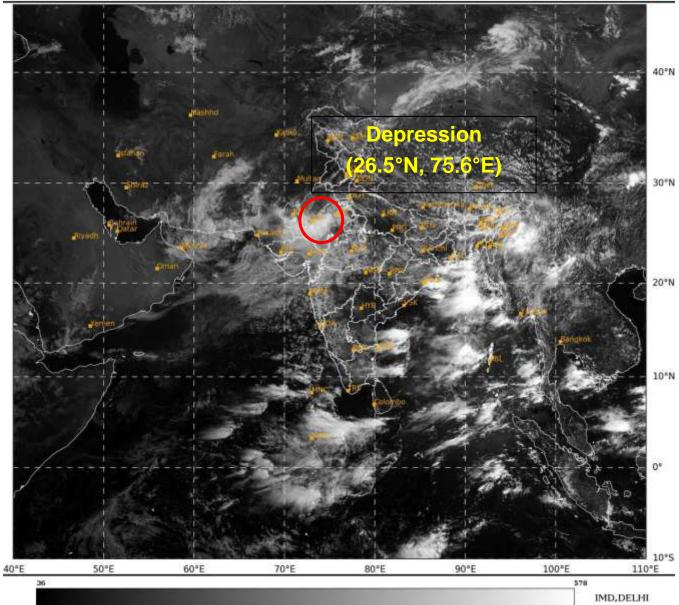
Madhya Maharashtra: Surgana (Nashik) 20, Lonavala (Pune) 15, Igatpuri (Nashik) 14, Peth (Nashik) 12, Mahabaleshwar- (Satara) 12, Ozharkheda - (Nashik) 11, Yaval (Jalgaon) 11, Trimbakshwar (Nashik) 10, Harsul (Nashik) 9, Paud Mulshi (Pune) 7, Velhe (Pune) 6, Dindori (Nashik) 6;

East Madhya Pradesh: Buxwaha (Chhatarpur) 15, Orchha (Niwari) 15, Hatta (Damoh) 14, Patera (Damoh) 12, Bina (Sagar) 12, Shahgarh (Sagar) 11, Malthone (Sagar) 11, Mohangarh (Tikamgarh) 9, Amarkantak (Anuppur) 9, Panagar (Jabalpur) 9, Khargapur (Tikamgarh) 8, Junnardeo (Chindwara) 8, Prithvipur (Niwari) 7, Badagaon Dhasan (Tikamgarh) 7, Palera (Tikamgarh) 7, Niwari (Niwari) 7,

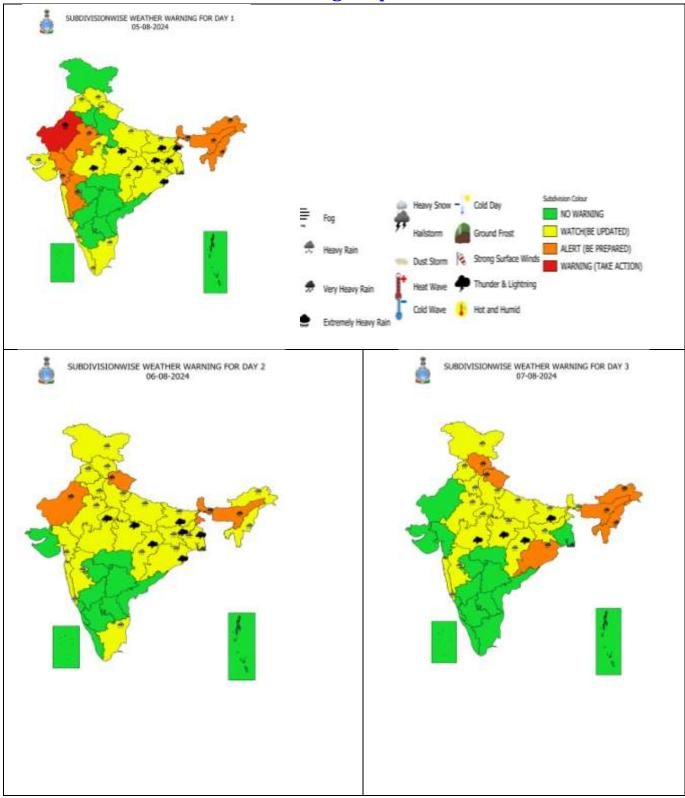
West Madhya Pradesh: Malhargarh (Mandsaur) 15, Karhal (Sheopur) 14, Jawad (Neemuch) 13, Pohri (Shivpuri) 13, Kolaras (Shivpuri) 12, Sheopur-aws (Sheopur) 11, Karera (Shivpuri) 11, Pichhore (Shivpuri) 10, Bamori (Guna) 10, Zirapur (Rajgarh) 9, Narwar (Shivpuri) 9, Badoda (Sheopur) 9, Manasa (Neemuch) 9, Shivpuri (Shivpuri) 9, Kayampur (Mandsaur) 9, Raghogarh (Guna) 8, Dhundhadaka (Mandsaur) 8, Biaora (Rajgarh) 8, Khirkiya-arg (Harda) 8, Barod (Agar-malwa) 8, Bhanpura (Mandsaur) 7, Bhimpur (Betul) 7, Nepanagar (Burhanpur) 7, Susner (Agar-malwa) 7, Bairad (Shivpuri) 7, Neemuch (Neemuch) 7, Shamgarh (Mandsaur) 7, Badarwas (Shivpuri) 7, Sitamau (Mandsaur) 7, Pachore (Rajgarh) 7,

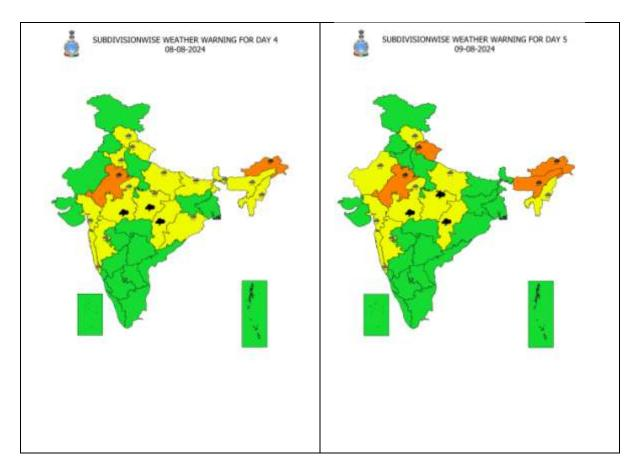
Konkan & Goa: Vikramgad (Palghar) 15, Jawhar (Palghar) 15, Mokheda (Palghar) 9, Talasari (Palghar) 9, Khalapur (Raigad) 8, Pen (Raigad) 8, Palghar (Palghar) 7, Matheran (Raigad) 7,

SAT : INSAT-3DR IMG Visible Count 0.65 um L1C Mercator 05-08-2024/(0415 to 0442) GMT 05-08-2024/(0945 to 1012) IST



Warning Graphics

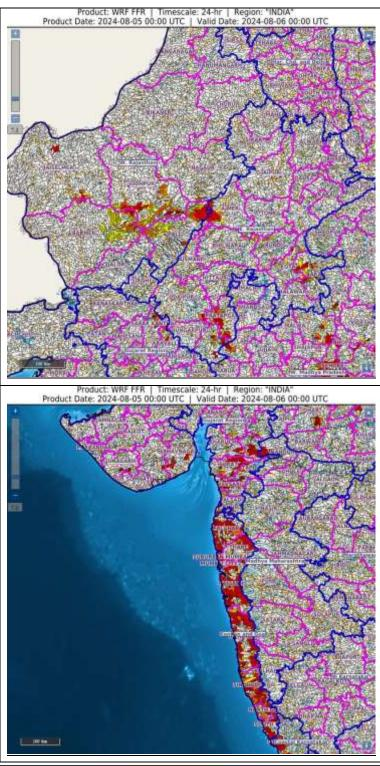


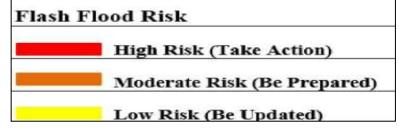


- Action may be taken based on **ORANGE** AND **RED** COLOUR warnings.
- Vulnerable regions likely urban and hilly areas action may be initiated for heavy rainfall warning.
- As the lead period increases forecast accuracy decreases.

Flash Flood Guidance

24 hours Outlook for the Flash Flood Risk (FFR) till 0530 IST of 06-08-2024 : Low to Moderate flash flood risk likely over few watersheds & neighbourhoods of East Rajasthan and West Rajasthan Met Sub-divisions during next 24 hours. Surface runoff/ Inundation may occur at some fully saturated soils & low-lying areas over AoC as shown in map due to expected rainfall occurrence in next 24 hours. 24 hours Outlook for the Flash Flood Risk (FFR) till 0530 IST of 06-08-2024 : Low to Moderate flash flood risk likely over few watersheds & neighbourhoods of South Gujarat Region and Konkan & **Goa** Met Sub-divisions during next 24 hours. Surface runoff/ Inundation may occur at some fully saturated soils & low-lying areas over AoC as shown in map due to expected rainfall occurrence in next 24 hours.







OBSERVED AND FORECAST TRACK ALONGWITH WIND DISTRIBUTION IN ASSOCIATION WITH DEPRESSION OVER NORTHEAST RAJASTHAN AND NEIGHBOURHOOD BASED ON 0830 IST (0300 UTC) OF 05th AUGUST, 2024.

