

India Meteorological Department

(Ministry of Earth Sciences)

NATIONAL BULLETIN NO.: 01 (BOB/03/2023)

TIME OF ISSUE: 0950 HOURS IST

DATED: 08.09.2023

FROM: INDIA METEOROLOGICAL DEPARTMENT (FAX NO. 24643965/24699216/24623220) TO: CONTROL ROOM, NDM, MINISTRY OF HOME AFFAIRS (FAX.NO. 23093750) CONTROL ROOM NDMA (FAX.NO. 26701729) CABINET SECRETARIAT (FAX.NO.23012284, 23018638) PS TO HON'BLE MINISTER FOR S & T AND EARTH SCIENCES (FAX NO.23316745) SECRETARY, MOES (FAX NO. 24629777) H.Q. (INTEGRATED DEFENCE STAFF AND CDS) (FAX NO. 23005137/23005147) DIRECTOR GENERAL, DOORDARSHAN (23385843) DIRECTOR GENERAL, AIR (23421105, 23421219) PIB MOES (FAX NO. 23389042) UNI (FAX NO. 23355841) D.G. NATIONAL DISASTER RESPONSE FORCE (NDRF) (FAX NO. 26105912, 2436 3260) DIRECTOR, PUNCTUALITY, INDIAN RAILWAYS (FAX NO. 23388503) CHIEF SECRETARY, WEST BENGAL (FAX NO. 033-22144328) CHIEF SECRETARY, ODISHA (FAX NO. 0674-2536660) CHIEF SECRETARY, ANDHRA PRADESH (FAX NO. 0863-2441029, 08645-246600) CHIEF SECRETARY, JHARKHAND (FAX NO. 0651-2400255) CHIEF SECRETARY, CHHATTISGARH (FAX NO. 0771-2221206) CHIEF SECRETARY, TELANGANA (FAX NO. 040-23453700) ADMINISTRATOR, ANDAMAN & NICOBAR ISLANDS (FAX NO. 03192- 232656)

Sub: Depression formed over westcentral and adjoining northwest Bay of Bengal

Yesterday's well-marked low pressure area over northwest & central Bay of Bengal concentrated into a depression and lay centered at 0530 hours IST of today, the 8th September, 2024 over westcentral and adjoining northwest Bay of Bengal near latitude 18.0°N and longitude 87.0°E, about 310 km east of Kalingapatnam (Andhra Pradesh), 260 km east-southeast of Gopalpur(Odisha), 290 km south-southeast of Paradip (Odisha) and 410 km south of Digha (West Bengal).

It is very likely to move nearly northwestwards towards north Odisha-West Bengal coasts and intensify into a deep depression during next 24 hours. Thereafter, it is very likely to move west-northwestwards across north-Odisha-Gangetic West Bengal, Jharkhand and adjoining north Chhattisgarh during subsequent 2 days.

Warnings:

(i) Rainfall warning

Coastal Andhra Pradesh & Yanam: Light to moderate rainfall at most places is very likely with heavy to very heavy rainfall at a few places and extremely heavy rainfall at isolated places on 08th and 9th and heavy rainfall on 10th September.

Odisha: Light to moderate rainfall at most places is very likely with heavy to very heavy rainfall at isolated places very likely during 08th-10th; extremely heavy rainfall at isolated places over south Odisha on 9th; heavy to very heavy rainfall on10th and heavy rainfall on 11th September.

Telangana: Light to moderate rainfall at many places is likely with heavy to very heavy rainfall at isolated places very likely on 08th& 9th; heavy rainfall on 10th September.

Chhattisgarh: Light to moderate rainfall at most places is likely with heavy to very heavy rainfall at isolated places during 08th-10th and heavy rainfall on 11th September.

Gangetic West Bengal: Light to moderate rainfall at most places with heavy rainfall at isolated places very likely during 10th-12th September.

Jharkhand: light to moderate rainfall at most places is very likely with heavy rainfall at isolated places on 9th; heavy to very heavy rainfall during 10th-11th and heavy rainfall on 12th September.

Spatial rainfall distribution: Isolated: <25%, A few: 26-50%, Many: 51-75%, Most: 76-100% Rainfall amount (mm): Heavy rain: 64.5 – 115.5, Very heavy rain: 115.6 – 204.4, Extremely heavy rain: 204.5 or more.

(ii) Wind warning

Squally wind speed of 45-55 kmph gusting to 65 kmph is currently prevailing prevail over Northwest and adjoining Northeast & Central Bay of Bengal and 40-50 kmph gusting to 60 kmph along & off North Andhra Pradesh-Odisha-West Bengal coasts. It is likely to increase becoming 50-60 kmph gusting to 70 kmph over the same region from night of today, the 8th September till morning of 10th September and decrease gradually thereafter.

(iv) Sea Condition: Rough to very rough sea condition over Northwest and adjoining Northeast & Central Bay of Bengal and along & off North Andhra Pradesh-Odisha-West Bengal coasts from today, the 8th September till morning of 10th and rough sea condition on 11th September.

(v) Fishermen Warning

Fishermen are advised not to venture into Northwest and adjoining Northeast & Central Bay of Bengal; along & off North Andhra Pradesh-Odisha-West Bengal coasts till forenoon of 11th September.

(vi) Flash Flood Guidance: (Graphics Attached)

24 hours Outlook for the Flash Flood Risk (FFR) till 0530 IST of 09-09-2024 :

Low to Moderate flash flood risk likely over few watersheds & neighbourhoods of following Met Subdivisions during next 24 hours.

Odisha - Baragarh, Bauda, Ganjam, Jagatsinghapur, Kalahandi, Kandhamal, Kendraparha, Khordha, Koraput, Nayagarh, Puri and Rayagarha districts.

Surface runoff/ Inundation may occur at some fully saturated soils & low-lying areas over Area of Concern as shown in map due to expected rainfall occurrence in next 24 hours.

(vii) Impact Expected (coastal Andhra Pradesh, Odisha, Chhattisgarh, Telangana, Jharkhand and West Bengal due to heavy Rainfall)

- ✓ Localized Flooding of roads, water logging in low lying areas and closure of underpasses mainly in urban areas of the above region.
- ✓ Occasional reduction in visibility due to heavy rainfall.
- ✓ Reduction of visibility over sea area due to sea spray induced by strong wind and heavy rainfall.
- ✓ Disruption of traffic in major cities due to water logging in roads leading to increased travel time.
- ✓ Minor damage to kutcha roads.
- ✓ Possibilities of damage to vulnerable structure.
- ✓ Localized Landslides/Mudslides/landslips/mud slips/land sinks/mud sinks.
- \checkmark Damage to horticulture and standing crops in some areas due to inundation.
- It may lead to riverine flooding in some river catchments (for riverine flooding please visit Web page of CWC)

(viii) Action Suggested (coastal Andhra Pradesh, Odisha, Chhattisgarh, Telangana, Jharkhand and West Bengal due to heavy Rainfall)

- ✓ Judicious regulation of offshore/onshore Operations
- ✓ Judicious regulation of surface transports including railways and roadways.
- ✓ Check for traffic congestion on your route before leaving for your destination.
- \checkmark Follow any traffic advisories that are issued in this regard.
- \checkmark Avoid going to areas that face the water logging problems often.
- ✓ Avoid staying in vulnerable structure.

Agromet advisories for Heavy Rainfall likely over various parts of the country


- Drain out excess water from rice, soybean, red gram, maize, cotton and turmeric in Telangana; from rice, finger millet, maize and groundnut in Odisha to prevent water logging.
- Postpone transplanting of rice in North Coastal Andhra Pradesh.
- ✓ Provide mechanical support to horticultural crops & staking to vegetables.
- ✓ Keep the harvested produce at safer place.

The next bulletin will be issued at 1130hrs IST of today, 8th September, 2024.

(Dr. Ananda Kumar Das) Scientist- F, RSMC, New Delhi

Copy to: CRS, Pune/ACWC Kolkata/ACWC Chennai/CWC Bhubaneswar/CWC Visakhapatnam/MO Port Blair/MC Raipur/MC Ranchi/MC Hyderabad/MC Amaravati

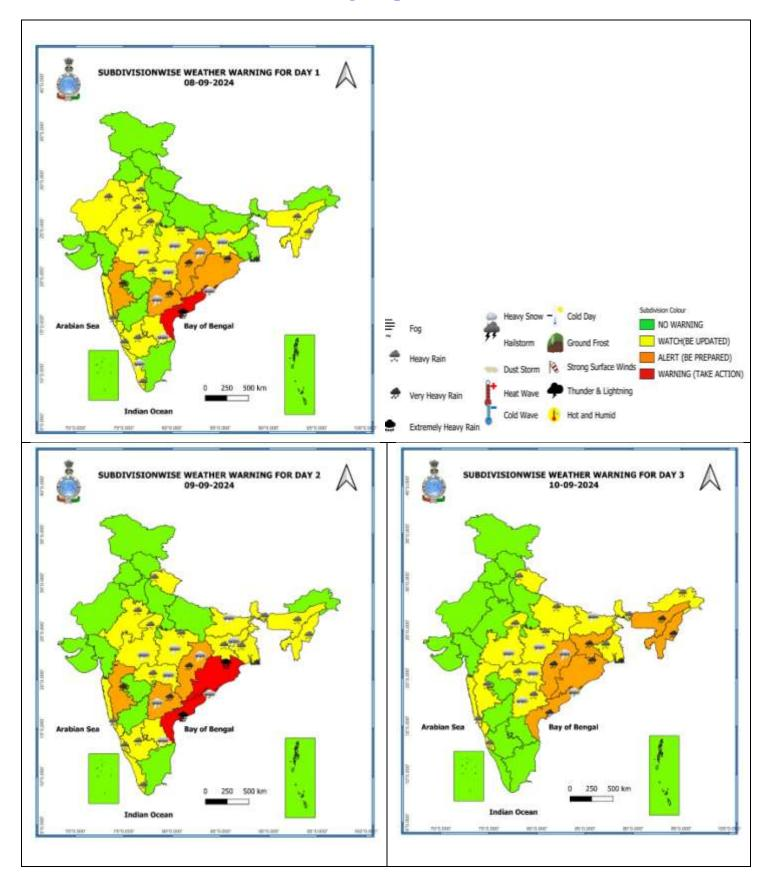
SAT : INSAT-3DR IMG IMG_TIR1_TEMP 10.8 um L1C Mercator

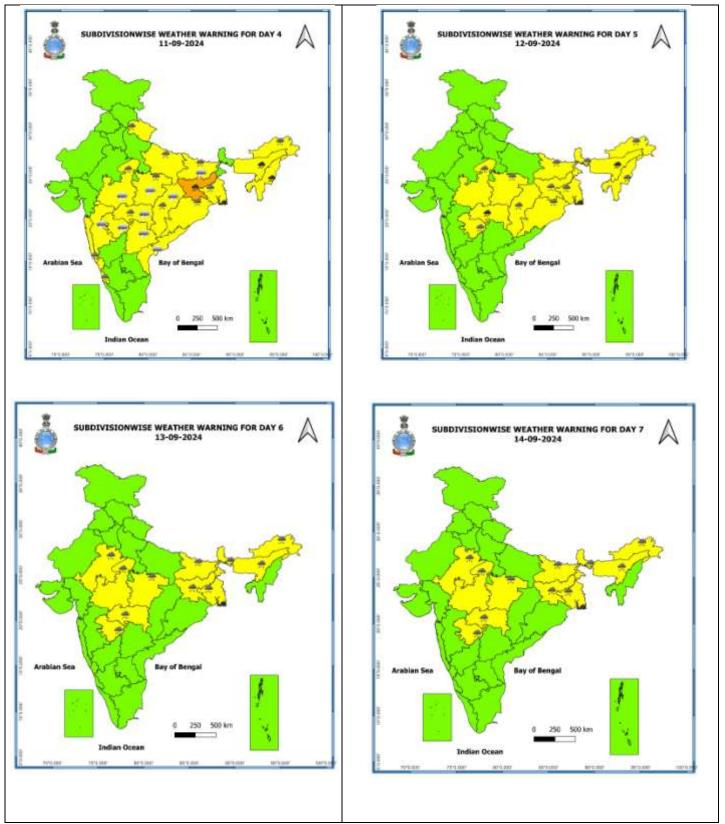


DEPRESSION OVER WESTCENTRAL AND ADJOINING NORTHWEST BAY OF BENGAL BASED ON 0530 HRS IST of 8th SEPTEMBER, 2024



Warning Graphics





- Action may be taken based on ORANGE AND RED COLOUR warnings.
- Vulnerable regions likely urban and hilly areas action may be initiated for heavy rainfall warning.
- As the lead period increases forecast accuracy decreases.

24 hours Outlook for the Flash Flood Risk (FFR) till 0530 IST of 09-09-2024

1

Low to Moderate flash flood risk likely over few watersheds & neighbourhoods of following Met Sub-divisions during next 24 hours.

Odisha - Baragarh, Bauda, Ganjam, Jagatsinghapur, Kalahandi, Kandhamal, Kendraparha, Khordha, Koraput, Nayagarh, Puri and Rayagarha districts.

Surface runoff/ Inundation may occur at some fully saturated soils & low-lying areas over Area of Concern as shown in map due to expected rainfall occurrence in next 24 hours.

