

India Meteorological Department (Ministry of Earth Sciences)

NATIONAL BULLETIN NO. 6 (LAND/02/2024)

TIME OF ISSUE: 0900 HOURS IST

DATED:26.08.2024

FROM: INDIA METEOROLOGICAL DEPARTMENT (FAX NO. 24643965/24699216/24623220)

TO: CONTROL ROOM, NDM, MINISTRY OF HOME AFFAIRS (FAX.NO. 23093750) CONTROL ROOM NDMA (FAX.NO. 26701729) CABINET SECRETARIAT (FAX.NO.23012284, 23018638) PS TO HON'BLE MINISTER FOR S & T AND EARTH SCIENCES (FAX NO.23316745) SECRETARY, MOES (FAX NO. 24629777) H.Q. (INTEGRATED DEFENCE STAFF AND CDS) (FAX NO. 23005137/23005147) **DIRECTOR GENERAL, DOORDARSHAN (23385843)** DIRECTOR GENERAL, AIR (23421105, 23421219) PIB MOES (FAX NO. 23389042) UNI (FAX NO. 23355841) D.G. NATIONAL DISASTER RESPONSE FORCE (NDRF) (FAX NO. 26105912, 2436 3260) DIRECTOR, PUNCTUALITY, INDIAN RAILWAYS (FAX NO. 23388503) CHIEF SECRETARY, ODISHA (FAX NO. 0674-2536660) CHIEF SECRETARY, WEST BENGAL (FAX NO. 033-22144328) CHIEF SECRETARY, JHARKHAND (FAX NO. 0651-2400255) CHIEF SECRETARY, MADHYA PRADESH (FAX NO. 0755-2441076) CHIEF SECRETARY, RAJASHTHAN (FAX NO. 0141-2227114) CHIEF SECRETARY, MAHARASHTRA (FAX NO. 022- 22028594) CHIEF SECRETARY, GUJARAT (FAX NO. 079-23250305) CHIEF SECRETARY, DAMAN & DIU (FAX NO. 0260-2230775) CHIEF SECRETARY, DADRA & NAGAR HAVELI (FAX NO. 0260-2645466) CHIEF SECRETARY, GOA (FAX NO. 0832-2415201)

Sub: (a) Deep Depression over East Rajasthan and adjoining West Madhya Pradesh.

The deep depression over East Rajasthan and adjoining west Madhya Pradesh moved westsouthwestwards with a speed of 8 kmph during past 6 hours and lay centered at 0530 hours IST of today, the 26th August over the same region near latitude 24.2°N and longitude 74.2°E, about 60 km southeast of Udaipur (East Rajasthan), 200 km east of Deesa (Gujarat) and 200 km north-northeast of Ahmedabad (Gujarat).

It is likely to continue to move west-southwestwards across south Rajasthan and Gujarat region and reach Saurashtra & Kutch and adjoining areas of Pakistan and northeast Arabian Sea by morning of 29th August.

(b) Well Marked Low Pressure Area over Gangetic West Bengal

The low pressure area over Bangladesh and adjoining Gangetic West Bengal moved nearly westward and became a Well Marked Low Pressure Area over Gangetic West Bengal at 0530 hours IST of today, the 26th August 2024. It is likely to move west-northwestwards across Gangetic West Bengal, Jharkhand and adjoining north Odisha during next 2 days.

Warnings:

(i) Rainfall Warning:

East & West Madhya Pradesh: Light to moderate rainfall at most places with heavy to very heavy rainfall at a few places very likely on 26th August.

East & West Rajasthan: Light to moderate rainfall at most places with heavy to very heavy rainfall at a few places and extremely heavy rainfall at isolated places is likely on 26th August. Light to moderate rainfall at most places with heavy to very heavy rainfall at isolated places is likely on 27th August.

Gujarat region: Light to moderate rainfall at most places with heavy to very heavy rainfall at a few places and isolated extremely heavy rainfall likely on 26th and 27th August and heavy rainfall at isolated places on 28th August.

Saurashtra & Kutch: Light to moderate rainfall at most places with heavy to very heavy rainfall at a few places and extremely heavy rainfall at isolated places is likely on 26th and 27th August and heavy to very heavy rainfall at isolated places is likely on 28thAugust.

Konkan & Goa: Light to moderate rainfall at most places with heavy to very heavy rainfall at a few places is likely on 26th and heavy rainfall on 27th & 28th August.

Madhya Maharashtra: Light to moderate rainfall at most places with heavy to very heavy rainfall at a few places is likely on 26th and heavy rainfall at isolated places is likely on 27th & 28th August.

Odisha: Light to moderate rainfall at most places with heavy to very heavy rainfall at isolated places is likely on 26th August and heavy rainfall at isolated places is likely on 27th & 28th August.

Gangetic West Bengal: Light to moderate rainfall at most places with heavy to very heavy rainfall at isolated places is likely on 26th August and heavy rainfall at isolated places is likely on 27th August.

Jharkhand: Light to moderate rainfall at many places with heavy to very heavy rainfall at isolated places is likely on 26th & 27th August and heavy rainfall at isolated places is likely on 28th August.

(ii) Wind warning:

- Strong surface wind speed reaching 30-40 kmph gusting to 50 kmph is very likely to prevail over Madhya Pradesh on 26th August.
- Strong surface wind speed reaching 40-50 kmph gusting to 60 kmph is very likely to prevail over South Rajasthan on 26th and 27th August.
- Strong surface wind speed reaching 40-50 kmph gusting to 60 kmph is very likely over Gujarat state, along and off Gujarat & adjoining Pakistan and north Maharashtra coasts and northeast Arabian Sea during 26th - 28thAugust.
- Squally wind speed reaching 55-65 kmph gusting to 75 kmph is likely to prevail along & off Gujarat & adjoining Pakistan coasts and northeast and adjoining eastcentral Arabian Sea

on 29th August. Squally wind speed reaching 40-50 kmph gusting to 60 kmph would prevail over interior districts of Gujarat state on 29thAugust.

 Squally wind speed reaching 40-50 kmph gusting to 60 kmph is likely to prevail along and off north Maharashtra coasts on 28th& 29thAugust.

(iii) Sea condition:

- Squally weather with Rough to very Rough sea conditions is very likely to prevail along & off Gujarat & adjoining Pakistan and north Maharashtra Coasts and Northeast & adjoining Eastcentral Arabian Sea till 30thAugust.
- Squally weather with Rough Sea condition is very likely to prevail over North Bay of Bengal and along & off North Odisha, West Bengal, Bangladesh coasts on 26th August.

(iv) Fisherman warning:

- Fishermen are advised not venture into Northeast & adjoining Eastcentral Arabian Sea and along & off Gujarat & adjoining Pakistan and north Maharashtra Coasts till 30th August.
- Fishermen are advised not to venture into North Bay of Bengal and along & off North Odisha, West Bengal, Bangladesh coasts on 26th August.

(v) Advisory for offshore/onshore Exploration and Production (E & P) Operators:

The small ships and offshore -onshore E & P operators, shipping and port authorities along & off Gujarat & north Maharashtra Coasts and Northeast & adjoining Eastcentral Arabian Sea are advised to keep watch on developing weather and take necessary actions.

(vi) Impact Expected

- Localized Flooding of roads, water logging in low lying areas and closure of underpasses mainly in urban areas of the above region.
- > Occasional reduction in visibility due to heavy rainfall.
- Reduction of visibility over sea area due to sea spray induced by strong wind and heavy rainfall.
- Disruption of traffic in major cities due to water logging in roads leading to increased travel time.
- Minor damage to kutcha roads.
- > Possibilities of damage to vulnerable structure.
- > Localized Landslides/Mudslides/landslips/mud slips/land sinks/mud sinks.
- > Damage to horticulture and standing crops in some areas due to inundation.
- It may lead to riverine flooding in some river catchments (for riverine flooding please visit Web page of CWC)

(v) Action Suggested

- Fishermen are advised not to venture into Northeast & adjoining Eastcentral Arabian Sea and along & off Gujarat & adjoining Pakistan and north Maharashtra Coasts till 30th August.
- Fishermen are advised not to venture into North Bay of Bengal and along & off North Odisha, West Bengal, Bangladesh coasts on 26th August.
- Judicious regulation of offshore/onshore Operations

- Judicious regulation of surface transports including railways and roadways.
- Check for traffic congestion on your route before leaving for your destination.
- Follow any traffic advisories that are issued in this regard.
- Avoid going to areas that face the water logging problems often.
- Avoid staying in vulnerable structure.

(vi) Agromet advisories for Heavy Rainfall likely over various Madhya Pradesh, South Rajasthan, Gujarat State and North Maharashtra


- Make provision for draining out excess water from crop fields to avoid water stagnation in Madhya Pradesh, South Rajasthan, Gujarat State and North Maharashtra.
- > Provide mechanical support to horticultural crops and staking to vegetables.

Realised rainfall (in cm) during 0830 hrs IST of yesterday - 0530 hrs IST of today is placed at Annexure-1.

Next bulletin will be issued at 1130 hours IST of today, the 26th August, 2024.

(Dr. Ananda Kumar Das) Scientist F, Cyclone Warning, New Delhi

Copy to: ACWC Kolkata/ACWC Mumbai/RMC Mumbai/CWC Ahmedabad/MC Jaipur/RMC, Nagpur/MC, Bhopal//CWC Bhubaneswar/MC, Goa/MC, Ranchi



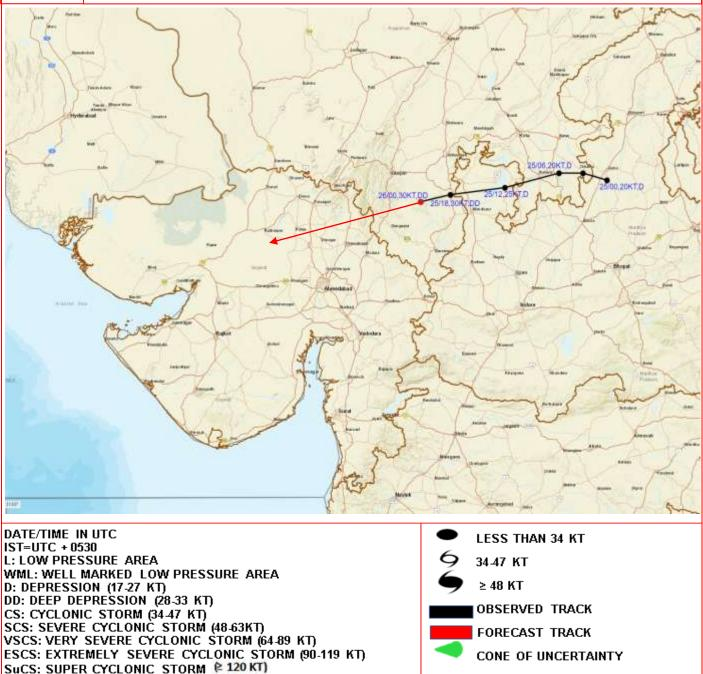
SAT : INSAT-3DR IMG IMG_TIR1 10.8 um

26-08-2024/(0145 to 0212) GMT

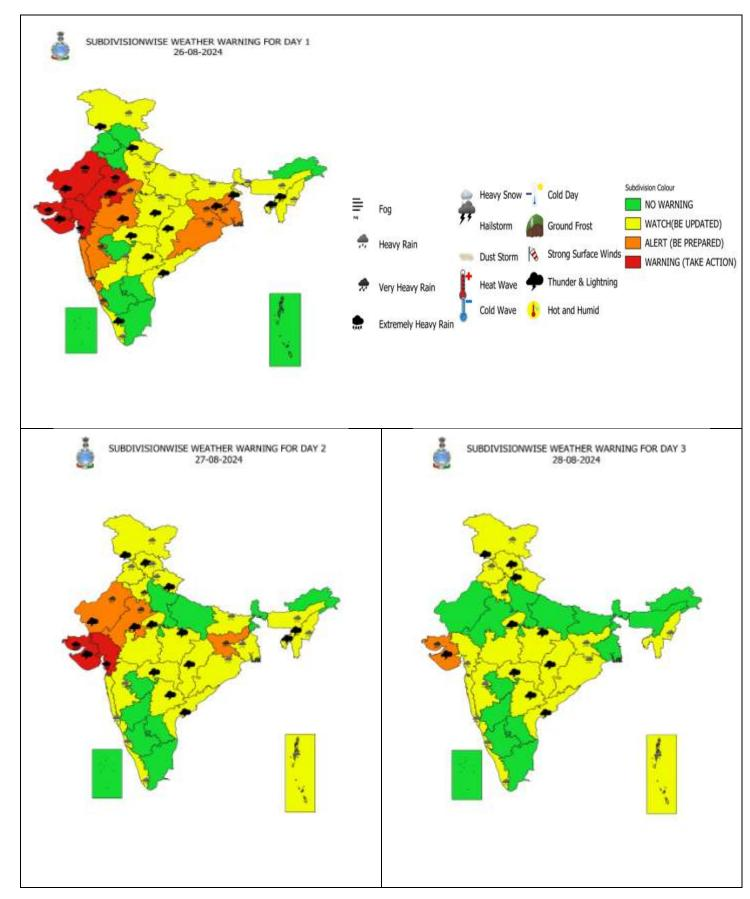


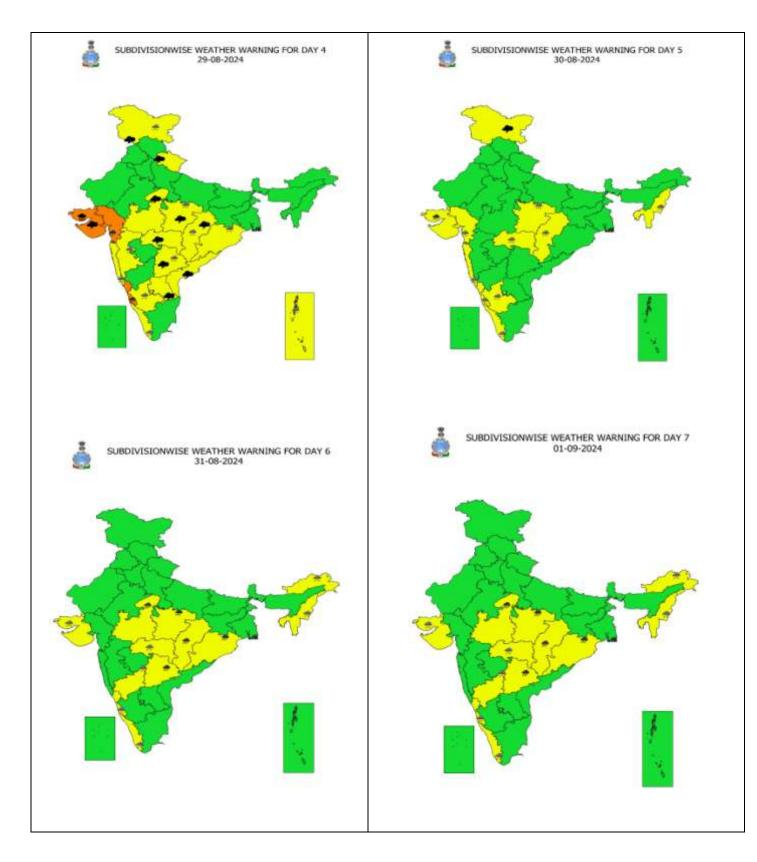


OBSERVED AND FORECAST TRACK OF DEEP DEPRESSION OVER EAST RAJASTHAN AND ADJOINING WEST MADHYA PRADESH BASED ON 0000 UTC (0530 IST) OF 26TH AUGUST, 2024.



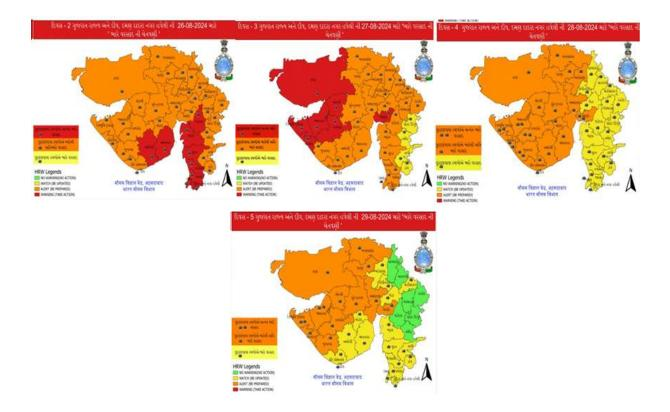
Weather Warning Graphics

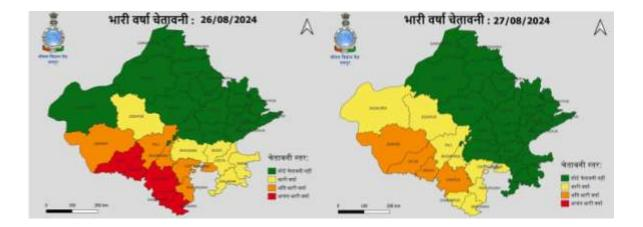




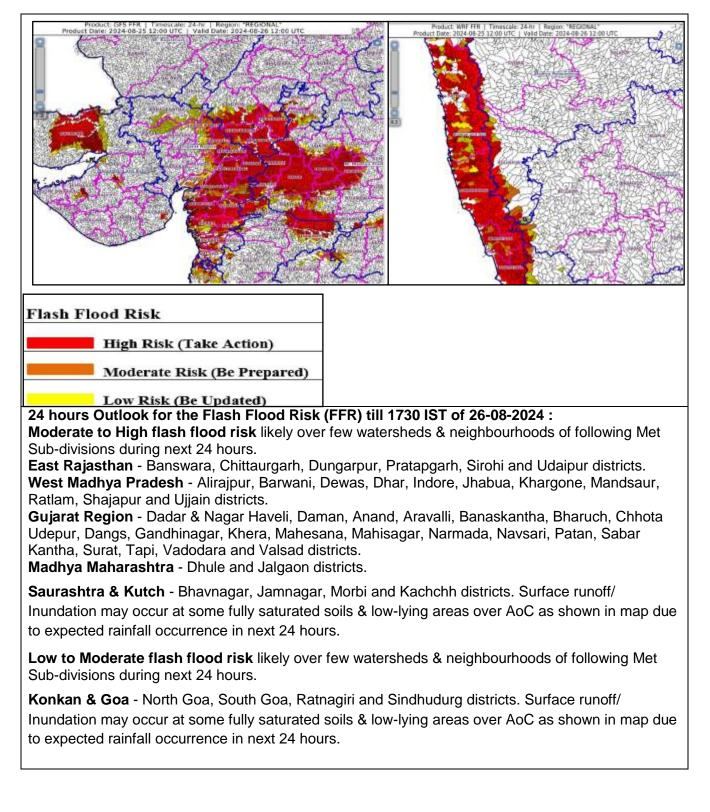
- Action may be taken based on ORANGE AND RED COLOUR warnings.
- Vulnerable regions likely urban and hilly areas action may be initiated for heavy rainfall warning.
- As the lead period increases forecast accuracy decreases.

District-wise Warning Graphics



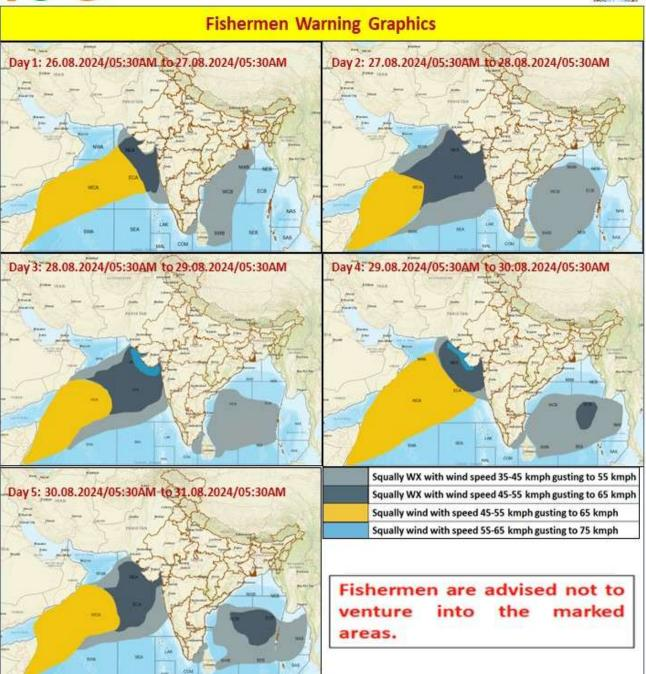


Flash Flood Guidance









Significant amount of Cumulative realised rainfall (in mm) during 0830 hours IST of 25th - 0530 hours IST of 26th Augustover Gujarat state

District	Taluka	Rainfall amount (mm)
NAVSARI	Khergam	329
DANGS	Dang-Ahwa	254
VALSAD	Kaprada	218
DANGS	Vaghai	234
VALSAD	Dharampur	195
NARMADA	Dediapada	206
VALSAD	Valsad	167
NARMADA	Sagbara	161
DANGS	Subir	198
NAVSARI	Vansada	175
SURENDRANAGAR	Muli	206
RAJKOT	Rajkot	198
SURENDRANAGAR	Chotila	194
MAHISAGAR	Santrampur	186
TAPI	Kukarmunda	168
MORBI	Wankaner	181
PANCHMAHALS	Shehera	166
VALSAD	Pardi	130
NARMADA	Nandod	172
MORBI	Halvad	172
VALSAD		143
	Vapi	143
	Fatepura	
VADODARA	Karjan Da dalha ri	157
RAJKOT	Paddhari	149
CHHOTAUDEPUR	Kavant	147
DAHOD	Dahod	137
ARVALLI	Modasa	142
MAHISAGAR	Kadana	133
MAHISAGAR	Lunawada	111
SURENDRANAGAR	Thangadh	128
KHEDA	Mahudha	125
KHEDA	Nadiad	124
NAVSARI	Chikhli	105
NAVSARI	Gandevi	90
SURAT	Umarpada	91
TAPI	Nizar	105
SURENDRANAGAR	Wadhwan	112
VADODARA	Sinor	112
CHHOTAUDEPUR	Chhotaudepur	105
SURENDRANAGAR	Dhrangadhra	105
SURENDRANAGAR	Sayla	105
PANCHMAHALS	Morwa (Hadaf)	66
MAHISAGAR	Khanpur	102
RAJKOT	Lodhika	102
ANAND	Sojitra	99

DAHOD	Limkheda	92
ARVALLI	Bayad	99
NARMADA	Garudeshwar	95
KHEDA	Kathlal	95
VADODARA	Vadodara	95
MAHISAGAR	Virpur	90
NARMADA	Tilakwada	88
DAHOD	Jhalod	84
MAHESANA	Kadi	93
GANDHINAGAR	Dehgam	93
TAPI	Songadh	83
TAPI	Uchchhal	77
ANAND	Borsad	91
BHARUCH	Netrang	90
TAPI	Dolvan	77
SABARKANTHA	Himatnagar	86
VALSAD	Umbergaon	77
KHEDA	Kapadvanj	86
AHMEDABAD	Ahmedabad City	86
MORBI	Tankara	86
ARVALLI	Meghraj	85
ARVALLI	Malpur	83
DAHOD	Dhanpur	81
RAJKOT	Jasdan	61
MAHESANA	Vijapur	83
SURAT	Mangrol	74
MAHISAGAR	Balasinor	76
RAJKOT	Kotda Sangani	70
PANCHMAHALS	Godhra	75
SURENDRANAGAR	Chuda	77
ANAND	Anand	75
RAJKOT	Gondal	70
KHEDA	Galteshwar	73
BOTAD	Gadhada	32
KHEDA	Kheda	72