

# India Meteorological Department (Ministry of Earth Sciences)

#### NATIONAL BULLETIN NO. 19 (LAND/02/2024)

TIME OF ISSUE: 2100 HOURS IST DATED:28.08.2024

FROM: INDIA METEOROLOGICAL DEPARTMENT (FAX NO. 24643965/24699216/24623220)

TO: CONTROL ROOM, NDM, MINISTRY OF HOME AFFAIRS (FAX.NO. 23093750)

**CONTROL ROOM NDMA (FAX.NO. 26701729)** 

**CABINET SECRETARIAT (FAX.NO.23012284, 23018638)** 

PS TO HON'BLE MINISTER FOR S & T AND EARTH SCIENCES (FAX NO.23316745)

SECRETARY, MOES (FAX NO. 24629777)

H.Q. (INTEGRATED DEFENCE STAFF AND CDS) (FAX NO. 23005137/23005147)

**DIRECTOR GENERAL, DOORDARSHAN (23385843)** 

**DIRECTOR GENERAL, AIR (23421105, 23421219)** 

**PIB MOES (FAX NO. 23389042)** 

**UNI (FAX NO. 23355841)** 

D.G. NATIONAL DISASTER RESPONSE FORCE (NDRF) (FAX NO. 26105912, 2436 3260)

**DIRECTOR, PUNCTUALITY, INDIAN RAILWAYS (FAX NO. 23388503)** 

CHIEF SECRETARY, ODISHA (FAX NO. 0674-2536660)

CHIEF SECRETARY, WEST BENGAL (FAX NO. 033-22144328)

CHIEF SECRETARY, JHARKHAND (FAX NO. 0651-2400255)

CHIEF SECRETARY, BIHAR (FAX NO. 0612-2217085)

CHIEF SECRETARY, MADHYA PRADESH (FAX NO. 0755-2441076)

CHIEF SECRETARY, RAJASHTHAN (FAX NO. 0141-2227114)

CHIEF SECRETARY, MAHARASHTRA (FAX NO. 022- 22028594)

CHIEF SECRETARY, GUJARAT (FAX NO. 079-23250305)

CHIEF SECRETARY, DAMAN & DIU (FAX NO. 0260-2230775)

CHIEF SECRETARY, DADRA & NAGAR HAVELI (FAX NO. 0260-2645466)

CHIEF SECRETARY, GOA (FAX NO. 0832-2415201)

#### Sub: Deep Depression over Saurashtra & Kachchh

The deep depression over Saurashtra & Kachchh remained practically stationary during past 6 hours and lay centered at 1730 hours IST of today, the 28th August over the same region near latitude 23.7°N and longitude 69.7 °E, 50 km north-northwest of Bhuj (Gujarat), 100 km east-northeast of Naliya (Gujarat) and 290 km east-southeast of Karachi (Pakistan).

It is likely to move slowly west-southwestwards across Saurashtra & Kachchh region and reach Saurashtra & Kachchh and adjoining areas of Pakistan coasts by morning of 29<sup>th</sup> August. It is likely to continue to move west-southwestwards and emerge into northeast Arabian Sea off Kachchh and adjoining Saurashtra & Pakistan coasts by morning of 30<sup>th</sup> August. While moving west-southwestwards over northeast Arabian Sea away from the Indian coast, there is a possibility of its temporary and marginal intensification over northeast Arabian Sea on 30<sup>th</sup> August.

#### Warnings:

#### (i) Rainfall Warning:

#### **Gujarat State:**

(a) Saurashtra & Kachchh: Light to moderate rainfall at most places with heavy to very heavy rainfall at a few places and extremely heavy rainfall at isolated places is likely on 28<sup>th</sup> August;

heavy to extremely heavy rainfall at isolated places on 29<sup>th</sup> August and heavy rainfall at isolated places on 30<sup>th</sup> August.

**(b) Gujarat region:** Light to moderate rainfall at many places with heavy rainfall at isolated places is very likely on 28<sup>th</sup> August.

**South Rajasthan:** Light to moderate rainfall at many places with heavy rainfall at isolated places is very likely on 28<sup>th</sup> August.

**Madhya Maharashtra:** Light to moderate rainfall at most places with heavy rainfall at isolated places is likely on 28<sup>th</sup> August.

**Konkan& Goa:** Light to moderate rainfall at most places with heavy rainfall at isolated places is likely on 28<sup>th</sup> August.

#### (ii) Wind warning:

- Squally wind speed reaching 45-55 kmph gusting to 65 kmph is likely over the districts of South Gujarat Region and Saurashtra & Kutch during 28<sup>th</sup>-29<sup>th</sup> August.
- Squally wind speed reaching 55-65 kmph gusting to 75 kmph is very likely to prevail along & off Gujarat coasts & adjoining Pakistan coasts and northeast & adjoining eastcentral Arabian Sea during 28<sup>th</sup>-30<sup>th</sup> August.
- Strong surface wind speed reaching 40-50 kmph gusting to 60kmph is very likely to prevail over South Rajasthan on 27<sup>th</sup> August.
- Strong wind speed reaching 40-50 kmph gusting to 60 kmph is likely to prevail along and off north Maharashtra coasts on 28<sup>th</sup>- 29<sup>th</sup>August.

#### (iii) Sea condition:

 Squally weather with Rough to very Rough sea conditions is very likely to prevail along & off Gujarat & adjoining Pakistan and north Maharashtra Coasts and Northeast & adjoining Eastcentral Arabian Sea till 30<sup>th</sup>August.

#### (iv) Fisherman warning:

• Fishermen are advised not venture into Northeast & adjoining Eastcentral Arabian Sea and along & off Gujarat &adjoining Pakistan and north Maharashtra Coasts till 30<sup>th</sup> August.

#### (v) Advisory for offshore/onshore Exploration and Production (E & P) Operators:

The small ships and offshore -onshore E & P operators, shipping and port authorities along & off Gujarat & north Maharashtra Coasts and Northeast & adjoining Eastcentral Arabian Sea are advised to keep watch on developing weather and take necessary actions till 30<sup>th</sup> August.

#### (vi) Impact Expected

- ➤ Localized Flooding of roads, water logging in low lying areas and closure of underpasses mainly in urban areas of the above region.
- Occasional reduction in visibility due to heavy rainfall.
- ➤ Reduction of visibility over sea area due to sea spray induced by strong wind and heavy rainfall.
- ➤ Disruption of traffic in major cities due to water logging in roads leading to increased travel time.
- Minor damage to kutcha roads.
- Possibilities of damage to vulnerable structure.
- Localized Landslides/Mudslides/landslips/mud slips/land sinks/mud sinks.
- > Damage to horticulture and standing crops in some areas due to inundation.

➤ It may lead to riverine flooding in some river catchments (for riverine flooding please visit Web page of CWC)

#### (vii) Action Suggested

- Fishermen are advised not to venture into Northeast & adjoining Eastcentral Arabian Sea and along & off Gujarat & Eastcentral Arabian and north Maharashtra Coasts till 30th August.
- Judicious regulation of offshore/onshore Operations
- Judicious regulation of surface transports including railways and roadways.
- Check for traffic congestion on your route before leaving for your destination.
- Follow any traffic advisories that are issued in this regard.
- Avoid going to areas that face the water logging problems often.
- Avoid staying in vulnerable structure.

**(viii) Agrometadvisories for Heavy** Rainfall likely over Madhya Pradesh, South Rajasthan, Gujarat State and North Maharashtra

- Make provision for draining out excess water from crop fields to avoid water stagnation in Madhya Pradesh, South Rajasthan, Gujarat State and North Maharashtra.
- > Provide mechanical support to horticultural crops and staking to vegetables.

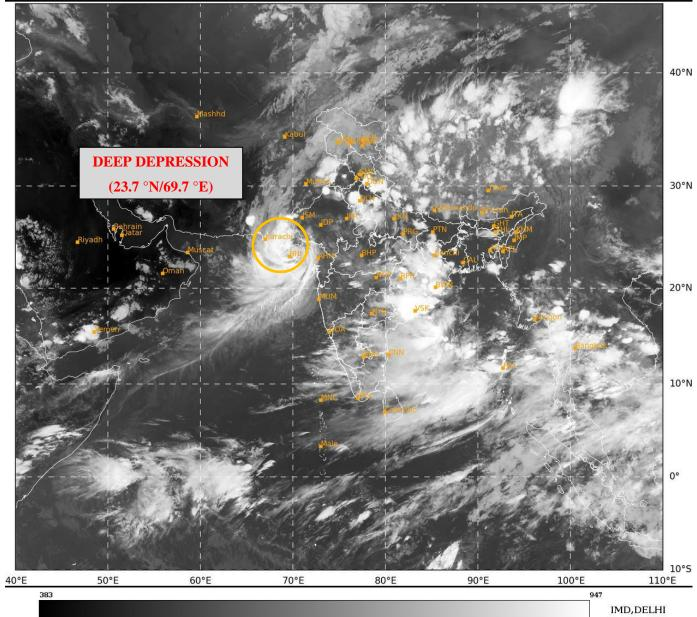
Significant Rainfall (in cm) recorded from 0830 hours IST till 1730 hours IST of today, the 28<sup>th</sup> August is given in Annexure -I

Next bulletin will be issued at 0230 hours IST of tomorrow, the 29th August, 2024.

(Dr. Ananda Kumar Das) Scientist F, Cyclone Warning, New Delhi

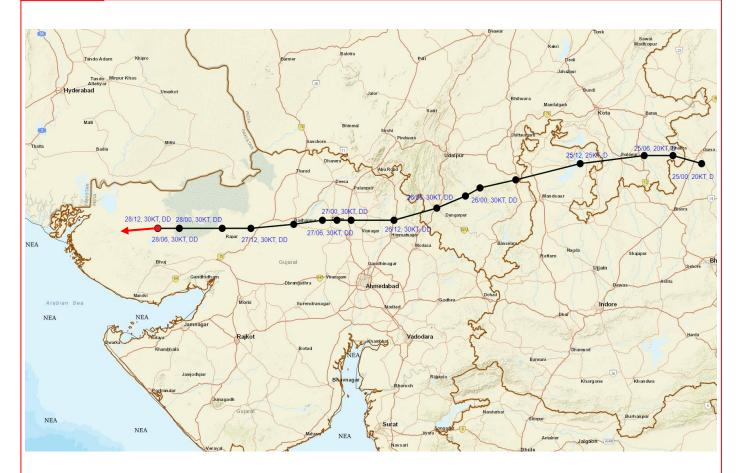
Copy to: ACWC Kolkata/ACWC Mumbai/RMC Mumbai/CWC Ahmedabad/MC Jaipur/RMC, Nagpur/MC, Bhopal//CWC Bhubaneswar/MC, Goa/MC, Ranchi







## **OBSERVED AND FORECAST TRACK OF DEEP DEPRESSION OVER SAURASHTRA &** KACHCHH BASED ON 1200 UTC (1730 IST) OF 28<sup>TH</sup> AUGUST, 2024.



DATE/TIME IN UTC IST=UTC + 0530

L: LOW PRESSURE AREA

WML: WELL MARKED LOW PRESSURE AREA

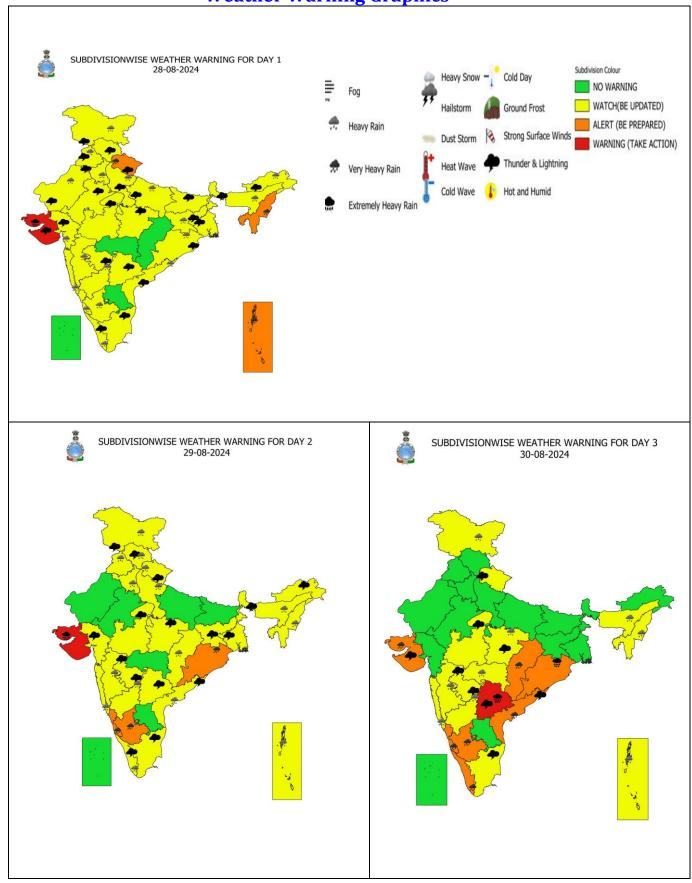
D: DEPRESSION (17-27 KT) DD: DEEP DEPRESSION (28-33 KT) CS: CYCLONIC STORM (34-47 KT)
SCS: SEVERE CYCLONIC STORM (48-63KT)
VSCS: VERY SEVERE CYCLONIC STORM (64-89 KT)

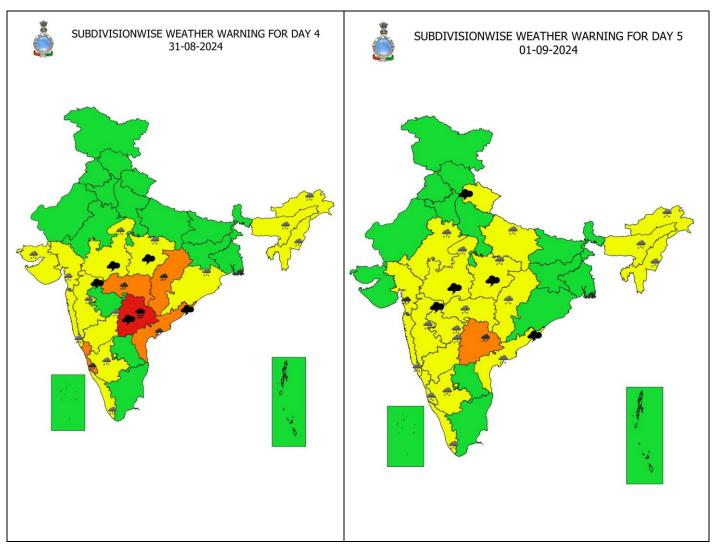
ESCS: EXTREMELY SEVERE CYCLONIC STORM (90-119 KT)

SuCS: SUPER CYCLONIC STORN @ 120 KT)



## **Weather Warning Graphics**

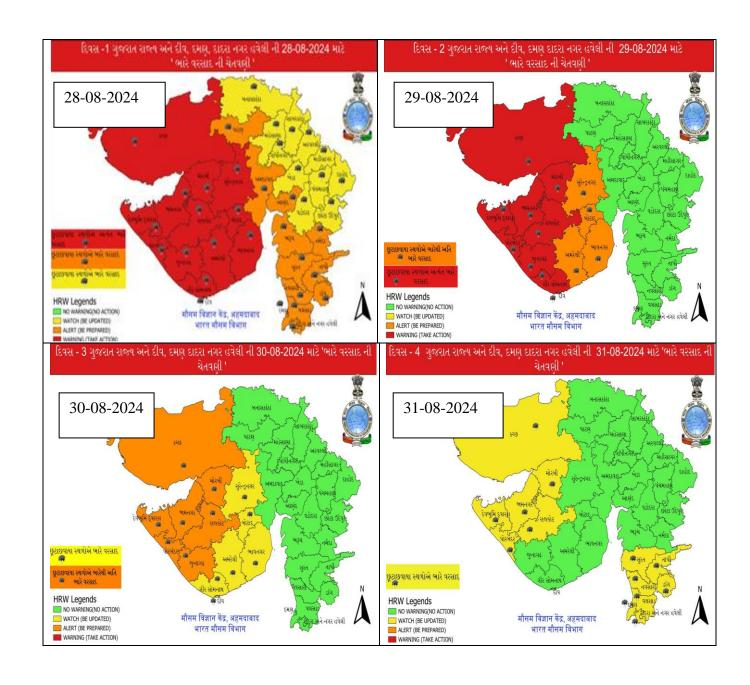




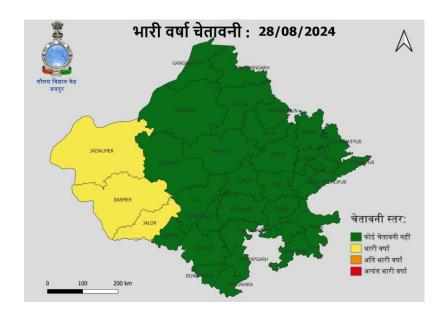
- Action may be taken based on **ORANGE** AND **RED** COLOUR warnings.
- Vulnerable regions likely urban and hilly areas action may be initiated for heavy rainfall warning.
- As the lead period increases forecast accuracy decreases.

## **District wise Warning Graphics**

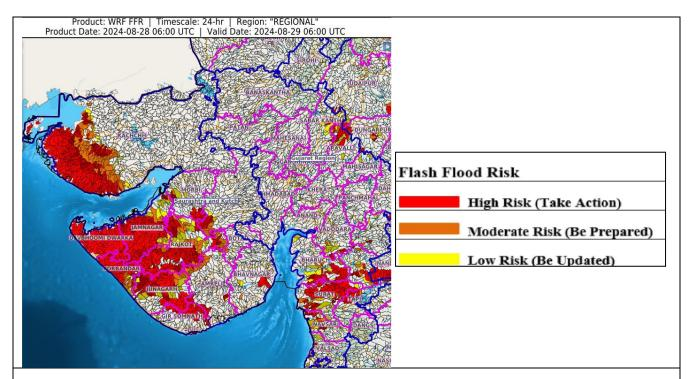
## **Gujarat**



# Rajasthan



### **Flash Flood Guidance**



#### 24 hours Outlook for the Flash Flood Risk (FFR) till 1130 IST of 29-08-2024:

Moderate flash flood risk likely over few watersheds & neighbourhoods of following Met Sub-divisions during next 24 hours.

**Gujarat Region -** Daman, Aravalli, Bharuch, Chhota Udepur, Mahisagar, Narmada, Navsari, Sabar Kantha, Surat, Tapi, Vadodara and Valsad districts.

**Saurashtra & Kutch -** Amreli, Bhavnagar, Botad, Devbhoomi Dwarka, Diu, Gir Somnath, Jamnagar, Junagarh, Porbandar, Rajkot, Surendranagar, Morbi and Kachchh districts.

Surface runoff/ Inundation may occur at some fully saturated soils & low-lying areas over Area of Concern (AoC) as shown in map due to expected rainfall occurrence in next 24 hours.



# Fishermen Warning Graphics Day 2: 29.08.2024/05:30PM to 30.08.2024/05:30PM Day 1: 28.08.2024/05:30 PM to 29.08.2024/05:30PM Day 3: 30.08.2024/05:30PM to 31.08.2024/05:30PM Day 4: 31.08.2024/05:30PM to 01.09.2024/05:30PM Day 5: 01.09.2024/05:30PM to 02.09.2024/05:30PM Squally WX with wind speed 35-45 kmph gusting to 55 kmph Squally WX with wind speed 45-55 kmph gusting to 65 kmph Squally wind with speed 45-55 kmph gusting to 65 kmph Squally wind with speed 55-65 kmph gusting to 75 kmph Fishermen are advised not to venture into the marked areas.

Significant Rainfall recorded from 0830 hours IST till 1730 hours IST of today 28.08.2024 (in cm):

**Gujarat State:** Rajkot 8, Dwarka 16, Jamnagar 12, Porbandar 6, Surat 4, Kutch 5, Junagadh 3, Valsad 2, Morbi 3, Vadodara 4, Bharuch 3, Panchmahal 2, Chhotaudepur 3, Navsari 3