

India Meteorological Department (Ministry of Earth Sciences)

NATIONAL BULLETIN NO. 41 (LAND/02/2024)

TIME OF ISSUE: 0530 HOURS IST DATED: 01.09.2024

FROM:INDIA METEOROLOGICAL DEPARTMENT

(FAX NO. 24643965/24699216/24623220)

TO: CONTROL ROOM, NDM, MINISTRY OF HOME AFFAIRS (FAX.NO. 23093750)

CONTROL ROOM NDMA (FAX.NO. 26701729)

CABINET SECRETARIAT (FAX.NO.23012284, 23018638)

PS TO HON'BLE MINISTER FOR S & T AND EARTH SCIENCES (FAX NO.23316745)

SECRETARY, MOES (FAX NO. 24629777)

H.Q. (INTEGRATED DEFENCE STAFF AND CDS) (FAX NO. 23005137/23005147)

DIRECTOR GENERAL, DOORDARSHAN (23385843)

DIRECTOR GENERAL, AIR (23421105, 23421219)

PIB MOES (FAX NO. 23389042)

UNI (FAX NO. 23355841)

D.G. NATIONAL DISASTER RESPONSE FORCE (NDRF) (FAX NO. 26105912, 2436 3260)

DIRECTOR, PUNCTUALITY, INDIAN RAILWAYS (FAX NO. 23388503)

CHIEF SECRETARY, ODISHA (FAX NO. 0674-2536660)

CHIEF SECRETARY, WEST BENGAL (FAX NO. 033-22144328)

CHIEF SECRETARY, ANDHRA PRADESH (FAX NO. 0863-2441029)

CHIEF SECRETARY, TELANGANA (FAX NO. 040-23453700)

CHIEF SECRETARY, MAHARASHTRA (FAX NO. 022- 22028594)

CHIEF SECRETARY, GUJARAT (FAX NO. 079-23250305)

CHIEF SECRETARY, DAMAN & DIU (FAX NO. 0260-2230775)

CHIEF SECRETARY, DADRA & NAGAR HAVELI (FAX NO. 0260-2645466)

CHIEF SECRETARY, GOA (FAX NO. 0832-2415201)

Sub: (a) Cyclonic Storm "ASNA" (pronounced as As-Na) over northwest and adjoining northeast Arabian Sea and (b) Depression crossed north Andhra Pradesh and south Odisha coast, near to Kalingapatnam between 0030 hrs and 0230 hrs IST of 01st September 2024

(a) Cyclonic Storm "ASNA" (pronounced as As-Na) over northwest and adjoining northeast Arabian Sea

The **Cyclonic Storm "ASNA" (pronounced as As-Na)** over northwest and adjoining northeast Arabian Sea moved west-southwestwards with a speed of 12 kmph during past 6 hours and lay centered at 0230 hours IST of today, the 01st September, 2024 over the same region near latitude 23.4°N and longitude 63.0°E, 600 km west of Naliya (Gujarat), 450 km west-southwest of Karachi (Pakistan), 210 km south-southwest of Pasni (Pakistan) and 480 km east of Muscat (Oman).

It is likely to continue to move west-southwestwards over the northwest Arabian Sea and maintain its intensity till the forenoon of 1st September. Thereafter, it is likely to move southwestwards for subsequent 24 hours and weaken gradually into a depression over the northwest Arabian Sea by the morning of 2nd September 2024.

Forecast track and intensity are given in the following table:

Date/Time(IST)		Maximum sustained surface	Category of cyclonic
	(Lat. ⁰ N/ long. ⁰ E)	wind speed (Kmph)	disturbance
31.08.24/0230	23.4/63.0	70-80 gusting to 90	Cyclonic Storm
01.09.24/0530	23.4/62.6	65-75 gusting to 85	Cyclonic Storm
01.09.24/1130	23.2/62.0	60-70 gusting to 80	Cyclonic Storm
01.09.24/1730	23.0/61.5	50-60 gusting to 70	Deep Depression
01.09.24/2330	22.6/61.0	40-50 gusting to 60	Depression
02.09.24/1130	21.7/60.1	20-30 gusting to 40	Well Marked Low

Warnings:

(i) Wind warning:

- Squally wind speed reaching 45-55 kmph gusting to 65 kmph is likely to prevail along & off Pakistan during next 24 hours.
- Squally wind speed reaching 40-50 kmph gusting to 60 kmph is likely to prevail over central parts of north Arabian Sea during next 12 hours. It will further decrease thereafter.
- Gale wind speed reaching 70-80 kmph gusting to 90 kmph prevailing over northwest Arabian Sea. It would gradually decrease becoming squally wind speed reaching 50-60 kmph gusting to 70 kmph by evening of 1st September and improve thereafter.
- Squally wind speed reaching 45-55 kmph gusting to 65 kmph is likely to prevail over central Arabian Sea till 2nd September morning and improve gradually thereafter.
- Strong wind speed reaching 30-40 kmph gusting to 50 kmph is likely along and off Gujarat,
 Maharashtra and Karnataka coast during next 24 hours.

(ii) Sea condition:

- Squally weather with Rough to very Rough sea conditions is likely along & off Pakistan coast till during next 12 hours.
- Very rough to high sea condition is likely to prevail over central parts of north Arabian Sea during next 12 hours and becoming very rough to rough sea condition from evening of 1st September till morning of 2nd September and improve thereafter.
- o Rough sea condition is likely over adjoining westcentral Arabian Sea till 2nd September.

(iii) Fishermen warning:

Fishermen are advised not venture into

- North Arabian Sea and along & off Pakistan coasts till 1st September.
- Adjoining westcentral Arabian Sea till 2nd September.

(b) Depression crossed north Andhra Pradesh and south Odisha coast, near to Kalingapatnam between 0030 hrs and 0230 hrs IST of 01st September 2024.

The depression over north Andhra and south Odisha coasts moved northwestwards with a speed of 10 Kmph during the past 6 hours, crossed north Andhra Pradesh & south Odisha coasts near Kalingapatnam between 0030 and 0230 hrs IST of 01st September and lay centered at 0230 hours IST of today, the 01st September, 2024 over north Coastal Andhra Pradesh near latitude 18.4°N and longitude 83.5°E, about 70 km west of Kalingapatnam (Andhra Pradesh), 80 km northnortheast of Visakhapatnam (Andhra Pradesh) and 170 km southwest of Gopalpur (Odisha).

It is likely to continue to move northwestwards across north Andhra Pradesh & adjoining south Odisha, Chhattisgarh and Telangana during the next 24 hours.

Warnings:

(i) Rainfall Warning:

Odisha and Chhattisgarh: Light to moderate rainfall at most places with heavy to very heavy rainfall at isolated places over south Odisha and south Chhattisgarh during next 24 hours.

Coastal Andhra Pradesh: Light to moderate rainfall at most places with isolated heavy to very heavy rainfall likely during next 24 hours.

Telangana: Light to moderate rainfall at most places with isolated heavy to very heavy rainfall during next 24 hours.

Vidarbha: Light to moderate rainfall at most places with extremely heavy rainfall at isolated places during next 24 hours.

(ii) Wind warning:

- Squally weather with wind speed reaching 45-55 kmph gusting to 65 kmph likely over Westcentral and adjoining Northwest Bay of Bengal during next 12 hours.
- Squally wind speed reaching 45-55 kmph gusting to 65 kmph is likely to prevail along & off North Andhra Pradesh & south Odisha coasts during next 12 hours.

(iii) Sea condition:

- Rough sea condition is very likely to prevail over Westcentral and adjoining Northwest Bay of Bengal during next 12 hours.
- Rough sea condition is very likely to prevail along & off North Andhra Pradesh & south Odisha coasts during next 12 hours.

(iv) Fishermen warning:

Fishermen are advised not venture into

 Westcentral & adjoining northwest Bay of Bengal and along & off south Odisha and north Andhra Pradesh Coasts on today, the 1st September.

Impact Expected (Andhra Pradesh, south Odisha, Telangana and south Chhattisgarh)

- Localized Flooding of roads, water logging in low lying areas and closure of underpasses mainly in urban areas of the above region.
- · Breaking of tree branches.
- Occasional reduction in visibility due to heavy rainfall.
- Reduction of visibility over sea area due to sea spray induced by strong wind and heavy rainfall.
- Disruption of traffic in major cities due to water logging in roads leading to increased travel time.
- Minor damage to kutcha roads.
- Possibilities of damage to vulnerable structure.
- Localized Landslides/Mudslides/landslips/mud slips/land sinks/mud sinks.
- Damage to horticulture and standing crops in some areas due to inundation.
- It may lead to riverine flooding in some river catchments (for riverine flooding please visit Web page of CWC)

Action Suggested

Fishermen are advised not venture into

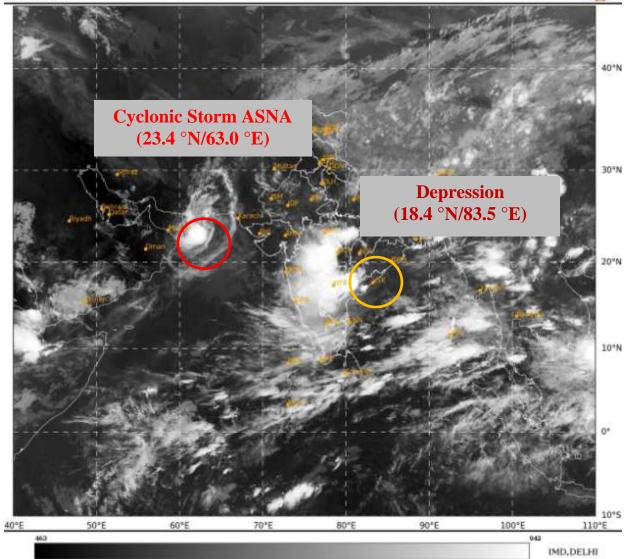
- Northeast & adjoining eastcentral Arabian Sea off Gujarat coast and along & off Pakistan coasts during next 24 hours.
- Northwest & adjoining westcentral Arabian Sea and along & off Pakistan and southeast Iran coasts from till 2nd September.
- Westcentral & adjoining northwest Bay of Bengal and along & off south Odisha and north Andhra Pradesh Coasts during next 24 hours.
- Judicious regulation of offshore/onshore Operations
- Judicious regulation of surface transports including railways and roadways.
- Check for traffic congestion on your route before leaving for your destination.
- Follow any traffic advisories that are issued in this regard.
- Avoid going to areas that face the water logging problems often.
- Avoid staying in vulnerable structure.
- Agromet Advisories for Heavy Rainfall likely over Odisha and Andhra Pradesh due to both systems
- ➤ Make provision for draining out excess water from crop fields to avoid water stagnation in Odisha and Andhra Pradesh.
- > Provide mechanical support to horticultural crops and staking to vegetables.

Next bulletin will be issued at 0830 hours IST of 01st September, 2024.

(Shibin Balakrishnan) Scientist-D, RSMC, IMD, New Delhi

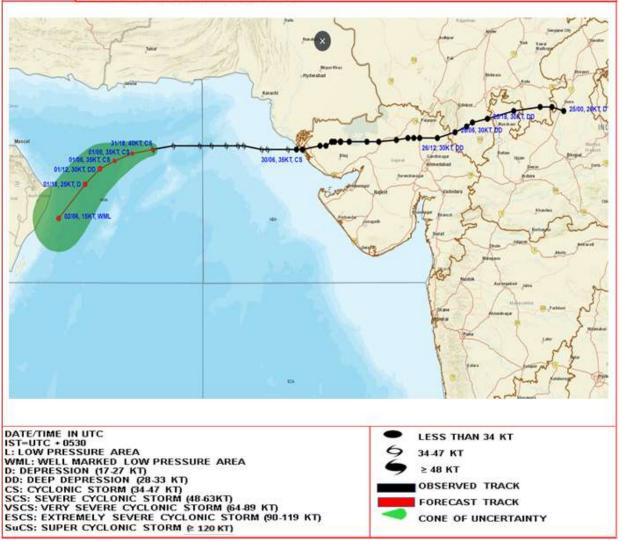
Copy to: ACWC Kolkata/ACWC Mumbai/RMC Mumbai/CWC Ahmedabad/MC Jaipur/RMC, Nagpur/MC, Bhopal//CWC Bhubaneswar/MC, Goa/MC, Ranchi





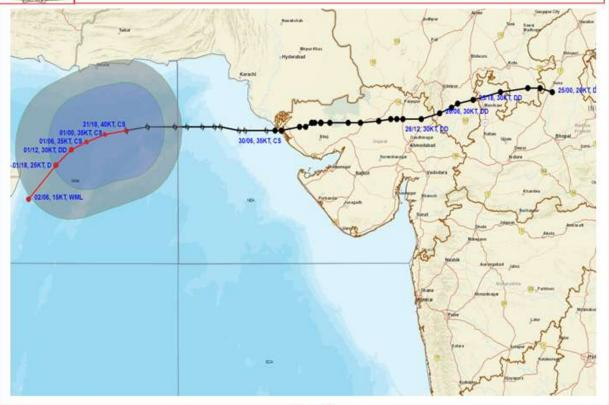


OBSERVED AND FORECAST TRACK OF CYCLONIC STORM ASNA OVER NORTHWEST AND ADJOINING NORTHEAST ARABIAN SEA BASED ON 1800 UTC (2330 IST) OF 31st AUGUST. 2024.





OBSERVED AND FORECAST TRACK OF CYCLONIC STORM ASNA OVER NORTHWEST AND ADJOINING NORTHEAST ARABIAN SEA BASED ON 1800 UTC (2330 IST) OF 31st AUGUST, 2024.



DATE/TIME IN UTC
IST=UTC + 0530
L: LOW PRESSURE AREA
WML: WELL MARKED LOW PRESSURE AREA
D: DEPRESSION (17-27 KT)
DD: DEEP DEPRESSION (28-33 KT)
CS: CYCLONIC STORM (34-47 KT)
SCS: SEVERE CYCLONIC STORM (48-63KT)
VSCS: VERY SEVERE CYCLONIC STORM (64-89 KT)
ESCS: EXTREMELY SEVERE CYCLONIC STORM (90-119 KT)
SuCS: SUPER CYCLONIC STORM (90-119 KT)

•	LESS THAN 34 KT
6	34-47 KT
6	≥ 48 KT
	■ OBSERVED TRACK
	FORECAST TRACK
	CONE OF UNCERTAINTY
AREA	OF MAXIMUM SUSTAINED WIND SPEED:
0	28-33 KT (52-61 KMPH)
	34-49 KT (62-91 KMPH)
U.	50-63 KT (92-117 KMPH)
	□ ≥ 64 KT (≥118 KMPH)

IMPACT OVER THE SEA			
MSW (knot/kmph)	Impact	Action	
28-33 (52-61)	Very rough seas	Total suspension of fishing operations	
34-49 (62-91)	High to very high seas	Total suspension of fishing operations	
50-63 (92-117)	Very high seas	Total suspension of fishing operations	
≥ 64 (≥118)	Phenomenal	Total suspension of fishing operations	



OBSERVED AND FORECAST TRACK OF DEPRESSION OVER WESTCENTRAL AND ADJOINING NORTHWEST BAY OF BENGAL BASED ON 1800 UTC (2330 IST) OF 31st AUGUST, 2024.

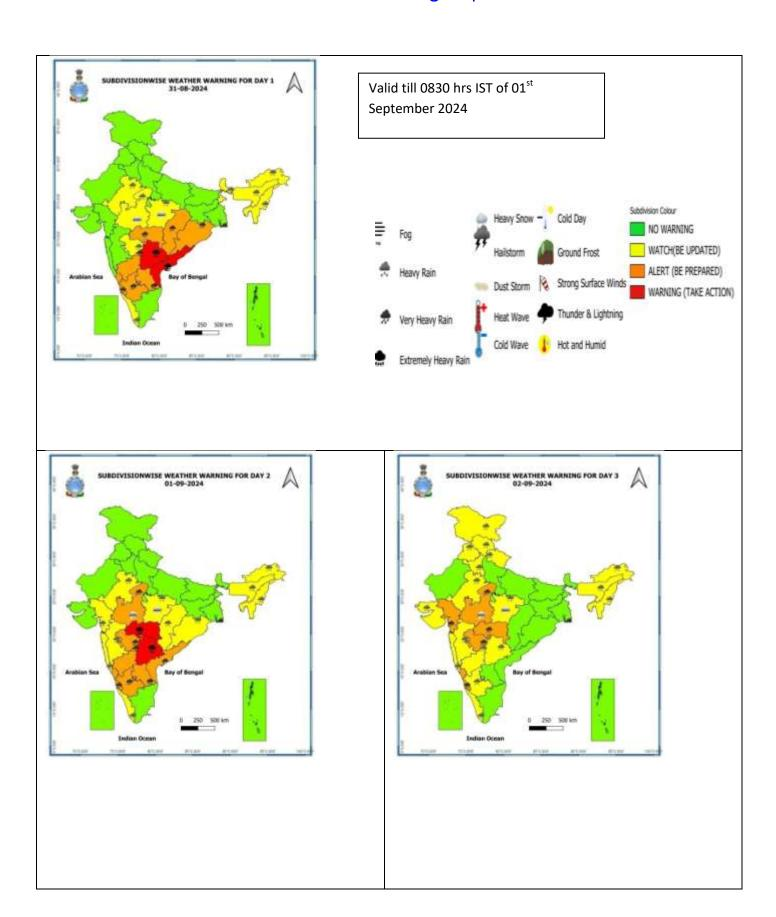


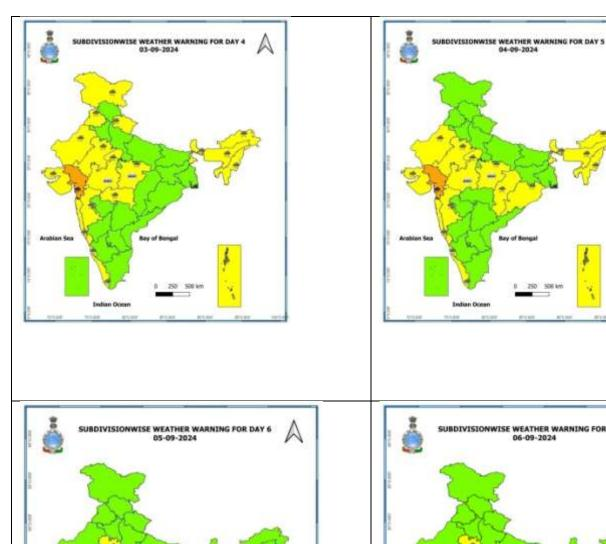
DATE/TIME IN UTC
IST=UTC + 0530
L: LOW PRESSURE AREA
WML: WELL MARKED LOW PRESSURE AREA
D: DEPRESSION (17-27 KT)
DD: DEEP DEPRESSION (28-33 KT)
CS: CYCLONIC STORM (34-47 KT)
SCS: SEVERE CYCLONIC STORM (48-63KT)
VSCS: VERY SEVERE CYCLONIC STORM (64-89 KT)
ESCS: EXTREMELY SEVERE CYCLONIC STORM (90-119 KT)
SUCS: SUPER CYCLONIC STORM (90-119 KT) SuCS: SUPER CYCLONIC STORM @ 120 KT)

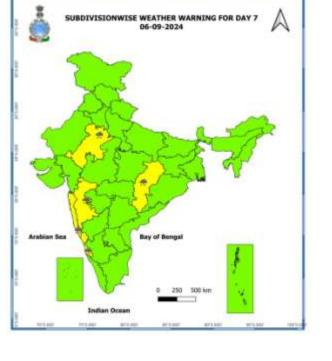
WCB: WESTCENTRAL BAY OF BENGAL ECB: EASTCENTRAL BAY OF BENGAL NWB:NORTHWEST BAY OF BENGAL

FORECAST TRACK CONE OF UNCERTAINTY

Weather Warning Graphics







- Action may be taken based on ORANGE AND RED COLOUR warnings.
- Vulnerable regions likely urban and hilly areas action may be initiated for heavy rainfall warning.
- As the lead period increases forecast accuracy decreases.

Flash Flood Guidance

24 hours Outlook for the Flash Flood Risk (FFR) till 1730 IST of 01-09-2024 :

Moderate to High flash flood risk likely over few watersheds &neighbourhoods of following Met Sub-divisions during next 24 hours

Coastal AP & Yanam - East Godavari, Guntur, Krishna, Prakasam and West Godavari districts.

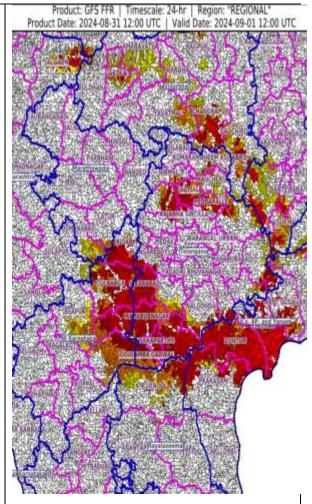
NI Karnataka - Bidar, Bijapur, Gulbarga, Raichur and Yadgir districts.

Rayalaseema - Kurnool district.

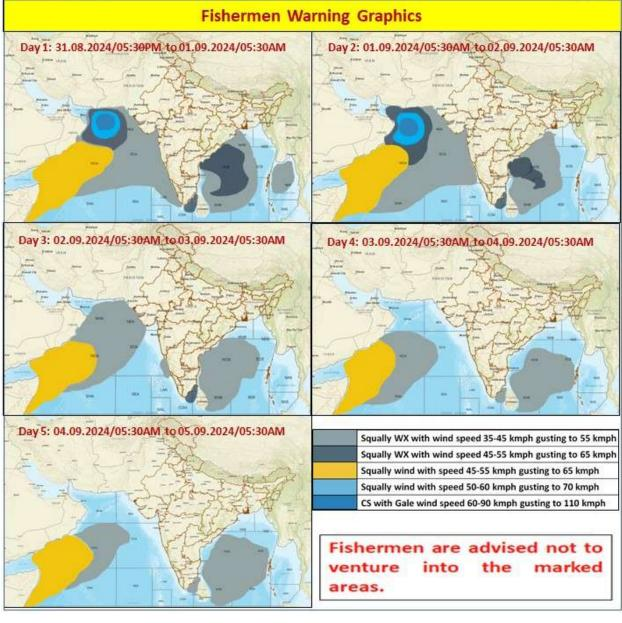
Telangana - B. Kothagudem, J. Bhupalpally, Jagtial, Jogulamba Gadwal, Khammam, Kumaram Bheem, Mahabubnagar, Mancherial, Nagarkurnool, Nalgonda, Nirmal, Nizamabad, Peddapalle, Rajanna Sircilla, Rangareddy, Sangareddy, Vikarabad and Wanaparthy districts.

Chhattisgarh - Bijapur, Dantewara, Narayanpur and Sukma districts.

Vidarbha - Akola, Amaravati, Chandrapur, Gadchiroli, Wardha and Yavatmal districts.







Annexure -I

Significant amount of rainfall (from 0830 hours IST to 1730 hours IST of yesterday, 31st August) (in cm):

Coastal Andhra Pradesh & Yanam: SRM University (Guntur) 28, Amaravati 26, Inavolu (Guntur), NTR & Chandrala 22 each, MarketYard_Chenchupeta_ARG18, R&B_Bungalow_ARG 15, Nandigama 14, Bapatla & Gannavaram 11 each, Rentachintala 9, Ongole 6, Machilipatnam 5, Vishakhapatnam & Narsapur 2each;

Telangana: Hanamkonda & Khammam 3 each, Mahabubnagar 2;

*Madhya Pradesh: Ujjain & Nowgong 2 each;

Vidarbha: Gadchiroli & Gondia 2 each;

Madhya Maharashtra: Jalgaon 2;

Gujarat state: Surat & Bhavnagar 2 each;

North Interior Karnataka: Raichur & Kalaburagi 2 each;