

## India Meteorological Department (Ministry of Earth Sciences)

#### NATIONAL BULLETIN NO.20 (BOB/01/2024)

TIME OF ISSUE: 0440 HOURS IST DATED: 27.05.2024 FROM: INDIA METEOROLOGICAL DEPARTMENT (FAX NO. 24643965/24699216/24623220)

TO: CONTROL ROOM, NDM, MINISTRY OF HOME AFFAIRS (FAX.NO. 23093750)

**CONTROL ROOM NDMA (FAX.NO. 26701729)** 

**CABINET SECRETARIAT (FAX.NO.23012284, 23018638)** 

PS TO HON'BLE MINISTER FOR S & T AND EARTH SCIENCES (FAX NO.23316745)

SECRETARY, MOES (FAX NO. 24629777)

H.Q. (INTEGRATED DEFENCE STAFF AND CDS) (FAX NO. 23005137/23005147)

**DIRECTOR GENERAL, DOORDARSHAN (23385843)** 

**DIRECTOR GENERAL, AIR (23421105, 23421219)** 

PIB MOES (FAX NO. 23389042)

UNI (FAX NO. 23355841)

D.G. NATIONAL DISASTER RESPONSE FORCE (NDRF) (FAX NO. 26105912, 2436 3260)

**DIRECTOR, PUNCTUALITY, INDIAN RAILWAYS (FAX NO. 23388503)** 

CHIEF SECRETARY, ANDAMAN & NICOBAR ISLANDS (FAX NO. 03192-232656)

CHIEF SECRETARY, GOVT. WEST BENGAL (FAX NO. 033-22144328)

CHIEF SECRETARY, GOVT. OF ODISHA (FAX NO. 0674 -2536660)

CHIEF SECRETARY, GOVT. OF ANDHRA PRADESH (FAX NO. 0863-2441029, 08645-246600)

CHIEF SECRETARY, GOVT. OF TAMIL NADU (FAX NO. 044-25672304)

CHIEF SECRETARY, GOVT. OF PUDUCHERRY (FAX NO. 0413-2337575, 2334145)

CHIEF SECRETARY, GOVT. OF TRIPURA (FAX NO. 0381-2414013, 2413200)

CHIEF SECRETARY, GOVT. OF MIZORAM (FAX NO. 0389-2322745, 2320588)

CHIEF SECRETARY, GOVT. OF MANIPUR (FAX NO. 0385-2452629)

CHIEF SECRETARY, GOVT. OF NAGALAND (FAX NO. 0370-2270057)

CHIEF SECRETARY, GOVT. OF ASSAM (FAX NO. 0361-2260900)

CHIEF SECRETARY, GOVT. OF MEGHALAYA (FAX NO. 0364-2225978)

# Sub: Severe Cyclonic Storm "Remal" (pronounced as "Re-Mal") over Coastal Bangladesh and adjoining Coastal West Bengal

The Severe Cyclonic Storm "Remal" (pronounced as "Re-Mal") over the North Bay of Bengal moved nearly northwards, with a speed of 11 kmph during past 06 hours, crossed the Bangladesh and adjoining West Bengal Coasts between Sagar Islands and Khepupara close to southwest of Mongla near Latitude 21.75°N and Longitude 89.2°E between 2230 hrs IST of 26<sup>th</sup> May to 0030 hrs IST of 27<sup>th</sup> May 2024 as a Severe Cyclonic Storm with wind speed of 110 to 120 Kmph gusting to 135 Kmph. It lay centered at 0230 hrs IST of today, the 27th May, 2024 over Coastal Bangladesh and adjoining Coastal West Bengal, near latitude 22.0°N and longitude 89.2°E about 115 km east-northeast of Sagar Islands (West Bengal), 105 km west of Khepupara (Bangladesh), 60 km east-southeast of Canning (West Bengal) and 70 km south-southwest of Mongla (Bangladesh).

The system is likely to move north-northeastwards and gradually weaken into a Cyclonic Storm by morning of today, the 27th May. Thereafter, it would move northeastwards and gradually weaken further.

Forecast track and intensity are given in the following table:

Date/Time	Position	Maximum sustained surface	Category of cyclonic
(IST)	(Lat. <sup>0</sup> N/ long. <sup>0</sup> E)	wind speed (Kmph)	disturbance
27.05.24/0230	22.0/89.2	95-105 gusting to 115	Severe Cyclonic Storm
27.05.24/0530	22.5/89.3	80-90 gusting to 100	Cyclonic Storm
27.05.24/1130	23.5/89.9	50-60 gusting to 70	Deep Depression
27.05.24/1730	24.3/90.6	35-45 gusting to 55	Depression
27.05.24/2330	25.1/91.3	20-30 gusting to 40	Well Marked Low Pressure Area

## Warnings (Graphics Attached):

## **Heavy Rainfall Warning:**

- (a) **West Bengal**: Light to moderate rainfall at most places with **heavy to very heavy rainfall** at a few places is likely over coastal districts of West Bengal and eastern districts of Gangetic West Bengal adjacent to Bangladesh on 27<sup>th</sup> May. The peak rainfall activity is likely till noon of 27<sup>th</sup> May.
  - Light to moderate rainfall at most places with **heavy to very heavy rainfall** at isolated places likely over eastern districts of Sub-Himalayan West Bengal on 27<sup>th</sup> and 28<sup>th</sup> May.
- (b) **Odisha**: Light to moderate rainfall at most places with isolated **heavy rainfall** likely over North Coastal Odisha till morning of 27<sup>th</sup> May.
- (c) **Northeastern States**: Light to moderate rainfall at most places with **heavy to very heavy rainfall** at isolated places is likely over Assam, Meghalaya, Arunachal Pradesh, Nagaland, Mizoram, Manipur & Tripura on 27<sup>th</sup> & 28<sup>th</sup> May. Isolated **extremely heavy rainfall** (≥ 20 cm) is also likely over Assam, Meghalaya on 27<sup>th</sup> & 28<sup>th</sup> May, Arunachal Pradesh on 28<sup>th</sup> May and Mizoram & Tripura on 27<sup>th</sup> May.

## **Wind Warning:**

## (a) Bay of Bengal

- ❖ Gale wind speed reaching 95-105 kmph gusting to 115 kmph is prevailing over North Bay of Bengal. It is likely to decrease becoming 80-90 kmph gusting to 100 kmph by morning on 27<sup>th</sup> May and squally wind speed reaching 45-55 kmph gusting to 65 kmph by evening of 27<sup>th</sup> May.
- ❖ Squally wind speed reaching 50-60 kmph gusting to 70 kmph will continue to prevail over adjoining central Bay of Bengal till morning of 27<sup>th</sup> May.

## (b) Along & off Bangladesh and West Bengal coasts

- ❖ Gale wind speed reaching 95-105 kmph gusting to 115 kmph will continue to prevail along & off Bangladesh and adjoining West Bengal coasts during next 3 hours. It is likely decrease thereafter gradually to become 60-70 kmph gusting to 80 kmph by forenoon and squally wind 50-60 kmph gusting to 70 kmph by afternoon of 27<sup>th</sup> May.
- ❖ Gale wind speed reaching 70-80 kmph gusting to 90 kmph will continue to prevail over Howrah, Hoogly & Kolkata, 60-70 kmph gusting to 80 kmph over East Medinipur during next 3 hours and decrease gradually thereafter.

#### (c) Along & off North Odisha coasts

**Squally wind speed reaching 45-55 kmph gusting to 65 kmph** is likely to prevail during next 3 hours and decrease gradually thereafter.

#### (d) Northeastern States

**Squally wind speed reaching 50-60 kmph gusting to 70 kmph** is likely over Mizoram Tripura & south Manipur on 27<sup>th</sup> May and **40-50 kmph gusting to 60 kmph** is likely over South Assam and Meghalava on 27<sup>th</sup> May.

## **Sea condition warning:**

## (a) North Bay of Bengal

High to Very High Sea condition is likely over North Bay of Bengal till morning of 27<sup>th</sup> May and gradually improve becoming very rough to rough by afternoon of 27<sup>th</sup> May.

## (b) Along & off Bangladesh and West Bengal coasts

High to very high sea condition is prevailing along & off Bangladesh and West Bengal coasts till 27<sup>th</sup> May morning and very rough to rough by afternoon of 27<sup>th</sup> May.

#### (c) Along &off North Odisha coast

Very rough sea condition is likely along & off North Odisha coast till morning of 27<sup>th</sup> May and improve thereafter.

## (d) Central Bay of Bengal

Very rough sea condition is likely to prevail over central Bay of Bengal till morning of 27<sup>th</sup> May and improve thereafter.

# Damage Expected over South & North 24 Parganas, Howrah, Hoogly, Kolkata & adjoining East Medinipur districts of west Bengal:

- ➤ Major damage to thatched houses/ huts. Possibilities of damage to vulnerable structure.
- Unattached metal sheets may fly.
- ➤ Breaking of tree branches, uprooting of trees. Major damage to banana and papaya trees. Dead limbs may blow off from trees.
- ➤ Damage to power and communication lines due to breaking of branches and uprooting of trees.
- ➤ Damage to Kutcha and minor damage to Pucca roads due to heavy rain.
- ➤ Damage to paddy crops, horticultural crops and orchards.
- ➤ Inundation of low-lying areas and localized flooding
- Occasional reduction in visibility due to heavy rainfall.
- ➤ Disruption of traffic due to water logging and squally winds

# Action Suggested for South & North 24 Parganas, Howrah, Hoogly, Kolkata & adjoining East Medinipur districts of West Bengal:

- > Total suspension of fishing operations.
- > Surface transport and shipping operations need to be regulated
- ➤ Onshore & Offshore operation need to be regulated as per guidelines
- ➤ Coastal hutment dwellers to move to safer places.
- People in affected areas to remain indoors.
- Avoid going to areas that face the water logging problems often.
- > Avoid staying in vulnerable structure.

## **Fishermen Warning (graphics attached):**

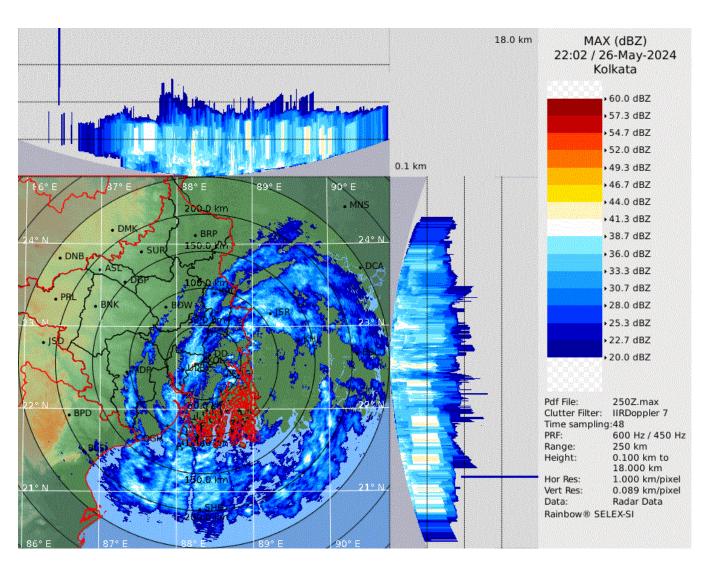
Fishermen are advised not to venture into North Bay of Bengal along and off West Bengal and Bangladesh coasts till 27<sup>th</sup> May.

The system is under continuous surveillance and the next message will be issued at 0800 hours IST of today, the 27<sup>th</sup> May, 2024.

(Dr. Shashi Kant)

Scientist D, Cyclone Warning Division, New Delhi

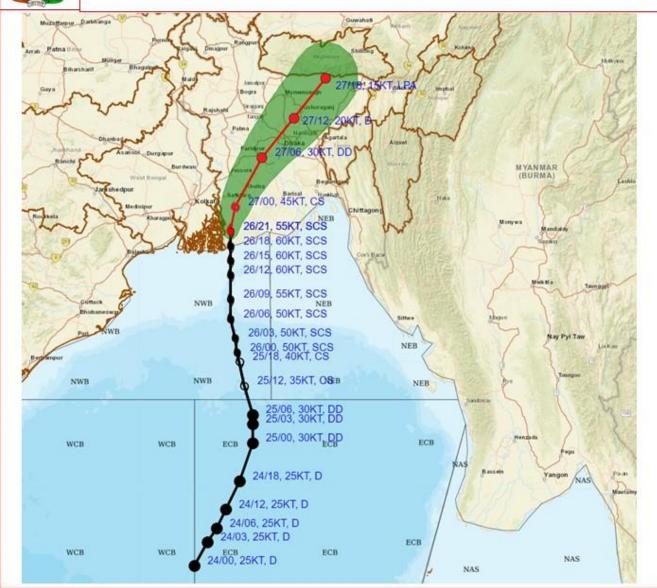
Copy to: ACWC Kolkata/ ACWC Chennai/ CWC Bhubaneswar/CWC Visakhapatnam/MO Port Blair/RMC Guwahati



Kolkata Radar Image 0332 hrs IST of today, the 27th May



FORECAST TRACK ALONGWITH CONE OF UNCERTAINITY IN ASSOCIATION WITH SEVERE CYCLONIC STORM 'REMAL' OVER NORTH BAY OF BENGAL BASED ON 2100 UTC (0230 IST) OF 26<sup>TH</sup> MAY 2024.



DATE/TIME IN UTC IST=UTC + 0530

L: LOW PRESSURE AREA

WML: WELL MARKED LOW PRESSURE AREA


D: DEPRESSION (17-27 KT)

DD: DEEP DEPRESSION (28-33 KT) CS: CYCLONIC STORM (34-47 KT)

SCS: SEVERE CYCLONIC STORM (48-63KT)

VSCS: VERY SEVERE CYCLONIC STORM (64-89 KT) ESCS: EXTREMELY SEVERE CYCLONIC STORM (90-119 KT)

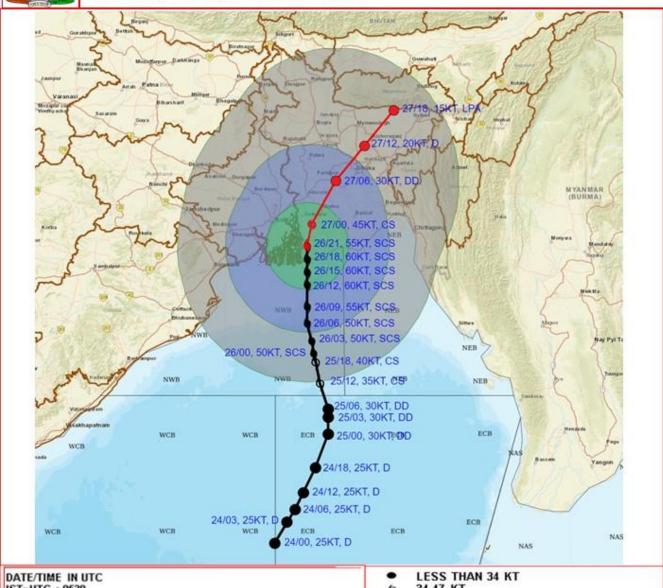
Sucs: SUPER CYCLONIC STORM № 120 KT)



Forecast	DISTANCE (KM) AND DIRECTION FROM STATIONS			
Date and Time (UTC)	Canning	Sagar Island	Khepupara	Mongla
26.05.24/2100	60, ESE	120, ENE	100, W	75, <b>SSW</b>
27.05.24/0000	70, ENE	110, WNW	110, WNW	25, WSW



FORECAST TRACK ALONGWITH QUADRANT WIND DISTRIBUTION IN ASSOCIATION WITH SEVERE CYCLONIC STORM 'REMAL' OVER NORTH BAY OF BENGAL BASED ON 2100 UTC (0230 IST) OF 26TH MAY 2024.



IST=UTC + 0530
L: LOW PRESSURE AREA
WML: WELL MARKED LOW PRESSURE AREA
D: DEPRESSION (17-27 KT)
DD: DEEP DEPRESSION (28-33 KT)
CS: CYCLONIC STORM (34-47 KT)

CS: CYCLONIC STORM (34.47 KT) SCS: SEVERE CYCLONIC STORM (48.63KT) VSCS: VERY SEVERE CYCLONIC STORM (64.89 KT)

VSCS: VERY SEVERE CYCLONIC STORM (64-89 KT) ESCS: EXTREMELY SEVERE CYCLONIC STORM (90-119 KT)

SuCS: SUPER CYCLONIC STORM @ 120 KT)

LESS THAN 34 KT

34.47 KT

≥ 48 KT

OBSERVED TRACK
FORECAST TRACK
CONE OF UNCERTAINTY

AREA OF MAXIMUM SUSTAINED WIND SPEED:

28.33 KT (52.61 KMPH)

34.49 KT (62.91 KMPH)

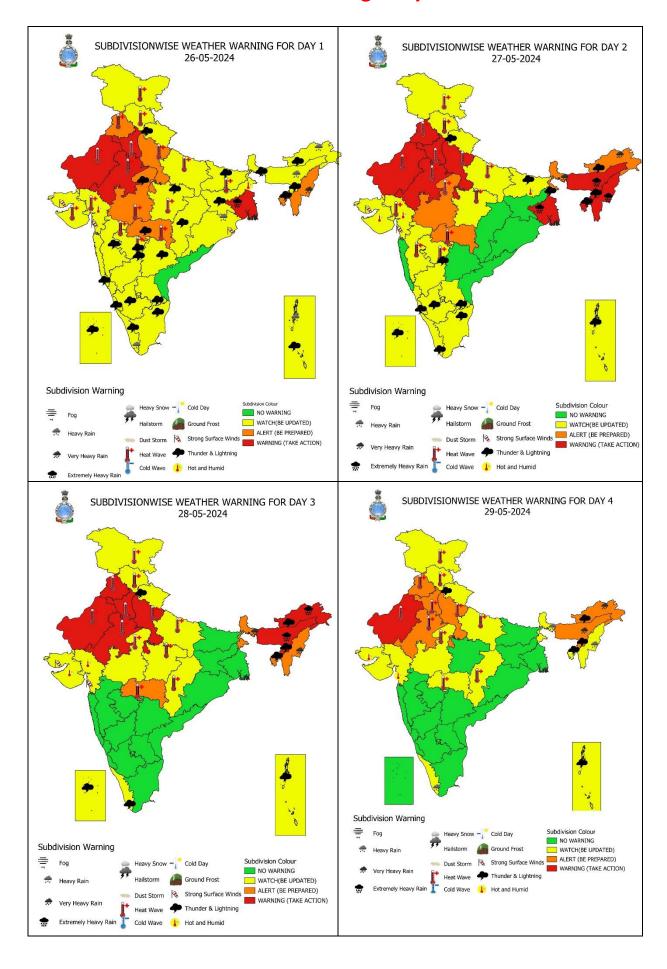
50.63 KT (92.117 KMPH)

≥ 64 KT (≥118 KMPH)

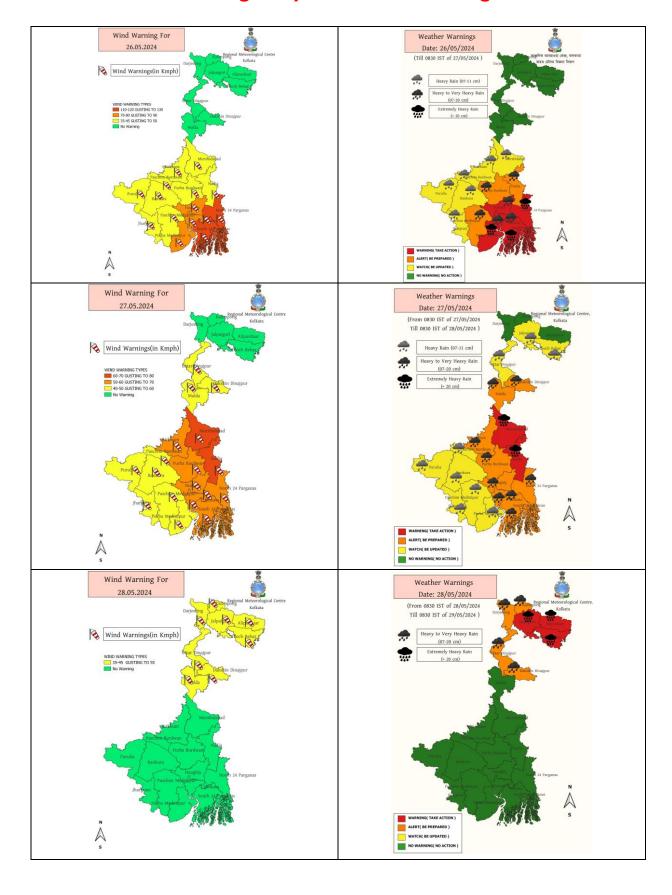
## IMPACT OVER THE SEA

MSW (knot/kmph)	Impact	Action
28-33 (52-61)	Very rough seas	Total suspension of fishing operations
34-49 (62-91)	High to very high seas	Total suspension of fishing operations
50-63 (92-117)	Very high seas	Total suspension of fishing operations
≥ 64 (≥118)	Phenomenal	Total suspension of fishing operations

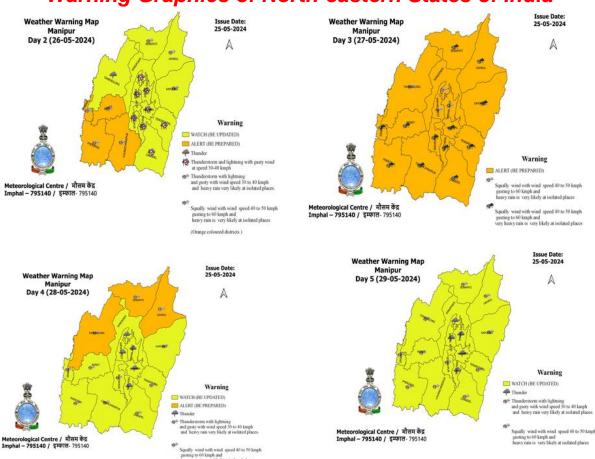
## All India Warning Graphics

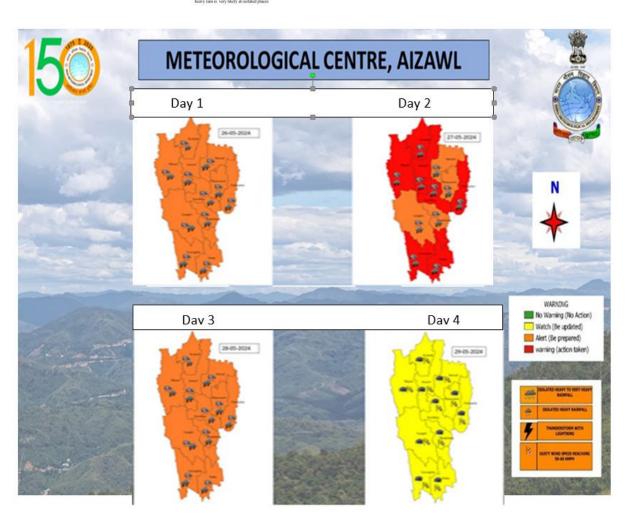


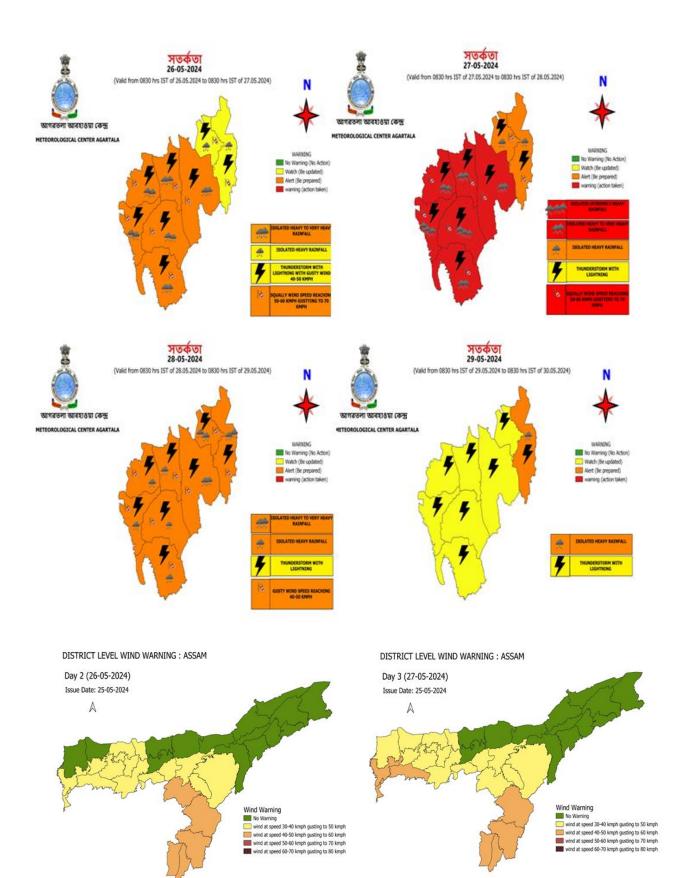
## Warning Graphics of West Bengal



## Warning Graphics of North-eastern States of India









भारत सरकार/ Government of India पृथ्वी विज्ञान मंत्रालय/ Ministry of Earth Sciences भारत मौसम विज्ञान विभाग/ India Meteorological Department मौसम विज्ञान केन्द्र/ Meteorological Centre शिलांग,मेघालय – ७९३००५/ Shillong, Meghalaya-793005



## DISTRICT LEVEL WEATHER WARNING MAP FOR MEGHALAYA





Meghalaya
Day-3 (28-05-2024)

WEST GARO
HILLS
WEST RHASI
HILLS
HI

Weather Warning Map

Weather Warning Map

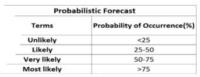


Meghalaya
Day-5 (30-05-2024)

WEST DASS
HILLS

# WARNING WARNING (TAKE ACTION) ALERT ( BE PREPARED) WATCH (BE UPDATED) NO WARNING ( NO ACTION)

INTENSITY	RAINFALL (mm
Heavy Rain	64.5 to 115.5
Very Heavy Rain	115.6 to 204.4
Very Heavy Rain Extremely Heavy rain	115.6 to 204 >204.4





**Heavy Rainfall** 



Cyclone

Issue Date: 26-05-2024

Issue Date: 26-05-2024



Thunderstorm with Lightning



Squall/Hail



Strong Winds



Visibility



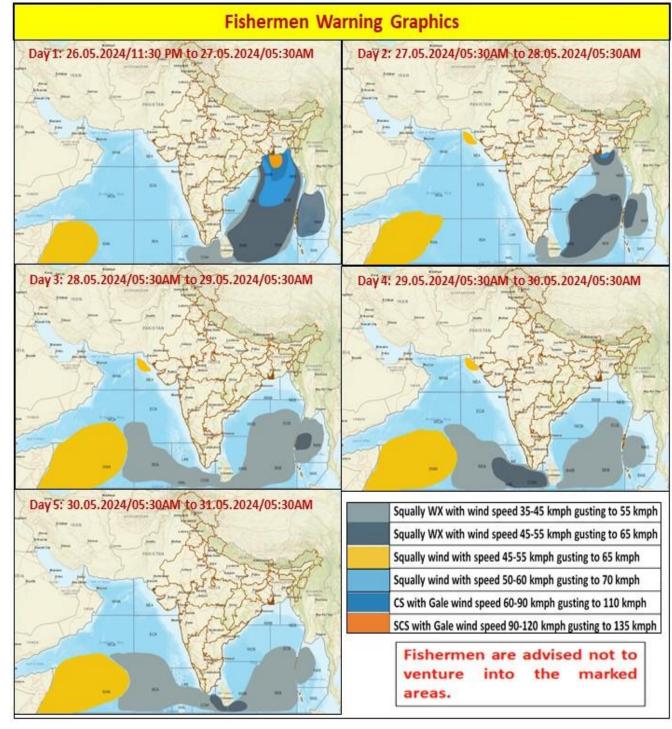
Lightning



Dense Fog





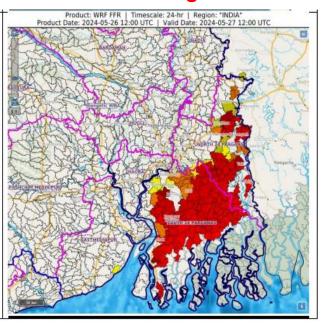


## Flash Flood Guidance for West Bengal

## 24 hours Outlook for the Flash Flood Risk (FFR) till 1730 IST of 27-05-2024 :

Moderate to High flash flood risk likely over few watersheds & neighbourhoods of extreme southern parts of Gangetic West Bengal Met Sub-divisions during next 24 hours.

Surface runoff may occur on low lying areas due to persistent rainfall under the influence of impending Severe Cyclonic Storm "Remal" in next 24 hours.

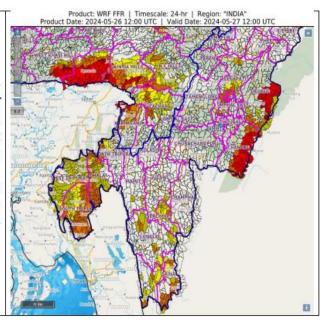


## Flash Flood Guidance for Northeastern States

## 24 hours Outlook for the Flash Flood Risk (FFR) till 1730 IST of 27-05-2024:

Low to Moderate flash flood risk likely over few watersheds & neighbourhoods of Southern parts of Assam & Meghalaya and NMMT Met Sub-divisions during next 24 hours.

Surface runoff may occur on low lying areas due to persistent rainfall under the influence of impending Severe Cyclonic Storm "Remal" in next 24 hours.



Flash Flood Threat	Flash Flood Risk	
High Threat (Take Action)	High Risk (Take Action)	
Moderate threat (Be Prepared)	Moderate Risk (Be Prepared)	
Low Threat (Be Updated)	Low Risk (Be Updated)	

## Wind & Flood Hazard Maps of West Bengal

