

India Meteorological Department (Ministry of Earth Sciences)

NATIONAL BULLETIN NO. 18 (BOB/06/2024)

DATED: 24.10.2024

TIME OF ISSUE:2030 HOURS IST

FROM: INDIA METEOROLOGICAL DEPARTMENT (FAX NO. 24643965/24699216/24623220)

TO: CONTROL ROOM, NDM, MINISTRY OF HOME AFFAIRS (FAX.NO. 23093750)

CONTROL ROOM NDMA (FAX.NO. 26701729)

CABINET SECRETARIAT (FAX.NO.23012284, 23018638)

PS TO HON'BLE MINISTER FOR S & T AND EARTH SCIENCES (FAX NO.23316745)

SECRETARY, MOES (FAX NO. 24629777)

H.Q. (INTEGRATED DEFENCE STAFF AND CDS) (FAX NO. 23005137/23005147)

DIRECTOR GENERAL, DOORDARSHAN (23385843)

DIRECTOR GENERAL, AIR (23421105, 23421219)

PIB MOES (FAX NO. 23389042)

UNI (FAX NO. 23355841)

D.G. NATIONAL DISASTER RESPONSE FORCE (NDRF) (FAX NO. 26105912, 2436 3260)

DIRECTOR, PUNCTUALITY, INDIAN RAILWAYS (FAX NO. 23388503)

CHIEF SECRETARY, ODISHA (FAX NO. 0674-2536660)

CHIEF SECRETARY, WEST BENGAL (FAX NO. 033-22144328)

CHIEF SECRETARY, ANDAMAN & NICOBAR ISLANDS (FAX NO. 03192-232656)

CHIEF SECRETARY, ANDHRA PRADESH (FAX NO. 0863-2441029)

CHIEF SECRETARY, TAMIL NADU (FAX NO. 044-25672304)

CHIEF SECRETARY, PUDUCHERRY (FAX NO. 0413-2334145)

CHIEF SECRETARY, JHARKHAND (FAX NO. 0651-2400240)

CHIEF SECRETARY, BIHAR (FAX NO. 0612-2205800)

Subject: Severe Cyclonic storm "DANA" over northwest Bay of Bengal (Post Landfall Outlook for Odisha and West Bengal coasts: Red Message)

The severe cyclonic storm "DANA" (pronounced as Dana) over northwest Bay of Bengal moved north-northwestwards with a speed of 13 kmph during past 6 hours and lay centred at 1730 hrs IST of today, the 24th October, over the same region, near latitude 19.8° N and longitude 87.5°E, about 100 km east-southeast of Paradip (Odisha), 130 km south-southeast of Dhamara (Odisha) and 210 km south-southwest of Sagar Island (West Bengal).

It is very likely to move north-northwestwards and cross north Odisha and West Bengal coasts between Puri and Sagar Island close to Bhitarkanika and Dhamara (Odisha) during mid-night of 24th to morning of 25th October, 2024 as a severe Cyclonic Storm with a wind speed of 100-110 kmph gusting 120 kmph.

The system is under continuous surveillance of the Doppler Weather Radar at Paradip and Gopalpur.

Forecast track and intensity are given in the following table:

Date/Time (IST)		Maximum Sustained Surface Wind Speed (Kmph)	Category Of Cyclonic Disturbance
24.10.24/1730	19.8/87.5	105-115 gusting to 125	Severe Cyclonic Storm
24.10.24/2330	20.4/87.2	100-110 gusting to 120	Severe Cyclonic Storm
25.10.24/0530	20.8/86.8	100-110 gusting to 120	Severe Cyclonic Storm
25.10.24/1130	21.1/86.4	85-95 gusting to 105	Cyclonic Storm
25.10.24/1730	21.2/85.9	50-60 gusting to 70	Deep Depression

(i) Rainfall Warning:

- Light to moderate rainfall at most places with heavy to very heavy rainfall at a few places and extremely heavy rainfall (≥ 21 cm) at isolated places over Baleswar, Mayurbhanj, Bhadrak, Kendrapara, Jagatsingpur Kendujhar, Jajpur, Cuttack and Dhenkanal, Khorda and Puri districts of Odisha on 24th & 25th October.
- ❖ Light to moderate rainfall at most places with heavy to very heavy rainfall at a few places with extremely heavy rainfall at isolated places over South & North 24 Parganas, East & West Medinipur, Jhargram, Howrah, Hooghly, Kolkata and Bankura districts of Gangetic West Bengal on 24th & 25th October.
- ❖ Light to moderate rainfall at most places is likely over south Jharkhand with heavy rainfall at isolated places on 24th and heavy to very heavy rainfall at isolated places on 25th October.
- ❖ Light to moderate rainfall at most places is likely over South Bihar with **heavy rainfall** at isolated places on 24th and 25th October.

(ii) Wind Warning:

Northwest Bay of Bengal: Gale wind speed reaching 105-115 gusting to 125 kmph is prevailing. It is likely to increase gradually becoming 105-115 kmph gusting to 125 kmph from 24th Oct evening to mid-night and 100-110 kmph gusting to 120 kmph till morning of 25th October.

Adjoining areas of central Bay of Bengal: Gale wind speed reaching 80-90 kmph gusting to 110 kmph is prevailing and likely to continue till 24th Oct midnight. It is likely to decrease gradually thereafter.

Along & off Odisha-west Bengal coasts: Gale wind speed reaching 60-70 kmph gusting to 80 kmph is prevailing. It would gradually increase becoming 100-110 kmph gusting to 120 kmph along & off north Odisha and east Medinipur district of West Bengal from 24th afternoon till morning of 25th October and decrease gradually thereafter.

Gale wind speed reaching 60-80 kmph gusting to 90 kmph is likely along & off south Odisha and remaining districts of coastal West Bengal from 24th evening till 25th Oct morning and decrease gradually thereafter.

Adjoining areas of northeast Bay of Bengal: Squally wind speed reaching 50-60 kmph gusting to 70 kmph is likely to prevail till 25th morning and decrease gradually thereafter.

South Jharkhand: Squally wind speed reaching 40-50 gusting to 60 kmph is very likely to prevail from morning of 25th till evening of 26th October.

(iii) Storm surge warning:

Storm surge of 1.0 to 2.0 m height above astronomical tide is very likely to inundate low lying areas of Kendrapara, Bhadrak & Balasore districts of Odisha and East Medinipur districts of West Bengal during the time of landfall.

Storm surge of 0.5 to 1.0 m height above astronomical tide is very likely to inundate low lying areas of South 24-Parganas district of West Bengal and Jagatsinghpur district of Odisha during the time of landfall.

(iv) Sea Condition:

Northwest Bay of Bengal: Sea condition is likely to be **Very High** till 25th morning and improve gradually thereafter.

Adjoining areas of central Bay of Bengal: Sea condition is likely to be high till 24th October midnight. It is likely to improve gradually thereafter.

Adjoining areas of northeast Bay of Bengal: Sea condition is likely to be Rough to Very Rough till 25th morning and improve gradually thereafter.

Along & off Odisha-west Bengal coasts: High to Very High till 25th Oct forenoon and improve gradually thereafter.

(v) Fishermen Warning:

- ➤ Total suspension of fishing operations on 24th & 25th Oct over Central and North Bay of Bengal.
- > Fishermen are advised not to venture into
 - Adjoining areas of central Bay of Bengal till 24th Oct.
 - Northwest & adjoining northeast Bay of Bengal and along & off Odisha, West Bengal and Bangladesh coasts till 25th October.
- Impact Expected over districts of Odisha (Baleswar, Bhadrak, Kendrapara, Jajpur, Jagatsinghpur, Puri, Khorda, Mayurbhanj, Kendujhar, Cuttack, Dhenkanal) and West Bengal (East & West Medinipur, South & North 24 Parganas, Jhargram, Howrah, Hooghly, Kolkata, & Bankura)
- ➤ Major damage to thatched houses/ huts. Roof tops may blow off. Unattached metal sheets may fly.
- > Breaking of tree branches and uprooting of trees. Large dead limbs blown from trees.
- > Damage to power and communication lines.
- ➤ Major damage to Kutcha and some damage to Pucca roads. Flooding of escape routes.
- > Damage to vulnerable structure.
- Major damage to standing crops including banana, papaya, horticultural and vegetable crops due to inundation and wind.
- Damage to embankments/ salt pans.
- ➤ Localized Flooding of roads, water logging in low lying areas and closure of underpasses mainly in urban areas of the above region.
- Occasional reduction in visibility due to heavy rainfall.
- Disruption of traffic in major cities and roadways due to water logging in roads and poor visibility due to heavy rain leading to increased travel time and incidents
- ➤ Localized Landslides/Mudslides/landslips/mud slips/land sinks/mud sinks.

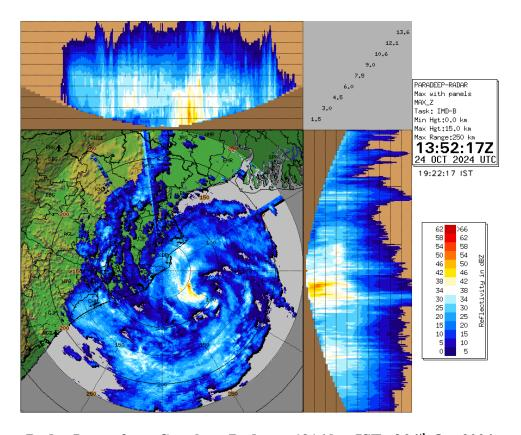
- > Likely disruption of marine and inland water transportation like small boats and trawlers.
- ➤ It may lead to riverine flooding in some river catchments (for riverine flooding please visit Webpage of Central Water Commission)
- Action Suggested for districts of Odisha (Baleswar, Bhadrak, Kendrapara, Jajpur, Jagatsinghpur, Puri, Khorda, Mayurbhanj, Kendujhar, Cuttack, Dhenkanal) and West Bengal (East & West Medinipur, South & North 24 Parganas, Jhargram, Howrah, Hooghly, Kolkata & Bankura)
- ➤ Total suspension of fishing operations during 24th to 25th Oct over Central and North Bay of Bengal.
- > Fishermen are advised not to venture into
 - ✓ Adjoining areas of central Bay of Bengal till 24th Oct.
 - ✓ Northwest and adjoining northeast Bay of Bengal and along & off Odisha, West Bengal and Bangladesh coasts on 24th & 25th October morning.
- > Movement in motor boats unsafe
- > Coastal hutment dwellers to be moved to safer places.
- People in affected areas to remain indoors.
- > Judicious regulation of onshore/offshore, Port and maritime activities including shipping.
- Judicious regulation of tourism activities in coastal areas.
- Judicious regulation of surface transports including railways and roadways.
- > Check for traffic congestion on your route before leaving for your destination.
- Follow any traffic advisories that are issued in this regard.
- Avoid going to areas that face the water logging problems often.
- Avoid staying in vulnerable structure.

Next bulletin will be issued at 2330 hours IST of today, the 24th October, 2024.

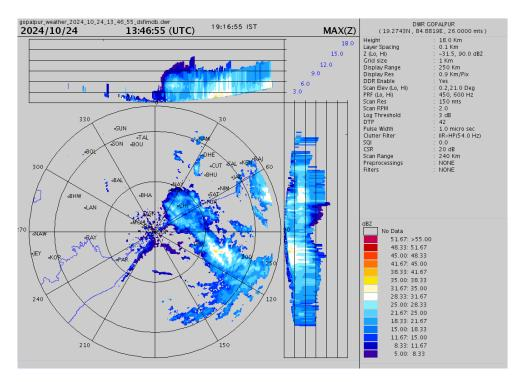
(M. Sharma) Scientist-D, RSMC & IMD, New Delhi

Copy to: ACWC Kolkata/ACWC Chennai/CWC Bhubaneswar/CWC Vishakhapatnam/Meteorological Centre Port Plair/MC Ranchi/MC, Patna

Radar Image from Paradeep Radar at 1922 hrs IST of 24th Oct 2024

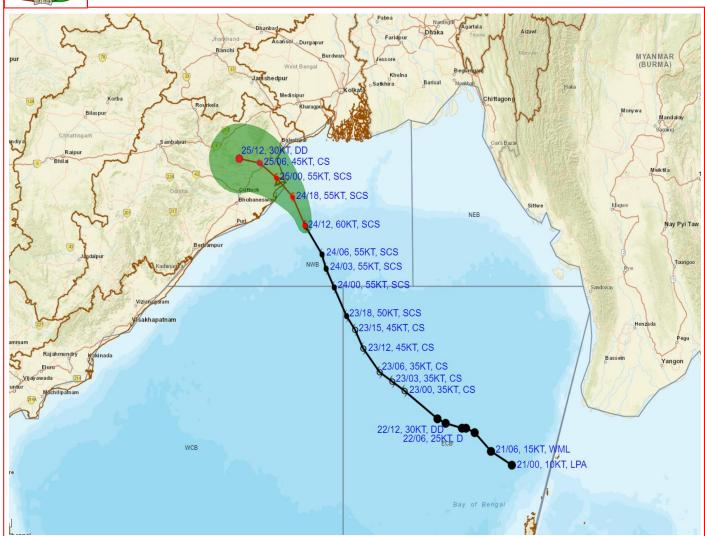


Radar Image from Gopalpur Radar at 1916 hrs IST of 24th Oct 2024





OBSERVED AND FORECAST TRACK ALONGWITH CONE OF UNCERTAINITY OF SEVERE CYCLONIC STORM 'DANA' OVER NORTHWEST BAY OF BENGAL BASED ON 1200 UTC (1730 Hrs. IST) OF 24th OCTOBER 2024



DATE/TIME : IN UTC IST : UTC + 0530

KT : NAUTICAL MILE S/HOUR = 1.85 KM/HOUR

LPA : LOW PRE SSURE ARE A


WML : WELL MARKED LOW PRESSURE AREA

D : DE PRE SSION (17-27 K T)
DD : DE EP DE PRE SSION (28-33 K T)
CS : CYCLONIC STORM (34-47 K T)

SCS : SEVERECY CLONIC STORM (48-63 KT)
VSCS : VERY SEVERECY CLONIC STORM (64-89 KT)

ESCS : EXTREMELY SEVERE CYCLONIC STORM (90-119 KT)

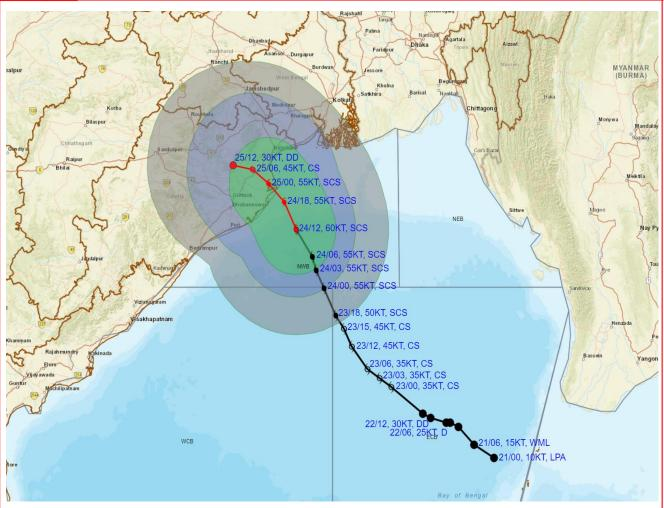
SuCS : SUPER CYCLONIC STORM (≥120 KT)



Forecast	DISTANCE	(KM) AND DIRECTION FROM STATIONS	
Date and Time (UTC)	PARADIP (CWR)	DHAMARA	SAGAR ISLAND
24.10.24/1200	100, ESE	130, SSE	210, SSW
25.10.24/1200	130, NW	110, WNW	230, WSW



OBSERVED AND FORECAST TRACK ALONGWITH QUADRANT WIND DISTRIBUTION OF SEVERE CYCLONIC STORM 'DANA' OVER NORTHWEST BAY OF BENGAL BASED ON 1200 UTC (1730 Hrs. IST) OF 24th OCTOBER 2024



DATE/TIME : IN UTC IST : UTC + 0530

KT : NAUTICAL MILE S/HOUR = 1.85 KM/HOUR

LPA : LOW PRE SSURE ARE A

WML : WELL MARKED LOW PRE SSURE ARE A

D : DE PRE SSION (17-27 K T)
DD : DE EP DE PRE SSION (28-33 K T)
CS : CYCLONIC STORM (34-47 K T)

SCS : SEVERECY CLONIC STORM (48-63 KT)
VSCS : VERY SEVERECY CLONIC STORM (64-89 KT)

ESCS : EXTREMELY SEVERE CYCLONIC STORM (90-119 KT)

SuCS : SUPER CYCLONIC STORM (≥120 KT)

LESS THAN 34 KT

34.47 KT ≥ 48 KT

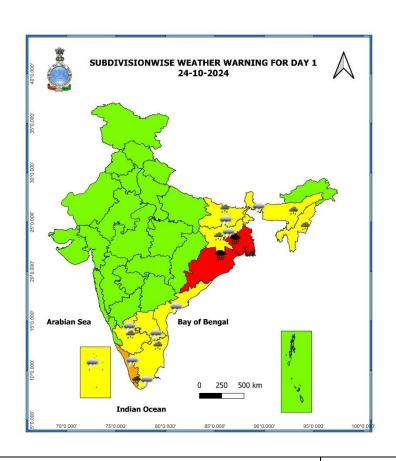
OBSERVED TRACK
FORECAST TRACK
CONE OF UNCERTAINTY

AREA OF MAXIMUM SUSTAINED WIND SPEED:

28-33 KT (52-61 KMPH)
34-49 KT (62-91 KMPH)
50-63 KT (92-117 KMPH)
≥ 64 KT (≥118 KMPH)

IMPACT	OVER	THE	SEA
HVIPACI	OVEN	INE	364

MSW (knot/kmph)	Impact	Action
28-33 (52-61)	Very rough seas	Total suspension of fishing operations
34-49 (62-91)	High to very high seas	Total suspension of fishing operations
50-63 (92-117)	Very high seas	Total suspension of fishing operations
≥ 64 (≥118)	Phenomenal	Total suspension of fishing operations





COLOUR CODED WARNING

No Warning (No Action)

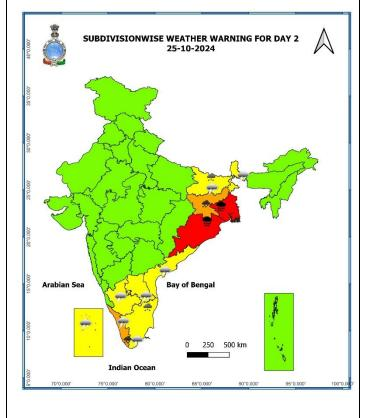
Watch (Be Aware)

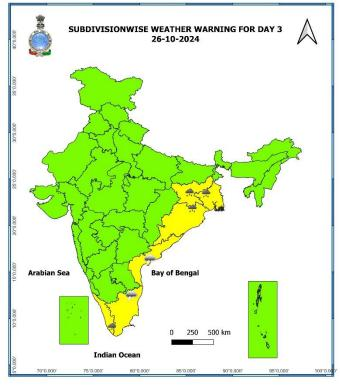
Alert (Be Prepared To Take Action)

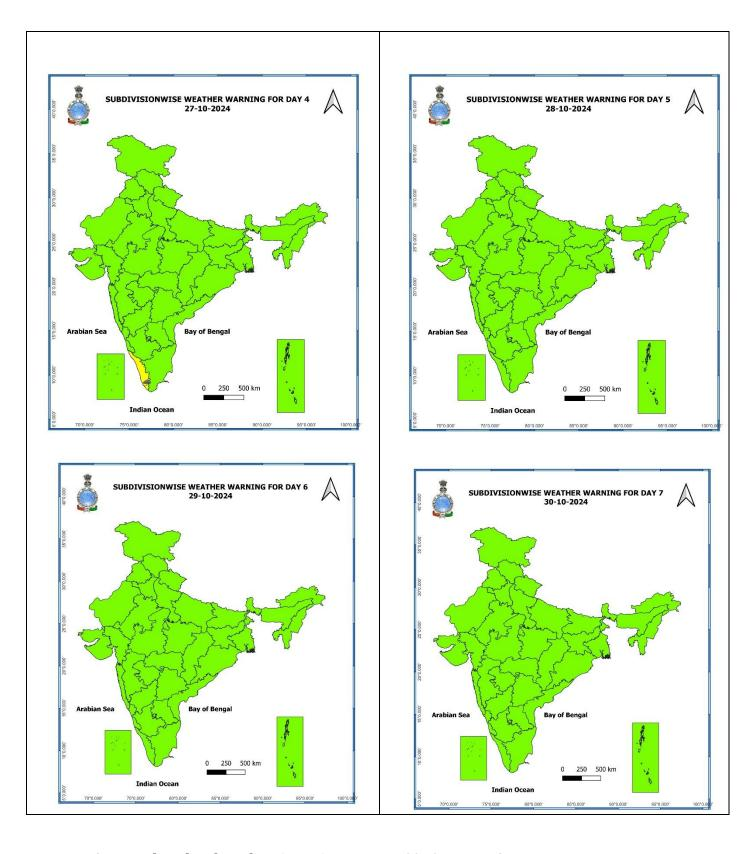
Warning (Take Action)

Probabilistic Forecast

Terms	Probability of Occurrence (%)		
Unlikely	< 25		
Likely	25 - 50		
Very Likely	50 - 75		
Most Likely	> 75		

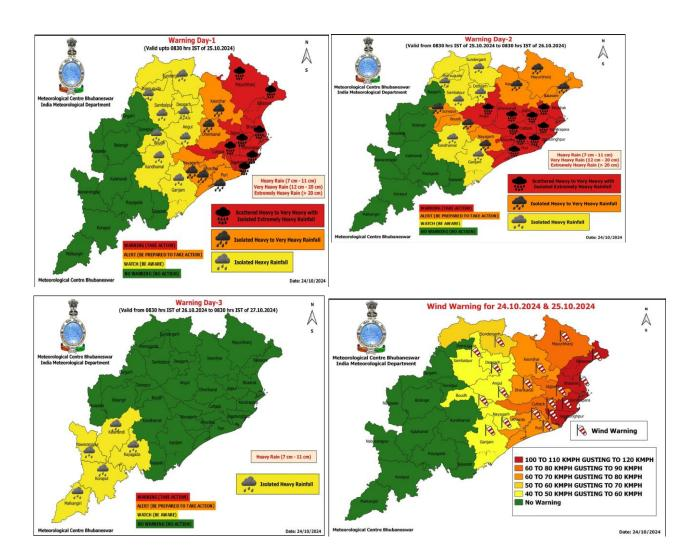




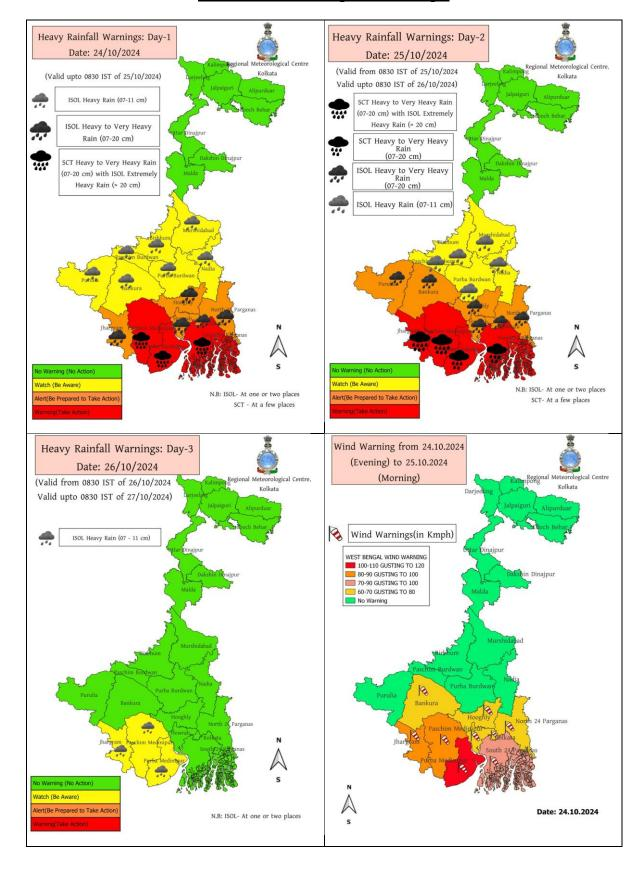


- Action may be taken based on **ORANGE** AND **RED** COLOUR warnings.
- Vulnerable regions likely urban and hilly areas action may be initiated for heavy rainfall warning.
- As the lead period increases forecast accuracy decreases.

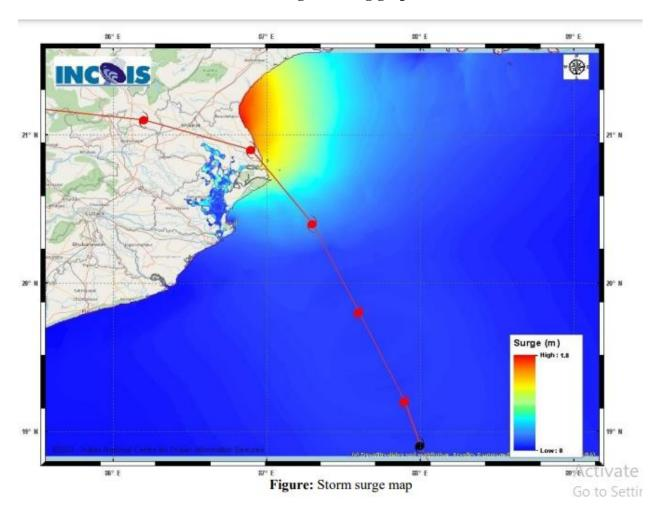
District-wise Warning of Odisha



District-wise Warning of West Bengal

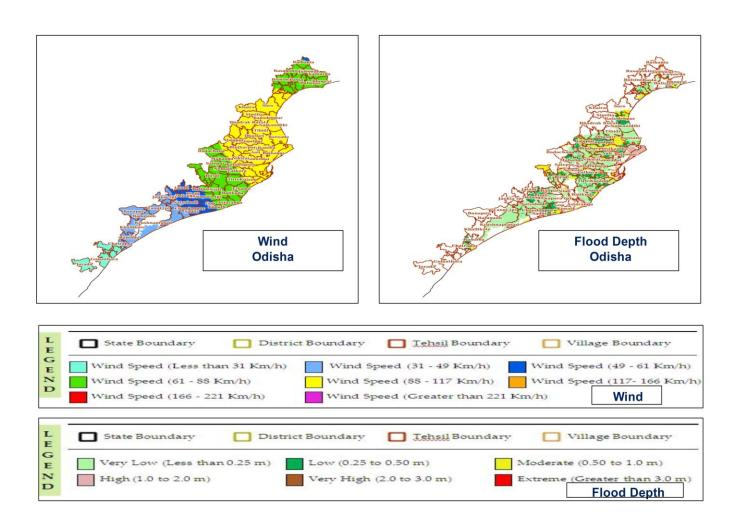


Storm Surge warning graphics



MANDAL/TALUK	DISTRICT	STATE/UNION TERRITORY	NEARESTPLACE OF HABITATION		EXPECTED INUNDATION EXTENT (km)
Baleshwar	Baleshwar	Odisha	Kumbhirgari	0.5-1.8	Upto 1.08
Bhadrak	Bhadrak	Odisha	Mohanpur	1.1-1.8	Upto 1.00
Jagatsinghpur	Jagatsinghapur	Odisha	Musadia	0.2-0.5	Upto 2.54
Kanthi	Purba Medinipur	West Bengal	Dakshin Purushottampur	0.3-1.0	Upto 0.98
Kendraparha	Kendrapara	Odisha	Tikayat Nagar	0.2-1.2	Upto 3.01

Impact Based Forecast by Web-Based Dynamic Composite Risk Atlas & Decision Support System (Web-DCRA & DSS)



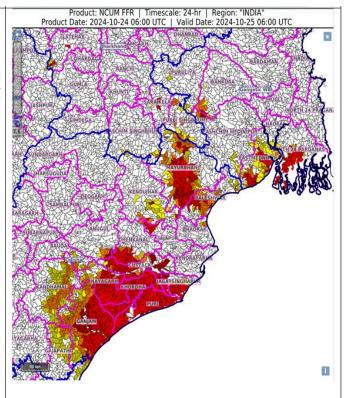
24 HOURS OUTLOOK FOR THE FLASH FLOOD RISK

24 hours Outlook for the Flash Flood Risk (FFR) till 1130 IST of 25-10-2024 :

Low to Moderate flash flood risk likely over few watersheds & neighbourhoods of following Met Sub-divisions during next 24 hours.

Odisha - Anugul, Baleshwar, Bauda, Bhadrak, Cuttack, Dhenkanal, Gajapathi, Ganjam, Jagatsinghapur, Kandhamal, Jajapur, Kendujhar, Khordha, Mayurbhanj, Nayagarh and Puri districts. Gangetic West **Bengal** Bankura, Eastmednipur, Pashchim Medinipur and South 24 **Parganas** districts.

Surface runoff/ Inundation may occur at some fully saturated soils & low-lying areas over AoC as shown in map due to expected rainfall occurrence in next 24 hours.







Fishermen Warning Graphics

