

# **India Meteorological Department**

# (Ministry of Earth Sciences)

NATIONAL BULLETIN NO.: 14 (BOB/04/2024)

TIME OF ISSUE: 2015 HOURS IST DATED: 10.09.2024

FROM: INDIA METEOROLOGICAL DEPARTMENT (FAX NO. 24643965/24699216/24623220)

TO: CONTROL ROOM, NDM, MINISTRY OF HOME AFFAIRS (FAX.NO. 23093750)

CONTROL ROOM NDMA (FAX.NO. 26701729)

**CABINET SECRETARIAT (FAX.NO.23012284, 23018638)** 

PS TO HON'BLE MINISTER FOR S & T AND EARTH SCIENCES (FAX NO.23316745)

SECRETARY, MOES (FAX NO. 24629777)

H.Q. (INTEGRATED DEFENCE STAFF AND CDS) (FAX NO. 23005137/23005147)

**DIRECTOR GENERAL, DOORDARSHAN (23385843)** 

**DIRECTOR GENERAL, AIR (23421105, 23421219)** 

**PIB MOES (FAX NO. 23389042)** 

**UNI (FAX NO. 23355841)** 

D.G. NATIONAL DISASTER RESPONSE FORCE (NDRF) (FAX NO. 26105912, 2436 3260)

DIRECTOR, PUNCTUALITY, INDIAN RAILWAYS (FAX NO. 23388503)

CHIEF SECRETARY, ODISHA (FAX NO. 0674-2536660)

CHIEF SECRETARY, ANDHRA PRADESH (FAX NO. 0863-2441029, 08645-246600)

CHIEF SECRETARY, JHARKHAND (FAX NO. 0651-2400255)

CHIEF SECRETARY, CHHATTISGARH (FAX NO. 0771-2221206)

CHIEF SECRETARY, MADHYA PRADESH (FAX NO. 0755-2441076)

CHIEF SECRETARY, MAHARASHTRA (FAX NO. 022-22028594)

CHIEF SECRETARY, UTTAR PRADESH (FAX NO. 52222-39283)

CHIEF SECRETARY, TELANGANA (FAX NO. 040-23453700)

### Sub: Well Marked Low Pressure Area over Northeast Madhya Pradesh and neighbourhood

The depression over North Chhattisgarh moved northwestwards and weakened into a well marked low pressure area over Northeast Madhya Pradesh and neighbourhood at 1730 hours IST of today, the 10<sup>th</sup> September.

However, there is a possibility of re-intensification of the system into a depression around evening of 11<sup>th</sup> September over central parts of North Madhya Pradesh and adjoining Uttar Pradesh.

Thus, the system is under continuous monitoring.

### Warnings:

# (i) Rainfall warning

**Chhattisgarh:** Light to moderate rainfall at most places is very likely with **heavy to very heavy** rainfall at a few places on 10<sup>th</sup> September.

**East Madhya Pradesh:** Light to moderate rainfall at most places is very likely with **heavy to very heavy rainfall** at a few places and **extremely heavy falls** at isolated places on 10<sup>th</sup> and **heavy to very heavy rainfall** at isolated places during 11<sup>th</sup> to 14<sup>th</sup> September.

West Madhya Pradesh: Light to moderate rainfall at many places is very likely with heavy to very heavy rainfall at a few places and extremely heavy rainfall at isolated places on10<sup>th</sup> & 11<sup>th</sup>; heavy to very heavy rainfall at a few places during 12<sup>th</sup> to 14<sup>th</sup> September.

**Vidarbha:** Light to moderate rainfall at most places is likely with **heavy to very heavy rainfall** at a few places on 10<sup>th</sup> and 11<sup>th</sup> September.

**South Uttar Pradesh:** Light to moderate rainfall at many places is likely with **heavy rainfall** at isolated places on 10<sup>th</sup> and heavy to very heavy at isolated places during 11<sup>th</sup> – 13<sup>th</sup> September.

**Odisha:** Light to moderate rainfall at many places is very likely with **heavy rainfall** at isolated places over northwest Odisha on 10<sup>th</sup> September.

# (iii) Flash Flood Guidance: (Graphics Attached)

# 24 hours Outlook for the Flash Flood Risk (FFR) till 1730 IST of 11-09-2024 :

**Moderate to high flash flood risk** likely over few watersheds & neighbourhoods of following Met Sub-divisions during next 24 hours.

**East Madhya Pradesh -** Anuppur, Balaghat, Chhatarpur, Chhindwara, Damoh, Dindori, Jabalpur, Katni, Mandla, Narshimapura, Niwari, Panna, Rewa, Sagar, Satna, Seoni, Shahdol, Sidhi, Singrauli, Tikamgarh and Umaria districts.

**Low to Moderate flash flood risk** likely over few watersheds & neighbourhoods of following Met Sub-divisions during next 24 hours.

**East Rajasthan -** Banswara, Baran, Bundi, Dungarpur, Pratapgarh, Jhalawar and Kota districts. **Vidarbha -** Bhandara, Gadchiroli, Gondiya and Amrawati districts.

**West Madhya Pradesh -** Agar-Malwa, Betul, Bhopal, Burhanpur, Dewas, Dhar, Guna, Harda, Jhabua, Khandwa, Raisen, Rajgarh, Ratlam, Videsha and Hoshangabad districts.

Surface runoff/ Inundation may occur at some fully saturated soils & low-lying areas over area of concern as shown in map due to expected rainfall occurrence in next 24 hours.

# (iv) Impact Expected (Chhattisgarh, Madhya Pradesh, Vidarbha and South Uttar Pradesh due to heavy rainfall)

- ✓ Localized Flooding of roads, water logging in low lying areas and closure of underpasses mainly in urban areas of the above region.
- ✓ Occasional reduction in visibility due to heavy rainfall.
- ✓ Disruption of traffic in major cities and roadways due to water logging in roads leading to increased travel time.
- ✓ Minor damage to kutcha roads.
- ✓ Possibilities of damage to vulnerable structure.
- ✓ Localized Landslides/Mudslides/landslips/mud slips/land sinks/mud sinks.
- ✓ Damage to horticulture and standing crops in some areas due to inundation and wind.
- ✓ It may lead to riverine flooding in some river catchments (for riverine flooding please visit Web page of CWC)

### (v) Action Suggested (Chhattisgarh, Madhya Pradesh, Vidarbha and South Uttar Pradesh)

- ✓ Judicious regulation of surface transports including railways and roadways.
- ✓ Check for traffic congestion on your route before leaving for your destination.
- ✓ Follow any traffic advisories that are issued in this regard.
- ✓ Avoid going to areas that face the water logging problems often.
- Avoid staying in vulnerable structure.

# (vi) Agromet advisories for Heavy Rainfall likely over various parts of the country

- ✓ Provide mechanical support to horticultural crops & staking to vegetables.
- ✓ Keep the harvested produce at safer place.

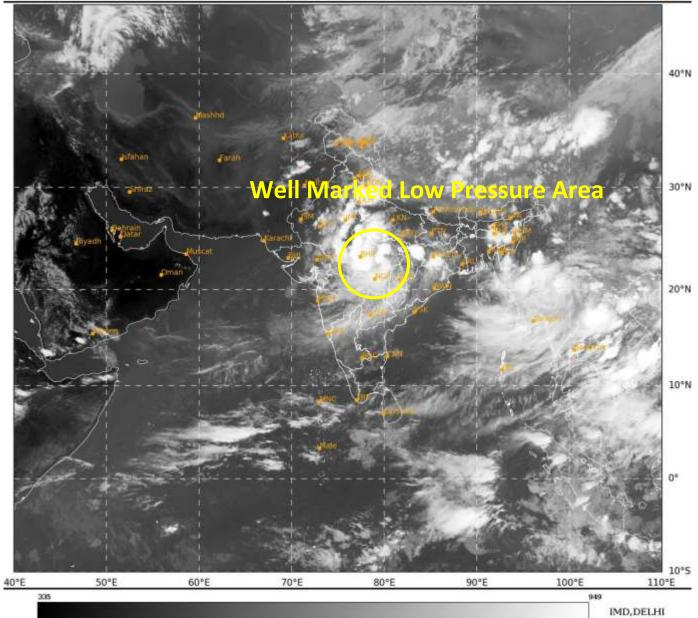
Rainfall recorded during 0830 hrs IST to 1730 hours IST of 10<sup>th</sup> September (in cm) is placed in Annexure-1

The next bulletin will be issued at 1130 hrs IST of 11th September, 2024.

(Ananda Kumar Das) Scientist- F, RSMC, New Delhi

Copy to: CRS, Pune/ACWC Kolkata/ACWC Chennai/CWC Bhubaneswar/CWC Visakhapatnam/ /MC Raipur/MC Ranchi/MC Hyderabad/MC Amaravati/MC Lucknow/MC Bhopal



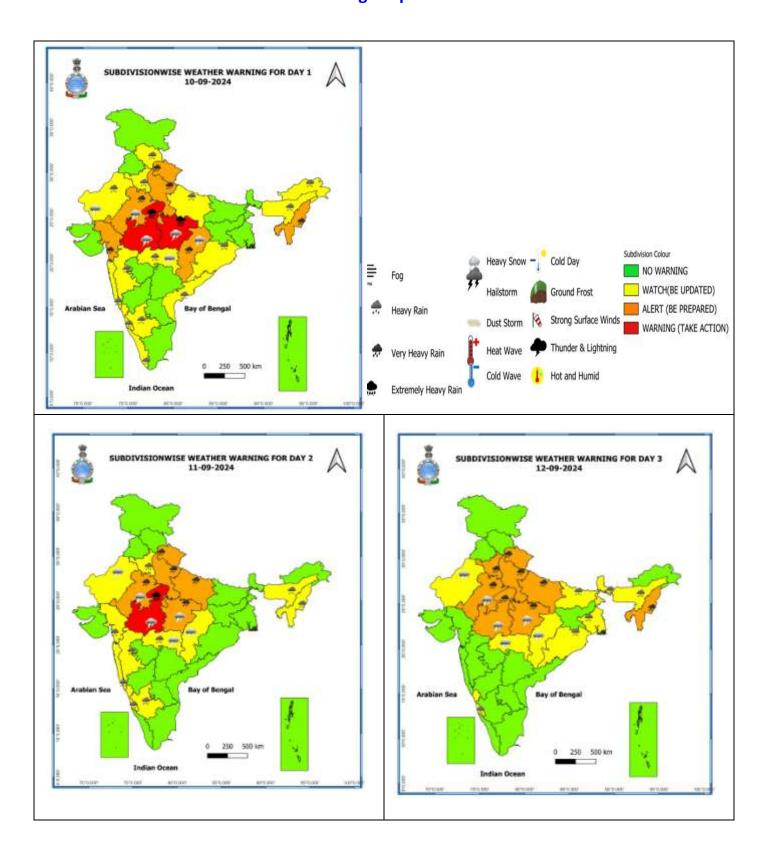


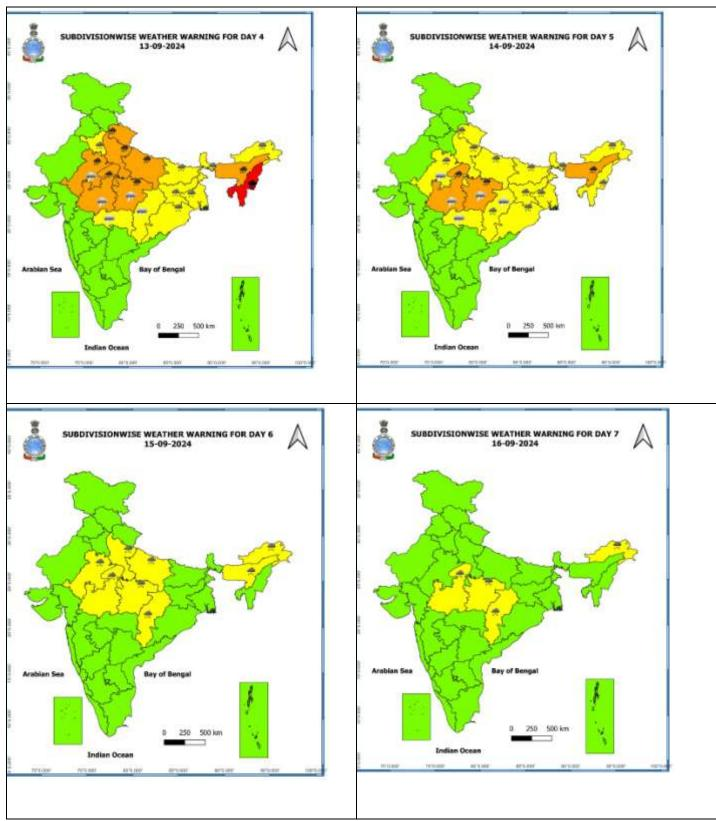


# OBSERVED TRACK OF DEPRESSION OVER BAY OF BENGAL DURING 08<sup>th</sup> TO 10<sup>th</sup> SEPTEMBER, 2024.



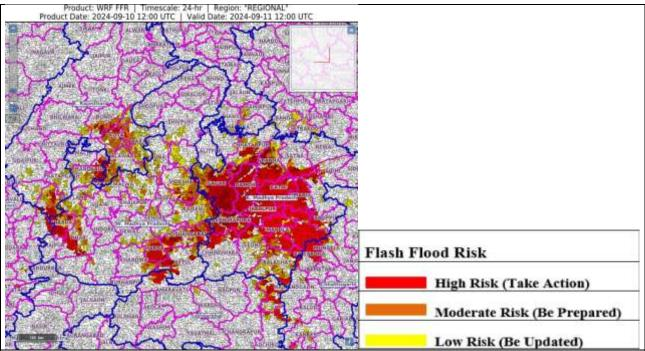
# **Warning Graphics**





- Action may be taken based on **ORANGE** AND **RED** COLOUR warnings.
- Vulnerable regions likely urban and hilly areas action may be initiated for heavy rainfall warning.
- As the lead period increases forecast accuracy decreases.

# Flash Flood Guidance



24 hours Outlook for the Flash Flood Risk (FFR) till 1730 IST of 11-09-2024 :

**Moderate to high flash flood risk** likely over few watersheds & neighbourhoods of following Met Sub-divisions during next 24 hours.

**East Madhya Pradesh -** Anuppur, Balaghat, Chhatarpur, Chhindwara, Damoh, Dindori, Jabalpur, Katni, Mandla, Narshimapura, Niwari, Panna, Rewa, Sagar, Satna, Seoni, Shahdol, Sidhi, Singrauli, Tikamgarh and Umaria districts.

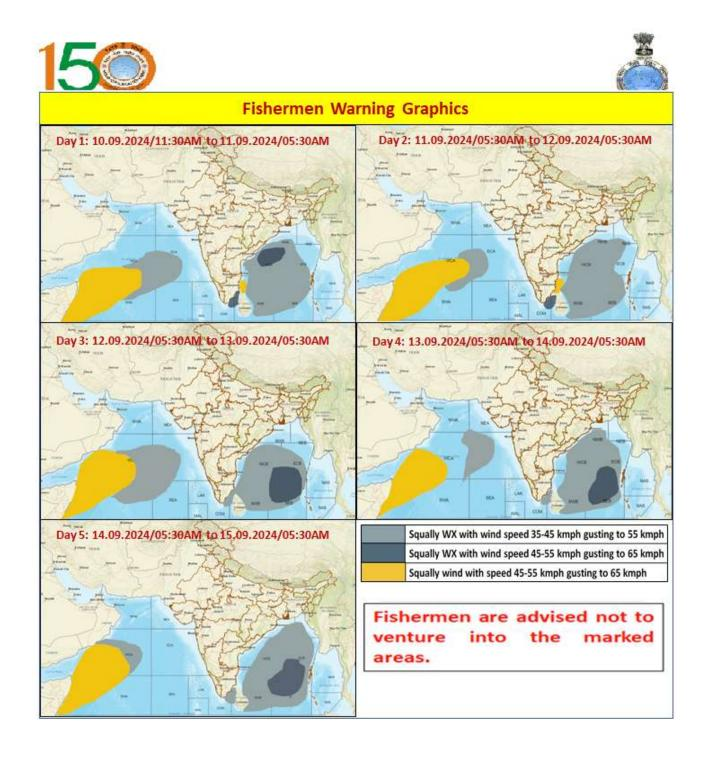
**Low to Moderate flash flood risk** likely over few watersheds & neighbourhoods of following Met Sub-divisions during next 24 hours.

**East Rajasthan -** Banswara, Baran, Bundi, Dungarpur, Pratapgarh, Jhalawar and Kota districts.

Vidarbha - Bhandara, Gadchiroli, Gondiya and Amrawati districts.

**West Madhya Pradesh -** Agar-Malwa, Betul, Bhopal, Burhanpur, Dewas, Dhar, Guna, Harda, Jhabua, Khandwa, Raisen, Rajgarh, Ratlam, Videsha and Hoshangabad districts.

Surface runoff/ Inundation may occur at some fully saturated soils & low-lying areas over area of concern as shown in map due to expected rainfall occurrence in next 24 hours.



### ANNEXURE -I

Significant rainfall recorded from 0830 hrs IST to 1730 hrs IST of today, the10th September, 2024 (cm):

East Madhya Pradesh: Seoni 16, Malanjkhand 8, Mandla 7, Chhindwara 6;

Gujarat State: Surat 9, Navsari 6, Chhotaudepur 6, Patan 3 Ahmadabad 3, Dahod 2;

West Uttar Pradesh: Muzaffarnagar 9, East Rajasthan: Churu 7, Ajmer 4, Mount Abu 3;

Vidarbha: Gondia 3; Kerala: Ayyankunnu, Aralam, and Panniyoor, 3 each; Pinarayi, 2;

Jharkhand: Ranchi 2;