

India Meteorological Department (Ministry of Earth Sciences)

NATIONAL BULLETIN NO.9 (BOB/01/2024)

TIME OF ISSUE: 2100 HOURS IST DATED: 25.05.2024 FROM: INDIA METEOROLOGICAL DEPARTMENT (FAX NO. 24643965/24699216/24623220)

TO: CONTROL ROOM, NDM, MINISTRY OF HOME AFFAIRS (FAX.NO. 23093750)

CONTROL ROOM NDMA (FAX.NO. 26701729)

CABINET SECRETARIAT (FAX.NO.23012284, 23018638)

PS TO HON'BLE MINISTER FOR S & T AND EARTH SCIENCES (FAX NO.23316745)

SECRETARY, MOES (FAX NO. 24629777)

H.Q. (INTEGRATED DEFENCE STAFF AND CDS) (FAX NO. 23005137/23005147)

DIRECTOR GENERAL, DOORDARSHAN (23385843)

DIRECTOR GENERAL, AIR (23421105, 23421219)

PIB MOES (FAX NO. 23389042)

UNI (FAX NO. 23355841)

D.G. NATIONAL DISASTER RESPONSE FORCE (NDRF) (FAX NO. 26105912, 2436 3260)

DIRECTOR, PUNCTUALITY, INDIAN RAILWAYS (FAX NO. 23388503)

CHIEF SECRETARY, ANDAMAN & NICOBAR ISLANDS (FAX NO. 03192-232656)

CHIEF SECRETARY, GOVT. WEST BENGAL (FAX NO. 033-22144328)

CHIEF SECRETARY, GOVT. OF ODISHA (FAX NO. 0674 -2536660)

CHIEF SECRETARY, GOVT. OF ANDHRA PRADESH (FAX NO. 0863-2441029, 08645-246600)

CHIEF SECRETARY, GOVT. OF TAMIL NADU (FAX NO. 044-25672304)

CHIEF SECRETARY, GOVT. OF PUDUCHERRY (FAX NO. 0413-2337575, 2334145)

CHIEF SECRETARY, GOVT. OF TRIPURA (FAX NO. 0381-2414013, 2413200)

CHIEF SECRETARY, GOVT. OF MIZORAM (FAX NO. 0389-2322745, 2320588)

CHIEF SECRETARY, GOVT. OF MANIPUR (FAX NO. 0385-2452629)

CHIEF SECRETARY, GOVT. OF NAGALAND (FAX NO. 0370-2270057)

CHIEF SECRETARY, GOVT. OF ASSAM (FAX NO. 0361-2260900)

CHIEF SECRETARY, GOVT. OF MEGHALAYA (FAX NO. 0364-2225978)

Sub: Deep Depression intensified into a Cyclonic Storm "Remal" (pronounced as "Re-Mal") over North & adjoining Eastcentral Bay of Bengal (Cyclone Warning for West Bengal Coast: Orange Message)

The Deep Depression over Eastcentral Bay of Bengal moved nearly northward with a speed of 12 kmph during past 06 hours, intensified into a **Cyclonic Storm "Remal" (pronounced as "Re-Mal")** and lay centered at 1730 hrs IST of today, the 25th May, 2024 over the North & adjoining Eastcentral Bay of Bengal near latitude 18.8°N and longitude 89.5°E, about 360 km south-southeast of Khepupara (Bangladesh), 350 km south-southeast of Sagar Islands (West Bengal) and 390 km south-southeast of Canning (West Bengal).

It is very likely to continue to move nearly northwards and intensify into a **Severe Cyclonic Storm** by 26th May morning over North Bay of Bengal and **cross Bangladesh and adjoining West Bengal coasts between Sagar Island and Khepupara by 26th May midnight as a Severe Cyclonic Storm with wind speed of 110-120 gusting to 135 kmph.**

Forecast track and intensity are given in the following table:

Date/Time	Position	Maximum sustained surface	Category of cyclonic
(IST)	(Lat. ⁰ N/ long. ⁰ E)	wind speed (Kmph)	disturbance
25.05.24/1730	18.8/89.5	60-70 gusting to 80	Cyclonic Storm
25.05.24/2330	19.4/89.4	75-85 gusting to 95	Cyclonic Storm
26.05.24/0530	20.0/89.4	95-105 gusting to 115	Severe Cyclonic Storm
26.05.24/1130	20.7/89.4	110-120 gusting to 135	Severe Cyclonic Storm
26.05.24/1730	21.4/89.4	110-120 gusting to 135	Severe Cyclonic Storm
27.05.24/0530	22.6/89.6	70-80 gusting to 90	Cyclonic Storm
27.05.24/1730	23.8/90.0	50-60 gusting to 70	Deep Depression
28.05.24/0530	24.9/90.5	30-40 gusting to 50	Depression

Warnings (Graphics Attached):

Heavy Rainfall Warning:

- (a) **West Bengal**: Light to moderate rainfall at most places with **heavy to very heavy** rainfall at a few places is likely over coastal districts of West Bengal and eastern districts of Gangetic West Bengal adjacent to Bangladesh on 26th & 27th with isolated **extremely heavy rainfall** (≥ 20 cm) over these districts on 26th May. The peak rainfall activity is likely during noon of 26th to noon of 27th May.
 - Light to moderate rainfall at most places with **heavy to very heavy rainfall** at isolated places likely over eastern districts of Sub-Himalayan West Bengal on 27th and 28th May.
- (b) **Odisha**: Light to moderate rainfall at most places with isolated **heavy rainfall** likely over North Coastal Odisha on 25th & 26th May.
- (c) **Northeastern States**: Light to moderate rainfall at most places with **heavy to very heavy rainfall** at isolated places is likely over Mizoram, Tripura and South Manipur on 26th and over Assam, Meghalaya, Arunachal Pradesh, Nagaland, Mizoram, Manipur & Tripura on 27th & 28th May. Isolated **extremely heavy rainfall** (≥ 20 cm) is also likely over Assam, Meghalaya on 27th & 28th May, Arunachal Pradesh on 28th May and Mizoram & Tripura on 27th May.
- (d) **Andaman Islands**: Light to moderate rainfall at most places with **heavy rainfall** at isolated places over north Andaman Islands on 25th May.

Wind Warning:

(a) Bay of Bengal:

- ❖ Gale wind speed reaching 60-70 kmph gusting to 80 kmph is likely to prevail over central Bay of Bengal till morning of 26th May and decrease thereafter becoming Squally wind speed reaching 50-60 kmph gusting to 70 kmph till morning of 27th May.
- ❖ Gale wind speed reaching 60-70 kmph gusting to 80 kmph prevailing over North Bay of Bengal is likely to increase becoming 95-105 kmph gusting to 115 kmph from early morning and 110-120 kmph gusting to 135 kmph from noon till midnight of 26th May. It is likely decrease thereafter becoming 70-80 kmph gusting to 90 kmph by morning on 27th May and squally wind speed reaching 45-55 kmph gusting to 65 kmph by evening of 27th May.
- (b) Along & off Bangladesh and West Bengal coasts:
- ❖ Squally wind speed reaching 40-50 kmph gusting to 60 kmph is likely to prevail along & off Bangladesh and West Bengal & adjoining North Odisha coasts from tonight. It is likely to increase becoming gale wind speed reaching 60-70 kmph gusting to 80 kmph from morning of 26th May and 100-120 kmph gusting to 135 kmph along & off Bangladesh and adjoining West Bengal coasts from evening of 26th May till early morning of 27th May. It is likely decrease thereafter to become 60-70 kmph gusting to 80 kmph by afternoon and squally wind 50-60 kmph gusting to 70 kmph by night of 27th May.
 - ❖ Squally wind speed reaching 40-50 kmph gusting to 60 kmph is likely to commence over Howrah, Hoogly, Kolkata and East Medinipur districts from evening of 26th May. It will increase gradually becoming **Gale wind speed reaching 70-80 kmph gusting to 90 kmph** over these districts during night of 26th May except East Medinipur where the wind speed may reach up to 60-70 kmph gusting to 80 kmph during the same period.
- (c) Along & off Odisha coasts:
 - **Squally wind speed reaching 40-50 kmph gusting to 60 kmph** is likely to prevail till 27th May morning
- (d) South Bay of Bengal, Andaman Islands and Andaman Sea:
 - **Squally wind speed reaching 40-50 kmph gusting to 60 kmph** is likely over Andaman Islands and North Andaman Sea during next 12 hours.
- (e) Northeastern States:
 - **Squally wind speed reaching 50-60 kmph gusting to 70 kmph** is likely over Mizoram Tripura & south Manipur on 26th &27th May and **40-50 kmph gusting to 60 kmph** is likely over South Assam and Meghalaya on 27th May.

Storm surge warning:

Storm surge of about 1 meter height above astronomical tide is likely to inundate low lying areas of coastal West Bengal and 3-4 m above astronomical tide likely to inundate low lying areas of coastal Bangladesh around the time of landfall.

Sea condition warning:

(a) Central and North Bay of Bengal:

Very rough to high sea condition is likely to prevail over central Bay of Bengal on 25th May & 26th May and High to Very High over North Bay of Bengal from 25th evening till 27th May morning.

(b) Along & off Bangladesh and West Bengal coasts

Rough to very rough sea condition is prevailing along & off Bangladesh and West Bengal coasts. It would become high to very high along & off Bangladesh and West Bengal coasts from 26th morning onwards till 27th May morning.

(c) Along &off North Odisha coast:

Rough to very rough sea condition is likely along & off North Odisha coast till 27th May morning.

(d) Along & off Andaman Islands:

Rough to very rough sea condition is likely over Andaman Islands and North Andaman Sea during next 12 hours.

Damage Expected over South & North 24 Parganas, Howrah, Hoogly, Kolkata & adjoining East Medinipur districts of west Bengal:

- ➤ Major damage to thatched houses/ huts. Possibilities of damage to vulnerable structure.
- Unattached metal sheets may fly.
- ➤ Breaking of tree branches, uprooting of trees. Major damage to banana and papaya trees. Dead limbs may blow off from trees.
- ➤ Damage to power and communication lines due to breaking of branches and uprooting of trees.
- Damage to Kutcha and minor damage to Pucca roads due to heavy rain.
- > Damage to paddy crops, horticultural crops and orchards.
- ➤ Inundation of low-lying areas and localized flooding
- ➤ Occasional reduction in visibility due to heavy rainfall.
- ➤ Disruption of traffic due to water logging and squally winds

Action Suggested for South & North 24 Parganas, Howrah, Hoogly, Kolkata & adjoining East Medinipur districts of West Bengal:

- > Total suspension of fishing operations.
- > Surface transport and shipping operations need to be regulated
- > Onshore & Offshore operation need to be regulated as per guidelines
- > Coastal hutment dwellers to move to safer places.
- People in affected areas to remain indoors.
- Avoid going to areas that face the water logging problems often.
- ➤ Avoid staying in vulnerable structure.

Fishermen Warning (graphics attached):


Fishermen are advised not to venture into south Bay of Bengal and Andaman Sea till 27th May, central Bay of Bengal till 26th May and North Bay of Bengal from 25th May till 27th May. Fishermen out at sea are advised to return to the coast.

The system is under continuous surveillance and the next message will be issued at 2330 hours IST of today, the 25th May, 2024.

(Ananda Kumar Das)

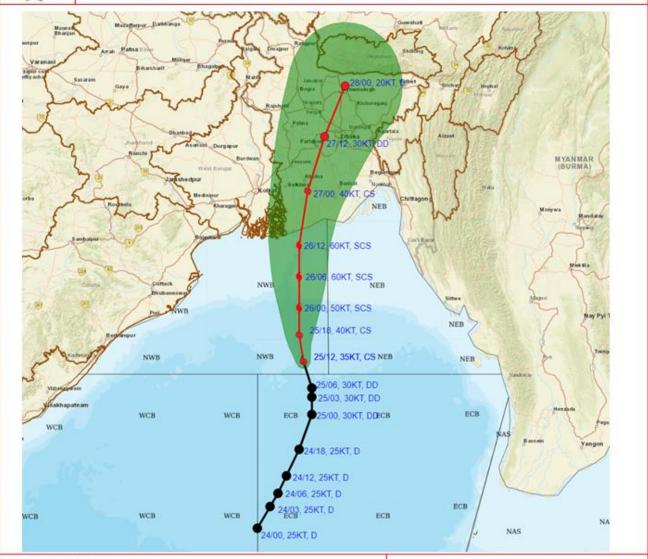
Scientist F, Cyclone Warning Division, New Delhi

Copy to: ACWC Kolkata/ ACWC Chennai/ CWC Bhubaneswar/CWC Visakhapatnam/MO Port Blair/RMC Guwahati





FORECAST TRACK ALONGWITH CONE OF UNCERTAINITY IN ASSOCIATION WITH CYCLONIC STORM 'REMAL' OVER NORTH AND ADJOINING EASTCENTRAL BAY OF BENGAL BASED ON 1200 UTC (1730 IST) OF 25TH MAY 2024.



DATE/TIME IN UTC IST=UTC + 0530

L: LOW PRESSURE AREA

WML: WELL MARKED LOW PRESSURE AREA

D: DEPRESSION (17-27 KT)

DD: DEEP DEPRESSION (28-33 KT)
CS: CYCLONIC STORM (34-47 KT)
SCS: SEVERE CYCLONIC STORM (48-63KT)

SCS: SEVERE CYCLONIC STORM (48-63KT)
VSCS: VERY SEVERE CYCLONIC STORM (64-89 KT)

ESCS: EXTREMELY SEVERE CYCLONIC STORM (90-119 KT)

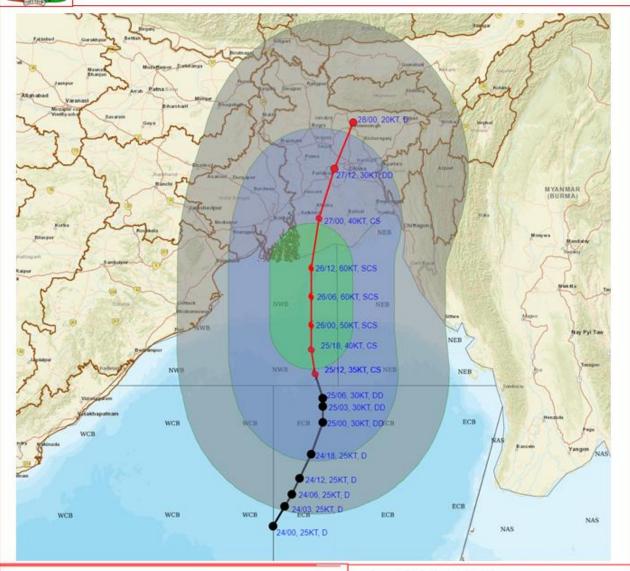
SuCS: SUPER CYCLONIC STORM € 120 KT)

•	LESS THAN 34 KT
6	34.47 KT
9	≥ 48 KT
	OBSERVED TRACK
	FORECAST TRACK
	CONE OF UNCERTAINTY

Forecast	DISTANCE (KM) AND DIRECTION FROM STATIONS			
Date and Time (UTC)	Canning	Khepupara	SAGAR ISLAND	
25.05.24/1200	390, SSE	360, SSW	350, SSE	
26.05.24/1200	130, SE	110, SW	150, E	
27.05.24/1200	230, NE	210, N	320, NE	



FORECAST TRACK ALONGWITH QUADRANT WIND DISTRIBUTION IN ASSOCIATION WITH CYCLONIC STORM 'REMAL' OVER NORTH AND ADJOINING EASTCENTRAL BAY OF BENGAL BASED ON 1200 UTC (1730 IST) OF 25TH MAY 2024.



DATE/TIME IN UTC IST=UTC + 0530

L: LOW PRESSURE AREA

WML: WELL MARKED LOW PRESSURE AREA

D: DEPRESSION (17-27 KT) DD: DEEP DEPRESSION (28-33 KT) CS: CYCLONIC STORM (34-47 KT)

SCS: SEVERE CYCLONIC STORM (48-63KT)

VSCS: VERY SEVERE CYCLONIC STORM (64-89 KT)

ESCS: EXTREMELY SEVERE CYCLONIC STORM (90-119 KT)

Sucs: Super cyclonic storm № 120 kt)

LESS THAN 34 KT

9 34-47 KT

≥ 48 KT

OBSERVED TRACK FORECAST TRACK

CONE OF UNCERTAINTY
AREA OF MAXIMUM SUSTAINED WIND SPEED:

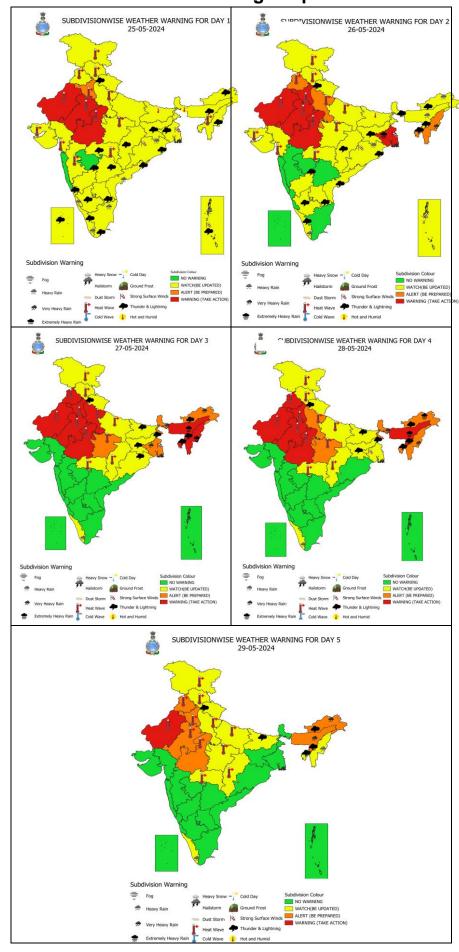
28-33 KT (52-61 KMPH)

34-49 KT (62-91 KMPH) 50-63 KT (92-117 KMPH)

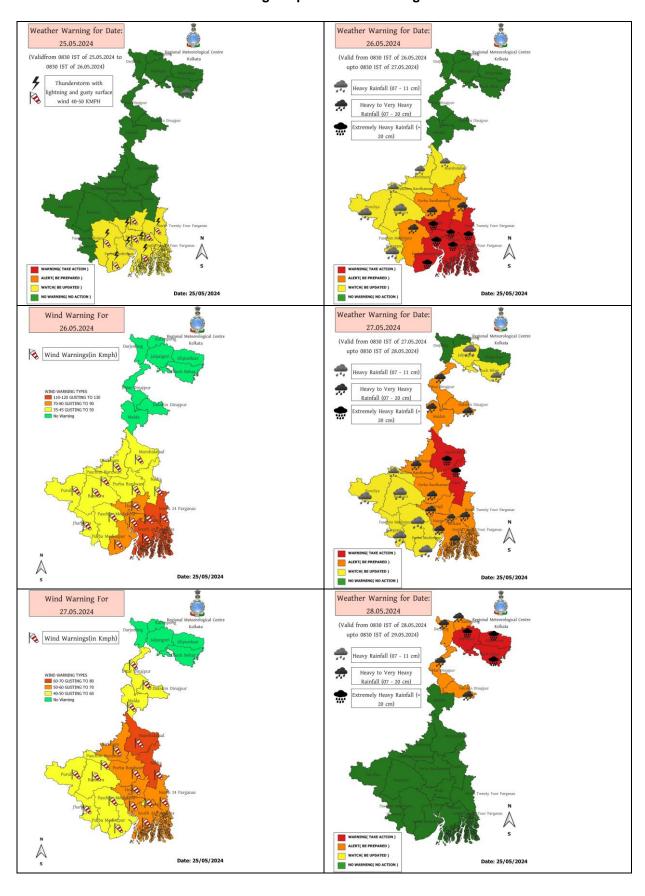
____ ≥ 64 KT (≥118 KMPH)

IMPACT OVER THE SEA				
MSW (knot/kmph)	Impact	Action		
28-33 (52-61)	Very rough seas	Total suspension of fishing operations		
34-49 (62-91)	High to very high seas	Total suspension of fishing operations		
50-63 (92-117)	Very high seas	Total suspension of fishing operations		
≥ 64 (≥118)	Phenomenal	Total suspension of fishing operations		

All India Warning Graphics



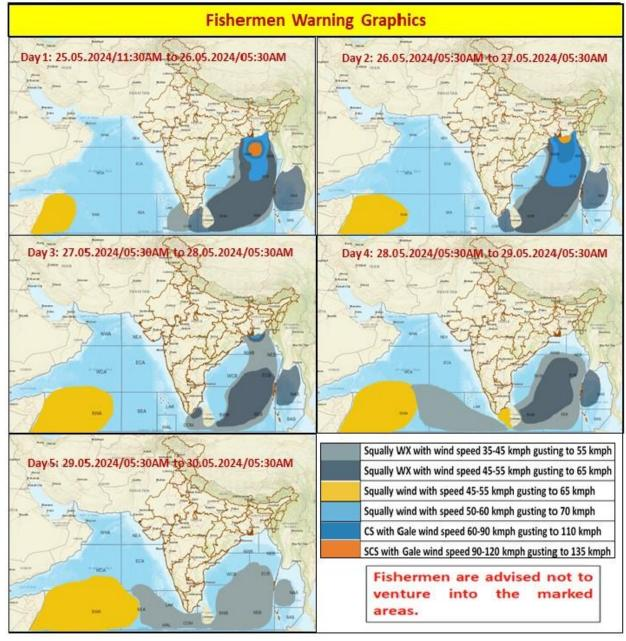
Warning Graphics of West Bengal



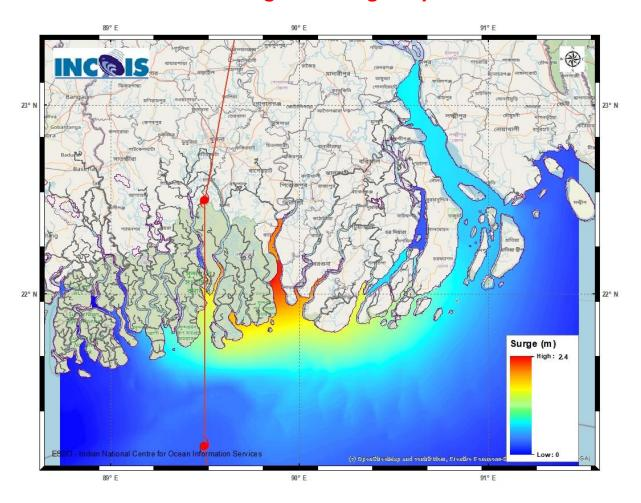
Fishermen Warning Graphics







Storm Surge Warning Graphics



WIND AND FLOOD HAZARD MAPS FOR WEST BENGAL

