

India Meteorological Department

#### (Ministry of Earth Sciences)

### NATIONAL BULLETIN NO.: 21 (BOB/04/2024)

TIME OF ISSUE: 1450 HOURS IST

DATED: 12.09.2024

FROM: INDIA METEOROLOGICAL DEPARTMENT (FAX NO. 24643965/24699216/24623220)

TO: CONTROL ROOM, NDM, MINISTRY OF HOME AFFAIRS (FAX.NO. 23093750) CONTROL ROOM NDMA (FAX.NO. 26701729)

CABINET SECRETARIAT (FAX.NO.23012284, 23018638)

PS TO HON'BLE MINISTER FOR S & T AND EARTH SCIENCES (FAX NO.23316745) SECRETARY, MOES (FAX NO. 24629777)

H.Q. (INTEGRATED DEFENCE STAFF AND CDS) (FAX NO. 23005137/23005147) DIRECTOR GENERAL, DOORDARSHAN (23385843)

DIRECTOR GENERAL, AIR (23421105, 23421219)

PIB MOES (FAX NO. 23389042)

UNI (FAX NO. 23355841)

D.G. NATIONAL DISASTER RESPONSE FORCE (NDRF) (FAX NO. 26105912, 2436 3260)

DIRECTOR, PUNCTUALITY, INDIAN RAILWAYS (FAX NO. 23388503)

CHIEF SECRETARY, HARYANA (FAX NO. 0172-2740317)

CHIEF SECRETARY, UTTARAKHAND (FAX NO. 0135-2712500)

CHIEF SECRETARY, DELHI (FAX NO. 011-23392102)

CHIEF SECRETARY, JHARKHAND (FAX NO. 0651-2400255)

CHIEF SECRETARY, MADHYA PRADESH (FAX NO. 0755-2441076)

CHIEF SECRETARY, MAHARASHTRA (FAX NO. 022-22028594)

CHIEF SECRETARY, UTTAR PRADESH (FAX NO. 52222-39283)

CHIEF SECRETARY, RAJASTHAN (FAX NO. 0141-2227114)

### Sub: Depression over Southwest Uttar Pradesh and neighbourhood

The depression over Southwest Uttar Pradesh and neighbourhood moved northnortheastwards with a speed of 13 kmph during past 6 hours and lay centred at 1130 hours IST of today, the 12<sup>th</sup> September over the same region near latitude 27.3°N and longitude 78.7°E, about 70 km east-northeast of Agra (Uttar Pradesh), 90 km southeast of Aligarh (Uttar Pradesh), 130 km north-northeast of Gwalior (Madhya Pradesh), and 140 km southsouthwest of Bareilly (Uttar Pradesh).

It is likely to move north-northeastwards and maintain its intensity today, the 12<sup>th</sup> September and weaken gradually thereafter from tomorrow, the 13<sup>th</sup> September.

The system is under continuous surveillance of Doppler Weather Radars at Delhi and Lucknow.

### Warnings:

(i) Rainfall warning

**Uttarakhand:** Light to moderate rainfall at most places is very likely with **heavy to very heavy rainfall** at a few places and **extremely heavy rainfall** at isolated places on  $12^{\text{th}}$  &  $13^{\text{th}}$ ; **heavy rainfall** at isolated places on 14th September.

West Uttar Pradesh: Light to moderate rainfall at most places is very likely with heavy to very heavy rainfall at a few places and extremely heavy rainfall at isolated places on 12<sup>th</sup> heavy to very heavy rainfall at isolated places on 13<sup>th</sup> and heavy rainfall at a few places on 14<sup>th</sup> September.

**East Uttar Pradesh:** Light to moderate rainfall at many places is very likely with **heavy** rainfall at a few places on 12<sup>th</sup> and at isolated places on 13<sup>th</sup> &14<sup>th</sup> September.

**West Madhya Pradesh:** Light to moderate rainfall at many places is very likely with **heavy** to very heavy rainfall at a few places over northwest Madhya Pradesh on  $12^{th}$ ; heavy rainfall at isolated places on  $13^{th}$  &  $14^{th}$  September.

**East Madhya Pradesh:** Light to moderate rainfall at most places is very likely with **heavy** rainfall at few places over northeast Madhya Pradesh on 12<sup>th</sup> and heavy rainfall at isolated places on 13<sup>th</sup> and 14<sup>th</sup> September.

**East Rajasthan:** Light to moderate rainfall at many places is very likely with heavy to very heavy rainfall at a isolated places over northeast Rajasthan on 12<sup>th</sup> and heavy rainfall at isolated places on 14<sup>th</sup> September.

Haryana: Light to moderate rainfall at most places is very likely with heavy to very heavy rainfall at a few places over south Haryana on 12th and heavy rainfall at isolated places on 13th & 14th September.

### (ii) Flash Flood Guidance: (Graphics Attached) 24 hours Outlook for the Flash Flood Risk (FFR) till 0530 IST of 13-09-2024 :

Moderate to High flash flood risk likely over few watersheds & neighbourhoods of West

**Uttarakhand** – Pauri Garwal, Tehri Garwal, Dehradun, Uttarkashi, Rudraprayag, Bageshwar, Almora, Nainital, Champawat, Chamoli and Pithoragarh districts

Himachal Pradesh – Simla, Sirmour, Kullu and Kinnaur districts

**Uttar Pradesh –** Moradabad, Rampur, Bareily, Philiphit, Jyotibaphule Nagar, Sambhal, Badaun, Bulandsahar, Aligarh, Kanshiram Nagar, Mahamayanagar, Etah, Auraiya, Etah, Shahjahanpur, Firozabad, Mainpuri, Etawah, Auraiya, Hamirpur, Jalaun, Jhansi, Kannauj, Kanpur Dehat, Hardoi, Keeri, Sitapur, Lacknow, Unnao, Raibareli, and Barabanki districts.

East Madhya Pradesh - Chhatarpur, Damoh and Sagar districts.

**West Madhya Pradesh** – Agarmalwa, Ashoknagar, Bhind, Bhopal, Datia, Guna, Morena, Rajgarh, Sheopur, Shivpuri, Raisen, and Videsha districts.

**East Rajasthan –** Kota, Baraj, Jhalawar, Pratapgarh, Alwar, Dausa, Bundi, Karauli and Bharatpur districts.

### (iii) Wind warning:

Strong wind speed reaching 35-45 kmph gusting to 55 kmph is likely to prevail over southwest Uttar Pradesh adjoining areas of Northwest Madhya Pradesh, northeast Rajasthan and south Haryana during next 24 hours.

# (iv) Impact Expected (Uttarakhand, Uttar Pradesh, North Madhya Pradesh, Haryana, and Northeast Rajasthan due to heavy rainfall)

- ✓ Localized Flooding of roads, water logging in low lying areas and closure of underpasses mainly in urban areas of the above region.
- ✓ Occasional reduction in visibility due to heavy rainfall.
- Disruption of traffic in major cities and roadways due to water logging in roads leading to increased travel time.
- ✓ Minor damage to kutcha roads.
- ✓ Possibilities of damage to vulnerable structure.
- ✓ Localized Landslides/Mudslides/landslips/mud slips/land sinks/mud sinks.
- ✓ Damage to horticulture and standing crops in some areas due to inundation and wind.
- It may lead to riverine flooding in some river catchments (for riverine flooding please visit Web page of CWC)
- (v) Action Suggested (Uttarakhand, Uttar Pradesh, North Madhya Pradesh, Haryana, and Northeast Rajasthan)
- ✓ Judicious regulation of surface transports including railways and roadways.
- ✓ Check for traffic congestion on your route before leaving for your destination.
- $\checkmark$  Follow any traffic advisories that are issued in this regard.
- $\checkmark$  Avoid going to areas that face the water logging problems often.
- ✓ Avoid staying in vulnerable structure.

### (vi) Agromet advisories for Heavy Rainfall likely over various parts of the country

- ✓ Provide mechanical support to horticultural crops & staking to vegetables.
- ✓ Keep the harvested produce at safer place.

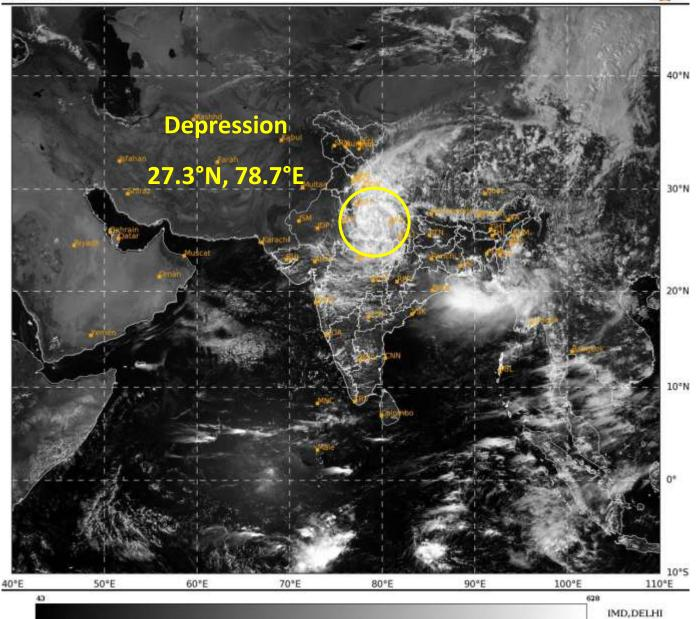
# Significant amount of rainfall recorded from 0830 hrs IST of 11.09.2024 to 0830 hrs IST of 12.09.2024 (cm) is given in Annexure –I.

The next bulletin will be issued at 2030 hrs IST of today, the 12<sup>th</sup> September, 2024.

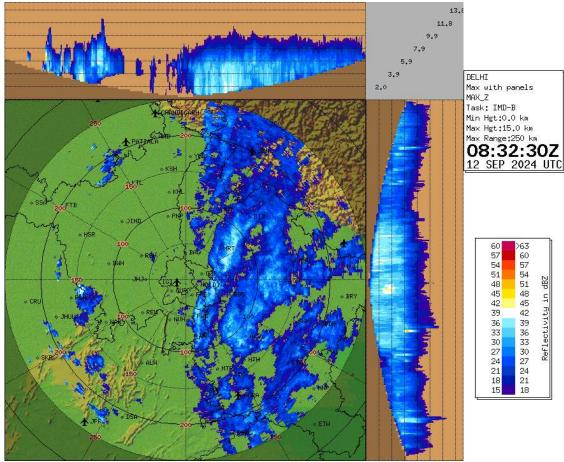
#### (Dr. Ananda Kumar Das) Scientist- E, RSMC, New Delhi

Copy to: CRS, Pune/RMC Delhi /RMC Nagpur/MC Lucknow/MC Bhopal/MC Chandigarh/MC Dehradun/ MC Jaipur/MC Shimla

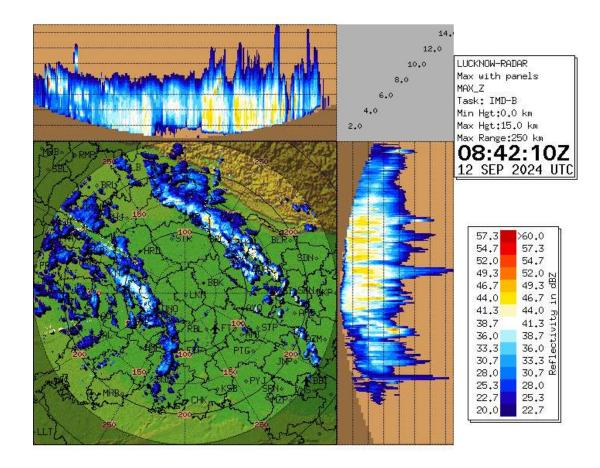
SAT : INSAT-3DR IMG Visible Count 0.65 um L1C Mercator 12-09-2024/(0745 to 0812) GMT 12-09-2024/(1315 to 1342) IST

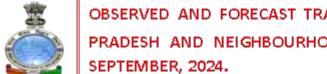


### Doppler Weather Radar at Delhi (Max\_Z)

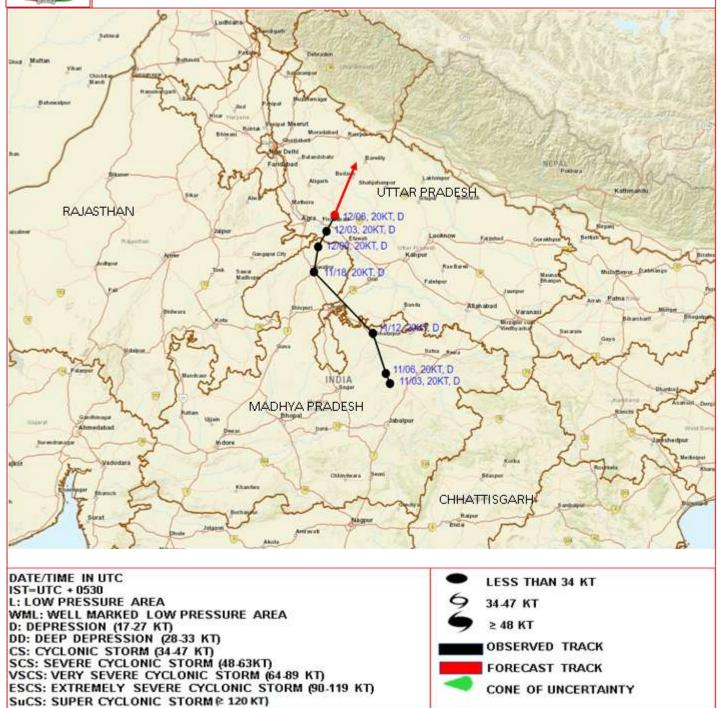


Doppler Weather Radar at Lucknow (Max\_Z)

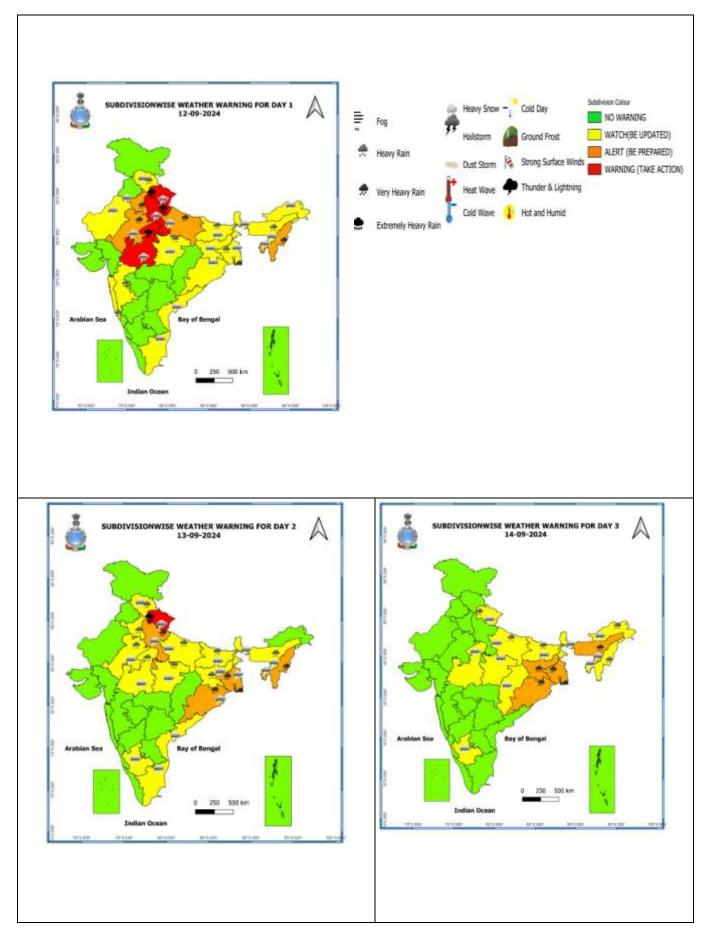


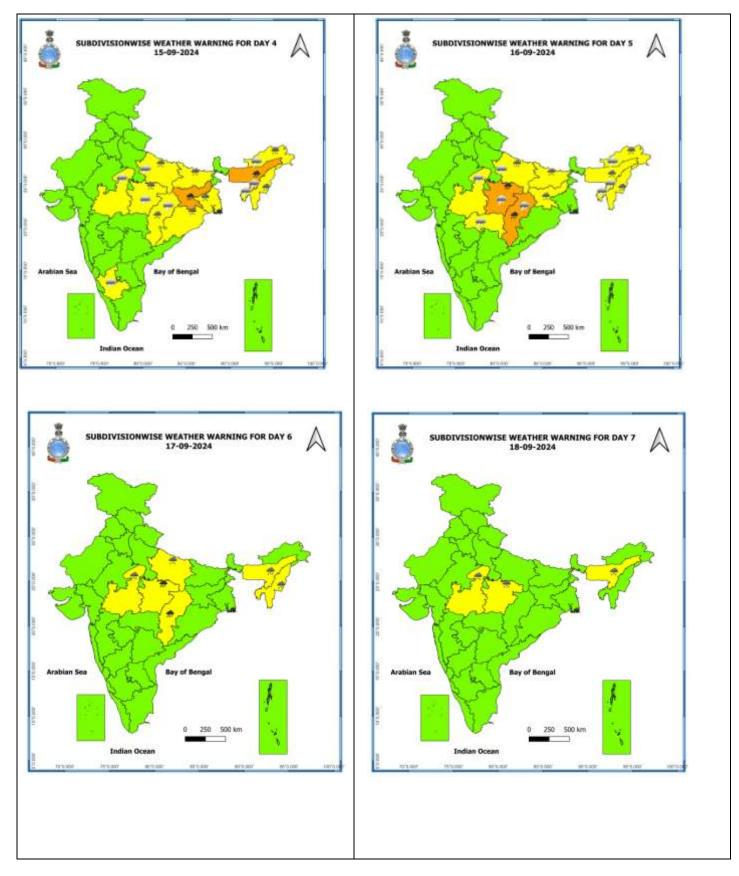


OBSERVED AND FORECAST TRACK OF DEPRESSION OVER SOUTHWEST UTTAR PRADESH AND NEIGHBOURHOOD BASED ON 0600 UTC (1130 IST) OF 12



### **Warning Graphics**





- Action may be taken based on ORANGE AND RED COLOUR warnings.
- Vulnerable regions likely urban and hilly areas action may be initiated for heavy rainfall warning.
- As the lead period increases forecast accuracy decreases

### **Flash Flood Guidance**

### 24 hours Outlook for the Flash Flood Risk (FFR) till 0530 IST of 13-09-2024 :

Moderate to High flash flood risk likely over few watersheds & neighbourhoods of West

**Uttarakhand –** Pauri Garwal, Tehri Garwal, Dehradun, Uttarkashi, Rudraprayag, Bageshwar, Almora, Nainital, Champawat, Chamoli and Pithoragarh districts

**Himachal Pradesh** – Simla, Sirmour, Kullu and Kinnaur districts


Uttar Pradesh – Moradabad, Rampur, Bareily, Philiphit, Jyotibaphule Nagar, Sambhal, Badaun, Bulandsahar, Aligarh, Kanshiram Nagar, Mahamayanagar, Etah, Auraiya, Etah, Shahjahanpur, Firozabad, Mainpuri, Etawah, Auraiya, Hamirpur, Jalaun, Jhansi, Kannauj, Kanpur Dehat, Hardoi, Keeri, Sitapur, Lacknow, Unnao, Raibareli, and Barabanki districts.

**East Madhya Pradesh -** Chhatarpur, Damoh and Sagar districts.

West Madhya Pradesh – Agarmalwa, Ashoknagar, Bhind, Bhopal, Datia, Guna, Morena, Rajgarh, Sheopur, Shivpuri, Raisen, and Videsha districts.

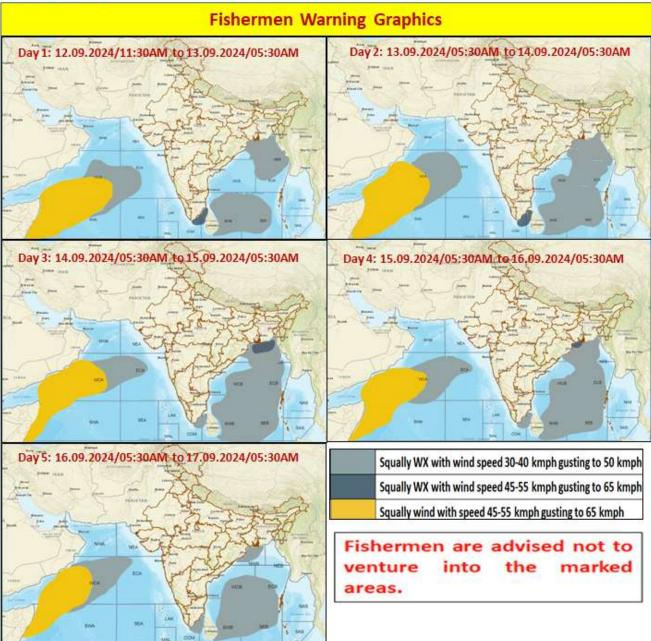
**East Rajasthan** – Kota, Baraj, Jhalawar, Pratapgarh, Alwar, Dausa, Bundi, Karauli and Bharatpur districts.

Surface runoff/ Inundation may occur at some fully saturated soils & low-lying areas over AoC as shown in map due to expected rainfall occurrence in next 24 hours.









## Significant rainfall recorded from 0830 hrs IST of yesterday, the 11<sup>th</sup> September to 0830 hrs IST of today, the12<sup>th</sup> September, 2024 (cm):

West Madhya Pradesh: Biaora (Rajgarh) 36, Gohad (Bhind) 22, Karera (Shivpuri) 22, Narwar (Shivpuri) 21, Rajgarh (Rajgarh) 21, Gwalior (Gwalior) 20, Mau (Bhind) 20, Bhander (Datia) 19, Sabalgarh (Morena) 19, Datia-aws (Datia) 19, Dabra (Gwalior) 18, Ater (Bhind) 17, Ambah (Morena) 17, Porsa (Morena) 17, Ghatigaon (Gwalior) 17, Bhitarwar (Gwalior) 17, Mihona (Bhind) 16, Mehgaon (Bhind) 16, Lahar (Bhind) 16, Chinor (Gwalior) 15, Gormi (Bhind) 15, Bhind-aws (Bhind) 15, Badoda (Sheopur) 15, Alipur(jaura) (Morena) 14, Morena-aws (Morena) 12, Narsingarh (Rajgarh) 12, Pachmarhi (Narmadapuram) 12, Roan (Bhind) 12, Badarwas (Shivpuri) 11, Shivpuri (Shivpuri) 11, Vijaypur (adp) (Sheopur) 10, Pichhore (Shivpuri) 10, Seodha(seondha) (Datia) 9, Shamshabad (Vidisha) 9, Khaniyadana (Shivpuri) 9, Indergarh (Datia) 9, Bamori (Guna) 9, Kailaras (Morena) 9, Navibagh Aet (Bhopal) 8, Kolaras (Shivpuri) 8, Ashoknagar-aws (Ashoknagar) 8, Bairad (Shivpuri) 7, Sheopur-aws (Sheopur) 7,

West Uttar Pradesh: Agra (cwc) (Agra) 29, Jalesar (Etah) 23, Sadabad (Hathras) 23, Sikandra Rao (Hathras) 20, Hathras (Hathras) 19, Tundla (Firozabad) 17, Khairagarh (Agra) 17, Kasganj (Kasganj) 17, Sahawar (Kasganj) 17, Tahrauli (Jhansi) 15, Jhansi (Jhansi) 14, Fatehabad (Agra) 13, Etawah (cwc) (Etawah) 12, Sasani (Hathras) 12, Sahaswan (Badaun) 12, Vrindavan (Mathura) 12, Talbehat (Lalitpur) 11, Moth (Jhansi) 11, Narora (Bulandshahar) 11, Etah (Etah) 11, Jasrana (Firozabad) 11, Aligarh (Aligarh) 11, Karhal (Mainpuri) 10, Etmadpur (Agra) 10, Bah (Agra) 9, Auraiya (cwc) (Auraiya) 9, Gunnaur (Sambhal) 9, Madawara (Lalitpur) 9, Mainpuri (Mainpuri) 9, Shikohabad (Firozabad) 8, Kurawali (Mainpuri) 8, Mauranipur (Jhansi) 8, Kalpi Tehsil (Jalaun) 8, Kalpi Cwc (Jalaun) 8, Moradabad Cwc (Moradabad) 8, Moradabad Obsy (Moradabad) 8, Bareilly Pbo (Bareilly) 8, Pali (Lalitpur) 7, Moradabad (Moradabad) 7, Kasba Tanda (Rampur) 7, Aliganj (Etah) 7, Etawah Obsy (Etawah) 7, Ghiror (Mainpuri) 7,

★ East Rajasthan: Rajakhera (Dholpur) 24, Dholpur Tehsil Sr (Dholpur) 19, Sawaimadhopur Tesil Sr (Sawai Madhopur) 16, Aklera (Jhalawar) 13, Sapau Sr (Dholpur) 11, Bari (Dholpur) 11, Shahabad (Baran) 11, Manohar Thana (Jhalawar) 10, Baseri Sr (Dholpur) 10, Bharatpur Tehsil Sr (Bharatpur) 10, Rupbas (Bharatpur) 9, Pipalda Sr (Kota) 9, Kathumer (Alwar) 8, Sarmathura Sr (Dholpur) 8, Kumher Sr (Bharatpur) 8, Khandar Sr (Sawai Madhopur) 8, Beir Sr (Bharatpur) 8, Deeg Sr (Bharatpur) 8, Lalsot (Dausa) 7, Nagar Sr (Bharatpur) 7, Nadbai (Bharatpur) 7, Bayana (Bharatpur) 7, Karauli (Karauli) 7, Baran (Baran) 7, Atru Sr (Baran) 7, Dhariabad (Pratapgarh) 7,

★ East Madhya Pradesh: Prithvipur (Niwari) 23, Orchha (Niwari) 15, Niwari (distNiwari) 12, Chahtarpur-aws (Chhatarpur) 12, Nowgong (Chhatarpur) 11, Mohangarh (Tikamgarh) 10, Lidhora (Tikamgarh) 9, Rajnagar (Chhatarpur) 8, Patera (Damoh) 7, Banda (Sagar) 7, Lavkushnagar (Chhatarpur) 7,

Uttarakhand: Banbasa (CHAMPAWAT): 12, Champawat (CHAMPAWAT):9, Pantnagar (UDHAMSINGH NAGAR): 8, Lohaghat (CHAMPAWAT): 8, Haldwani (NAINITAL): 7,

**East Uttar Pradesh:** Itwa (Siddharth Nagar) 11, Bhanpur (Basti) 7,