





# REGIONAL SPECIALISED METEOROLOGICAL CENTRE-TROPICAL CYCLONES, NEW DELHI TROPICAL WEATHER OUTLOOK

**DEMS-RSMC TROPICAL CYCLONES NEW DELHI DATED 24.05.2024** 

SPECIAL TROPICAL WEATHER OUTLOOK FOR NORTH INDIAN OCEAN (THE BAY OF BENGAL AND THE ARABIAN SEA) VALID FOR NEXT 168 HOURS ISSUED AT 1600 UTC OF 24.05.2024 BASED ON 1200 UTC OF 24.05.2024.

#### **BAY OF BENGAL:**

THE DEPRESSION OVER EASTCENTRAL BAY OF BENGAL MOVED NORTH-NORTHEASTWARDS WITH A SPEED OF 8 KMPH DURING PAST 06 HOURS AND LAY CENTERED AT 1200 UTC OF TODAY, THE 24TH MAY, 2024 OVER EASTCENTRAL BAY OF BENGAL NEAR LATITUDE 16.2°N AND LONGITUDE 89.1°E, ABOUT 650 KM SOUTH OF KHEPUPARA (41984, BANGLADESH), ABOUT 620 KM SOUTH-SOUTHEAST OF SAGAR ISLANDS (42731, WEST BENGAL) AND 670 KM SOUTH OF CANNING (42812, WEST BENGAL).

IT IS VERY LIKELY TO CONTINUE TO MOVE NORTH-NORTHEASTWARDS AND INTENSIFY INTO A CYCLONIC STORM OVER EASTCENTRAL BAY OF BENGAL BY 25TH MAY 0000 UTC. SUBSEQUENTLY, IT WOULD MOVE NEARLY NORTHWARDS, INTENSIFY INTO A SEVERE CYCLONIC STORM BY 25TH 1800 UTC. CONTINUING TO MOVE NEARLY NORTHWARDS, IT IS VERY LIKELY TO CROSS BANGLADESH AND ADJOINING WEST BENGAL COASTS BETWEEN SAGAR ISLAND AND KHEPUPARA BY 26TH MAY 1800 UTC AS A SEVERE CYCLONIC STORM WITH WIND SPEED OF 110-120 GUSTING TO 135 KMPH.

FORECAST TRACK AND INTENSITY ARE GIVEN IN THE FOLLOWING TABLE:

Date/Time	Position	Maximum sustained surface	Category of cyclonic
(UTC)	(Lat. <sup>0</sup> N/ long. <sup>0</sup> E)	wind speed (Kmph)	disturbance
24.05.24/1200	16.2/89.1	45-55 GUSTING TO 65	DEPRESSION
25.05.24/0000	17.1/89.4	60-70 GUSTING TO 80	CYCLONIC STORM
25.05.24/1200	18.1/89.6	80-90 GUSTING TO 100	CYCLONIC STORM
26.05.24/0000	19.6/89.6	100-110 GUSTING TO 120	CYCLONIC STORM
26.05.24/1200	21.1/89.5	110-120 GUSTING TO 135	SEVERE CYCLONIC STORM
27.05.24/0000	22.4/89.5	80-90 GUSTING TO 100	CYCLONIC STORM
27.05.24/1200	23.5/89.7	50-60 GUSTING TO 70	DEEP DEPRESSION
28.05.24/0000	24.6/90.1	40-50 GUSTING 60	DEPRESSION
28.05.24/1200	25.7/90.5	35-45 GUSTING TO 55	DEPRESSION

AS PER INSAT-3D IMAGERY, THE CONVECTION HAS FURTHER ORGANISED. INTENSITY OF THE SYSTEM IS T1.5. ASSOCIATED SCATTERED TO BROKEN LOW AND MEDIUM CLOUDS WITH EMBEDDED INTENSE TO VERY INTENSE CONVECTION LAY OVER CENTRAL & SOUTH BAY OF BENGAL AND ANDAMAN SEA GULF OF MARTABAN & TENASSERIM COAST (MINIMUM CLOUD TOP TEMPERATURE -93°C). SCATTERED LOW AND MEDIUM CLOUDS WITH EMBEDDED INTENSE MODERATE TO INTENSE CONVECTION OVER NORTH BAY OF BENGAL. AS PER MULTISATELLITE WINDS, STRONGER WINDS ARE SEEN IN SOUTHERN EASTERN SECTOR. THE TOTAL PRECIPITABLE WATER IMAGERY INDICATES WARM MOIST AIR INCURSION INTO THE CORE OF THE SYSTEM.

AS PER LATEST OBSERVATIONS, ESTIMATED CENTRAL PRESSURE IS 995 HPA AT 1200 UTC. BOUY AND SHIP DATA AT 1200 UTC ARE AS FOLLOWS:

BOUY (LAT°N/LONG°E)	SHIP (LAT°N/LONG°E)	WIND DIRECTION°/ SPEED (KNOTS)	MSLP(hPa)
17.5/89.0	-	120.0/7.3	995.3
16.2/88.0	•	57.0/4.0	995.1

#### WIND WARNING:

# (A) BAY OF BENGAL:

- ❖ SQUALLY WIND SPEED REACHING 45-55 KMPH GUSTING TO 65 KMPH IS LIKELY TO PREVAIL OVER CENTRAL AND ADJOINING SOUTH BAY OF BENGAL ON 24<sup>TH</sup> MAY. IT WOULD BECOME 50-60 KMPH GUSTING TO 70 KMPH OVER CENTRAL BAY OF BENGAL BY 1800 UTC OF 24<sup>TH</sup> MAY MIDNIGHT.
- ❖ IT WOULD EXTEND TO ADJOINING AREAS OF NORTH BAY OF BENGAL WITH GALE WIND SPEED REACHING 60-70 KMPH GUSTING TO 80 KMPH FROM 25<sup>TH</sup> MAY MORNING. IT WOULD FURTHER INCREASE BECOMING 100-110 KMPH GUSTING TO 120 KMPH OVER NORTH BAY OF BENGAL FROM MORNING AND 110-120 KMPH GUSTING TO 135 KMPH FROM 1200 UTC OF 26<sup>TH</sup> MAY. GALE WIND SPEED REACHING 70-80 KMPH GUSTING TO 90 KMPH IS LIKELY OVER ADJOINING CENTRAL BAY OF BENGAL FROM 26<sup>TH</sup> 0000 UTC FOR SUBSEQUENT 24 HOURS AND DECREASE THEREAFTER.

### (B) ALONG & OFF BANGLADESH AND WEST BENGAL & ADJOINING ODISHA COASTS:

❖ SQUALLY WIND SPEED REACHING 40-50 KMPH GUSTING TO 60 KMPH IS LIKELY ALONG & OFF BANGLADESH AND WEST BENGAL & ADJOINING NORTH ODISHA COASTS FROM 25<sup>TH</sup> MAY 1200 UTC IT IS LIKELY TO INCREASE BECOMING GALE WIND SPEED REACHING 60-70 KMPH GUSTING TO 80 KMPH FROM 0000 UTC OF 26<sup>TH</sup> MAY AND 100-120 KMPH GUSTING TO 135 KMPH ALONG & OFF BANGLADESH AND ADJOINING WEST BENGAL COASTS FROM EVENING OF 26<sup>TH</sup> 1200 UTC FOR SUBSEQUENT 12 HOURS.

#### (C) ALONG & OFF ODISHA COASTS:

SQUALLY WIND SPEED REACHING 40-50 KMPH GUSTING TO 60 KMPH IS LIKELY FROM 1200 UTC OF  $25^{\rm TH}$  MAY TO 0000 UTC OF  $27^{\rm TH}$  MAY.

# (D) ANDAMAN ISLANDS AND ANDAMAN ISLANDS:

❖ SQUALLY WIND SPEED REACHING 40-50 KMPH GUSTING TO 60 KMPH IS LIKELY OVER ANDAMAN ISLANDS AND NORTH ANDAMAN SEA ON 24<sup>TH</sup> MAY.

### (E) NORTHEASTERN STATES:

❖ SQUALLY WIND SPEED REACHING 50-60 KMPH GUSTING TO 70 KMPH IS LIKELY OVER MIZORAM AND TRIPURA AND 40-50 KMPH GUSTING TO 60 KMPH IS LIKELY OVER SOUTH ASSAM AND MEGHALAYA ON 27<sup>TH</sup> MAY.

#### **SEA CONDITION:**

# (A) CENTRAL AND NORTH BAY OF BENGAL:

ROUGH TO VERY ROUGH SEA CONDITION IS LIKELY OVER CENTRAL AND ADJOINING SOUTH BAY OF BENGAL ON 24<sup>TH</sup> MAY. IT WOULD BECOME HIGH OVER CENTRAL BAY OF BENGAL ON 25<sup>TH</sup> MAY & 26<sup>TH</sup> MAY AND HIGH TO VERY HIGH OVER NORTH BAY OF BENGAL FROM 25<sup>TH</sup> EVENING TILL 27<sup>TH</sup> MAY MORNING.

#### (B) ALONG & OFF BANGLADESH AND WEST BENGAL COASTS

ROUGH TO VERY ROUGH SEA CONDITION IS LIKELY ALONG & OFF BANGLADESH AND WEST BENGAL COASTS FROM 1200 UTC OF  $25^{TH}$  MAY. IT WOULD BECOME HIGH TO VERY HIGH ALONG & OFF BANGLADESH AND WEST BENGAL COASTS FROM 0000 UTC OF  $26^{TH}$  ONWARDS TILL 0000 UTC OF  $27^{TH}$  MAY.

#### (C) ALONG &OFF NORTH ODISHA COAST:

ROUGH TO VERY ROUGH SEA CONDITION IS LIKELY OVER ALONG & OFF NORTH ODISHA COAST FROM 1200 UTC OF  $25^{\rm TH}$  MAY TO 0000 UTC OF  $27^{\rm TH}$  MAY.

#### (D) ALONG & OFF ANDAMAN ISLANDS:

ROUGH TO VERY ROUGH SEA CONDITION IS LIKELY OVER ANDAMAN ISLANDS AND NORTH ANDAMAN SEA ON 24<sup>TH</sup> MAY.

#### **STORM SURGE:**

STORM SURGE OF ABOUT 1 METER ABOVE ASTRONOMICAL TIDE IS LIKELY TO INUNDATE LOW LYING AREAS OF COASTAL WEST BENGAL AND 3-4 M ABOVE ASTRONOMICAL TIDE LIKELY TO INUNDATE LOW LYING AREAS OF COASTAL BANGLADESH AROUND THE TIME OF LANDFALL.

# FISHERMEN WARNING (GRAPHICS ATTACHED):

FISHERMEN ARE ADVISED NOT TO VENTURE INTO SOUTH BAY OF BENGAL AND ANDAMAN SEA TILL  $27^{\text{TH}}$  MAY, CENTRAL BAY OF BENGAL TILL  $26^{\text{TH}}$  MAY AND NORTH BAY OF BENGAL FROM  $25^{\text{TH}}$  MAY TILL  $27^{\text{TH}}$  MAY. FISHERMEN OUT AT SEA ARE ADVISED TO RETURN TO THE COAST.

#### REMARKS

THE MADDEN JULIAN INDEX (MJO) CURRENTLY LIES IN PHASE 4 WITH AMPLITUDE MORE THAN 1. IT WILL CONTINUE IN SAME PHASE DURING NEXT 7 DAYS. THUS, MJO PHASE & AMPLITUDE ARE HIGHLY CONDUCIVE FOR CYCLOGENESIS AND FURTHER INTENSIFICATION OVER THE BAY OF BENGAL (BOB) DURING NEXT 5 DAYS.

STRONG EASTERLY WINDS (5-7 MPS) ARE LIKELY TO PREVAIL OVER CENTRAL BOB DURING NEXT 24 HOURS & NORTH BOB DURING SUBSEQUENT 3-4 DAYS IN THE LOWER TROPOSPHERIC LEVELS. STRONG WESTERLY WINDS (5-7 MPS) ARE LIKELY TO PREVAIL OVER THE SOUTH BOB AND ANDAMAN SEA DURING NEXT 5 DAYS AND OVER CENTRAL BOB DURING 25<sup>TH</sup> TO 27<sup>TH</sup> MAY. IN ADDITION, KELVIN WAVES, EQUATORIAL ROSSBY WAVES ARE PREVAILING OVER SOUTH BOB & COUPLED WITH MJO. THESE WAVES WILL PROVIDE A CONDUCIVE ENVIRONMENT FOR CYCLOGENESIS AND INTENSIFICATION OF SYSTEM OVER BOB.

THE TROPICAL CYCLONE HEAT POTENTIAL (TCHP) IS MORE THAN 100 KJ/CM2 OVER MAJOR PARTS OF BOB. IT IS INDICATING SLIGHTLY DECREASING TENDENCY TOWARDS NORTH BOB AND ALONG THE COASTS. SEA SURFACE TEMPERATURE (SST) IS AROUND 30-32°C OVER ENTIRE BOB. THE SEA CONDITIONS OVER BOB ARE ALSO CONDUCIVE FOR CYCLOGENESIS AND INTENSIFCATION.

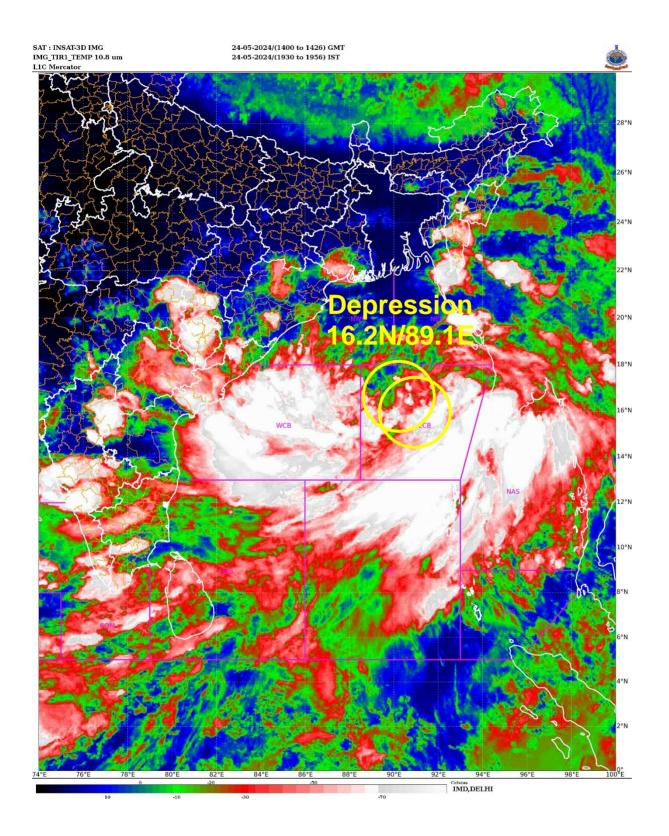
CONSIDERING THE ENVIRONMENTAL CONDITIONS, LOW LEVEL VORTICITY HAS INCREASED AND NOW IS ABOUT 150-200x10<sup>-5</sup>S<sup>-1</sup> TO THE EAST OF SYSTEM CENTRE OVER EASTCENTRAL & ADJOINING WESTCENTRAL BAY OF BENGAL WITH VERTICAL EXTENSION UPTO 200 HPA LEVEL. LOW LEVEL CONVERGENCE IS ABOUT 10 x 10<sup>-5</sup>S<sup>-1</sup> TO THE EAST-NORTHEAST OF THE SYSTEM CENTER. UPPER LEVEL DIVERGENCE IS ABOUT 20x10<sup>-5</sup>S<sup>-1</sup> AND 30x10<sup>-5</sup>S<sup>-1</sup> TO SOUTHWEST AND SOUTHEAST OF THE SYSTEM CENTER, RESPECTIVELY. VERTICAL WIND SHEAR (VWS) IS LOW TO MODERATE (10-15 M/S) ORIENTED THE EAST-WEST OF THE SYSTEM CENTRE AND ALONG THE FORECAST TRACK. IT IS HIGH TO THE SOUTHWEST OF THE SYSTEM TO SEGREGATE ITSELF FROM THE COMORIAN AREA CONVECTION. MID LEVEL WIND SHEAR IS ANTICYCLONIC OVER CENTRAL AND NORTHWEST BOB. VWS WILL THUS SUPPORT FURTHER INTENSIFICATION OF SYSTEM. CURRENTLY, THE SYSTEM IS MOVING NORTHEASTWARDS UNDER THE INFLUENCE OF SOUTHWESTERLY WINDS ASSOCIATED WITH ADVANCE OF SOUTHWEST MONSOON OVER THE SOUTH BAY OF BENGAL. THE UPPER TROPOSPHERIC RIDGE AT 200 HPA IS LOCATED NEAR 18.0°N.

VARIOUS MODELS ARE INDICATING INTENSIFICATION INTO DEEP DEPRESSSION AROUND 24/1800 UTC AND FURTHER INTO CYCLONIC STORM AROUND 25/0000 UTC. THERE IS SOME DIVERGENCE AMONG MODELS WITH RESPECT TO MOVEMENT OF THE SYSTEM AND ITS LANDFALL POINT AND TIME.

CONSIDERING ALL THE ABOVE, THE DEPRESSION OVER EASTCENTRAL BAY OF BENGAL MOVED NORTH-NORTHEASTWARDS WITH A SPEED OF 8 KMPH DURING PAST 06 HOURS AND LAY CENTERED AT 1200 UTC OF TODAY, THE 24TH MAY, 2024 OVER EASTCENTRAL BAY OF BENGAL NEAR LATITUDE 16.2°N AND LONGITUDE 89.1°E, ABOUT 650 KM SOUTH OF KHEPUPARA (41984, BANGLADESH), ABOUT 620 KM SOUTH-SOUTHEAST OF SAGAR ISLANDS (42731, WEST BENGAL) AND 670 KM SOUTH OF CANNING (42812, WEST BENGAL).

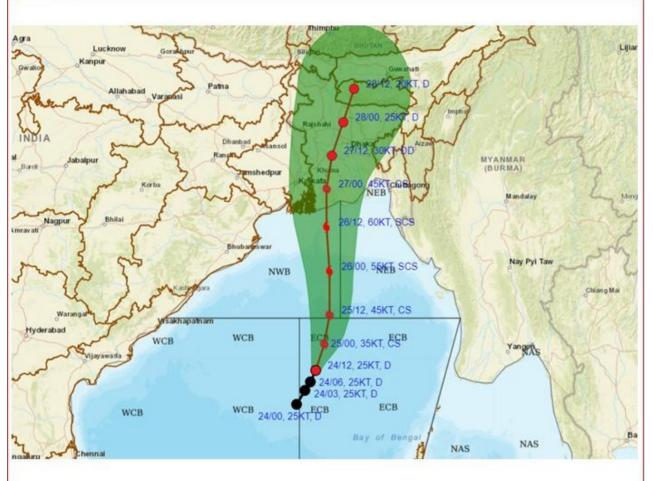
IT IS VERY LIKELY TO CONTINUE TO MOVE NORTH-NORTHEASTWARDS AND INTENSIFY INTO A CYCLONIC STORM OVER EASTCENTRAL BAY OF BENGAL BY 25TH MAY 0000 UTC. SUBSEQUENTLY, IT WOULD MOVE NEARLY NORTHWARDS, INTENSIFY INTO A SEVERE CYCLONIC STORM BY 25TH 1800 UTC. CONTINUING TO MOVE NEARLY NORTHWARDS, IT IS VERY LIKELY TO CROSS BANGLADESH AND ADJOINING WEST BENGAL COASTS BETWEEN SAGAR ISLAND AND KHEPUPARA BY 26TH MAY 1800 UTC AS A SEVERE CYCLONIC STORM WITH WIND SPEED OF 110-120 GUSTING TO 135 KMPH.

Dr. D. R. PATTANAIK
SCIENTIST F
RSMC, NEW DELHI





FORECAST TRACK ALONGWITH CONE OF UNCERTAINITY IN ASSOCIATION WITH DEPRESSION OVER EASTCENTRAL BAY OF BENGAL BASED ON 1200 UTC (1730 IST) OF 24<sup>TH</sup> MAY 2024.



DATE/TIME IN UTC IST=UTC + 0530 L: LOW PRESSURE AREA

WML: WELL MARKED LOW PRESSURE AREA

D: DEPRESSION (17-27 KT) DD: DEEP DEPRESSION (28-33 KT)

CS: CYCLONIC STORM (34.47 KT) SCS: SEVERE CYCLONIC STORM (48.63KT)

VSCS: VERY SEVERE CYCLONIC STORM (64-89 KT)

ESCS: EXTREMELY SEVERE CYCLONIC STORM (90-119 KT)

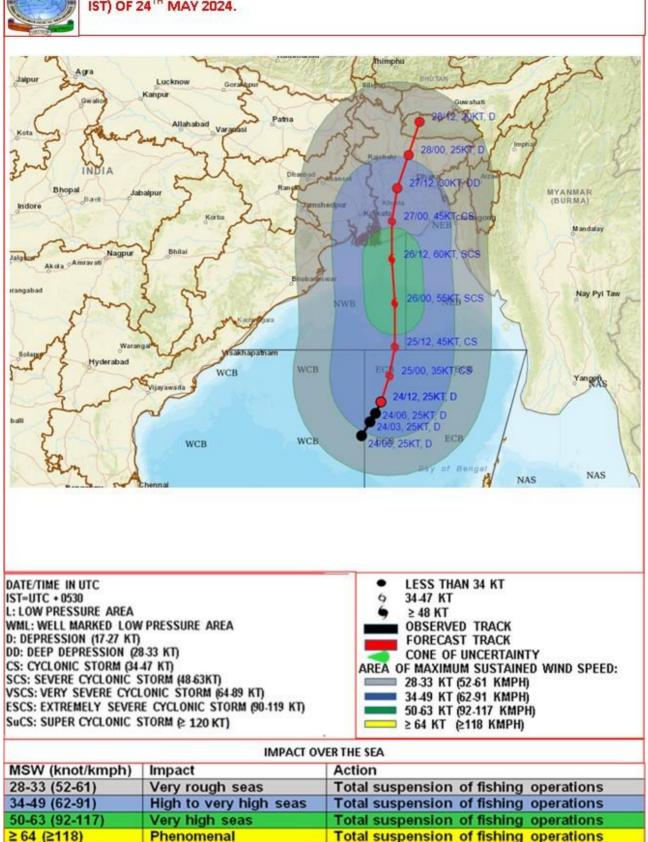
SuCS: SUPER CYCLONIC STORM € 120 KT)

•	LESS THAN 34 KT
6	34-47 KT
9	≥ 48 KT
	OBSERVED TRACK
	FORECAST TRACK
	CONE OF UNCERTAINTY

Forecast	DISTANCE (KM) AND DIRECTION FROM STATIONS			
Date and Time (UTC)	Canning	Khepupara	Sagar Island	
24.05.24/1200	670, S	650, S	620, S	
25.05.24/1200	470, SSE	430, S	430, SSE	
26.05.24/1200	160, SE	130, SW	160, ESE	

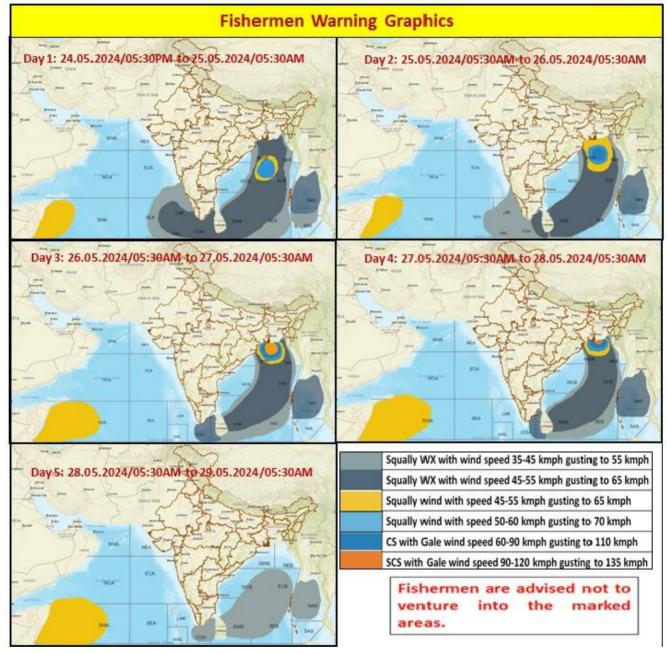


FORECAST TRACK ALONGWITH QUADRANT WIND DISTRIBUTION IN ASSOCIATION WITH DEPRESSION OVER EASTCENTRAL BAY OF BENGAL BASED ON 1200 UTC (1730 IST) OF 24<sup>TH</sup> MAY 2024.









# Storm Surge Warning Graphic

