



#### **India Meteorological Department**

#### PRESS RELEASE-5

Time of issue: 1300 hours IST Dated: 24th October, 2024

Sub: Severe Cyclonic storm "DANA" over northwest Bay of Bengal (Cyclone Warning for Odisha and West Bengal coasts: Red Message)

Yesterday's cyclonic storm "DANA" (pronounced as Dana) over Eastcentral Bay of Bengal moved north-northwestwards, intensified into a severe cyclonic storm over central & adjoining northwest Bay of Bengal in the mid-night (2330 hours IST) of the same day, the 23<sup>rd</sup> October, 2024. Continuing to move further north-northwestwards, it lay centred at 0830 hrs IST of today, the 24th October, over northwest Bay of Bengal, near latitude 18.9° N and longitude 88.0°E, about 210 km southeast of Paradip (Odisha), 240 km south-southeast of Dhamara (Odisha) and 310 km south of Sagar Island (West Bengal).

It is very likely to move north-northwestwards and cross north Odisha and West Bengal coasts between Puri and Sagar Island close to Bhitarkanika and Dhamara (Odisha) during mid-night of 24th to morning of 25th October, 2024 as a severe Cyclonic Storm with a wind speed of 100-110 kmph gusting 120 kmph. The system is under continuous surveillance of the Doppler Weather Radar at Paradip.

Forecast track and intensity are given in the following table:

| Date/Time (IST) | Position<br>(Lat. °N/ | Maximum<br>Sustained Surface Wind | Category Of Cyclonic<br>Disturbance |
|-----------------|-----------------------|-----------------------------------|-------------------------------------|
|                 | Long. °E)             | Speed (Kmph)                      | Distui bance                        |
| 24.10.24/0830   | 18.9/88.0             | 95-105 gusting to 115             | Severe Cyclonic Storm               |
| 24.10.24/1130   | 19.2/87.9             | 100-110 gusting to 120            | Severe Cyclonic Storm               |
| 24.10.24/1730   | 19.8/87.6             | 105-115 gusting to 125            | Severe Cyclonic Storm               |
| 24.10.24/2330   | 20.4/87.3             | 100-110 gusting to 120            | Severe Cyclonic Storm               |
| 25.10.24/0530   | 20.9/86.9             | 100-110 gusting to 120            | Severe Cyclonic Storm               |
| 25.10.24/1730   | 21.1/86.2             | 70-80 gusting to 90               | Cyclonic Storm                      |
| 26.10.24/0530   | 21.2/85.3             | 30-40 gusting to 50               | Depression                          |

#### (i) Rainfall Warning:

- ❖ Light to moderate rainfall at most places with heavy to very heavy rainfall at a few places and extremely heavy rainfall (≥ 21 cm) at isolated places over Baleswar, Mayurbhanj, Bhadrak, Kendrapara, Jagatsingpur Kendujhar, Jajpur, Cuttack and Dhenkanal, Khorda and Puri districts of Odisha on 24<sup>th</sup> & 25<sup>th</sup> October.
- ❖ Light to moderate rainfall at most places with heavy to very heavy rainfall at a few places with extremely heavy rainfall at isolated places over South & North 24 Parganas, East & West Medinipur, Jhargram, Howrah, Hooghly, Kolkata and Bankura districts of Gangetic West Bengal on 24<sup>th</sup> & 25<sup>th</sup> October.

❖ Light to moderate rainfall at most places is likely over south Jharkhand with **heavy rainfall** at isolated places on 24<sup>th</sup> and **heavy to very heavy rainfall** at isolated places on 25<sup>th</sup> October.

# (ii) Wind Warning:

**Northwest Bay of Bengal**: Gale wind speed reaching 95-105 kmph gusting to 115 kmph is prevailing. It is likely to increase gradually becoming 105-115 kmph gusting to 125 kmph from 24<sup>th</sup> Oct evening.

**Adjoining areas of central Bay of Bengal**: Gale wind speed reaching 95-105 kmph gusting to 115 kmph is prevailing and likely to continue till 24<sup>th</sup> Oct afternoon. It is likely to decrease gradually thereafter.

**Along & off Odisha-west Bengal coasts**: Gale wind speed reaching 60-70 kmph gusting to 80 kmph is prevailing. It would gradually increase becoming 100-110 kmph gusting to 120 kmph along & off north Odisha and east Medinipur district of West Bengal from 24<sup>th</sup> afternoon till morning of 25<sup>th</sup> October and decrease gradually thereafter.

Gale wind speed reaching 60-80 kmph gusting to 90 kmph is likely along & off south Odisha and remaining districts of coastal West Bengal from 24<sup>th</sup> evening till 25<sup>th</sup> Oct morning and decrease gradually thereafter.

**Adjoining areas of northeast Bay of Bengal:** Squally wind speed reaching 50-60 kmph gusting to 70 kmph is likely to prevail till 25<sup>th</sup> morning and decrease gradually thereafter.

**South Jharkhand:** Squally wind speed reaching 40-50 gusting to 60 kmph is very likely to prevail from morning of 25<sup>th</sup> till evening of 26<sup>th</sup> October.

#### (iii) Storm surge warning:

Storm surge of 1.0 to 2.0 m height above astronomical tide is very likely to inundate low lying areas of Kendrapara, Bhadrak & Balasore districts of Odisha and East Medinipur districts of West Bengal during the time of landfall.

Storm surge of 0.5 to 1.0 m height above astronomical tide is very likely to inundate low lying areas of South 24-Parganas district of West Bengal and Jagatsinghpur district of Odisha during the time of landfall.

#### (iv) Sea Condition:

**Northwest Bay of Bengal**: Sea condition is likely to be **Very High** till 25<sup>th</sup> morning and improve gradually thereafter.

**Adjoining areas of central Bay of Bengal**: Sea condition is likely to be **very high to high** till 24<sup>th</sup> October **evening**. It is likely to improve gradually thereafter.

**Adjoining areas of northeast Bay of Bengal:** Sea condition is likely to be **Rough to Very Rough** till 25<sup>th</sup> morning and improve gradually thereafter.

Along & off Odisha-west Bengal coasts: High to Very High till 25<sup>th</sup> Oct forenoon and improve gradually thereafter.

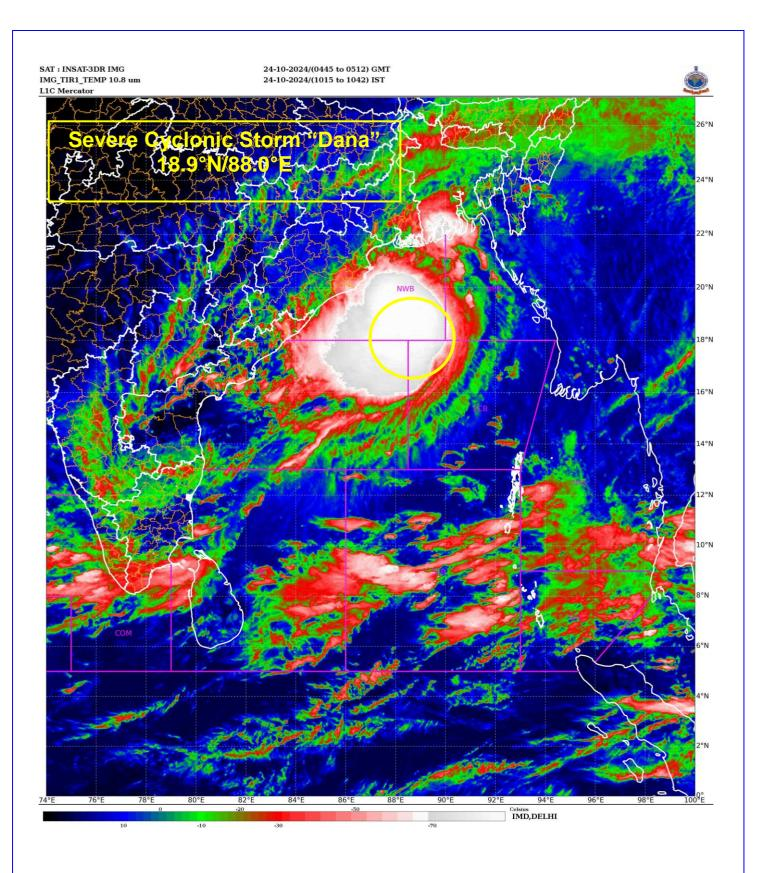
## (v) Fishermen Warning:

- Total suspension of fishing operations on 24<sup>th</sup> & 25<sup>th</sup> Oct over Central and North Bay of Bengal.
- > Fishermen are advised not to venture into
  - Adjoining areas of central Bay of Bengal till 24<sup>th</sup> Oct.

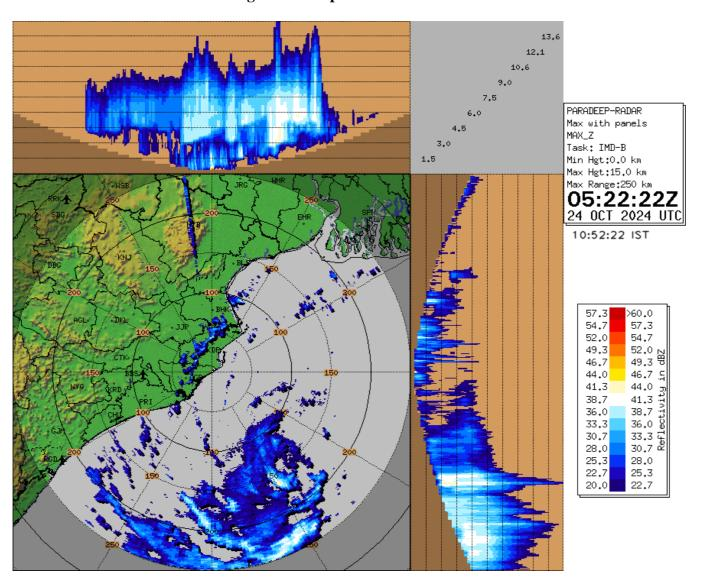
- Northwest & adjoining northeast Bay of Bengal and along & off Odisha, West Bengal and Bangladesh coasts till 25<sup>th</sup> October.
- ❖ Impact Expected over districts of Odisha (Baleswar, Bhadrak, Kendrapara, Jajpur, Jagatsinghpur, Puri, Khorda, Mayurbhanj, Kendujhar, Cuttack, Dhenkanal) and West Bengal (East & West Medinipur, South & North 24 Parganas, Jhargram, Howrah, Hooghly, Kolkata, & Bankura)
- Major damage to thatched houses/ huts. Roof tops may blow off. Unattached metal sheets may fly.
- > Breaking of tree branches and uprooting of trees. Large dead limbs blown from trees.
- ➤ Damage to power and communication lines.
- ➤ Major damage to Kutcha and some damage to Pucca roads. Flooding of escape routes.
- ➤ Damage to vulnerable structure.
- ➤ Major damage to standing crops including banana, papaya, horticultural and vegetable crops due to inundation and wind.
- ➤ Damage to embankments/ salt pans.
- ➤ Localized Flooding of roads, water logging in low lying areas and closure of underpasses mainly in urban areas of the above region.
- > Occasional reduction in visibility due to heavy rainfall.
- ➤ Disruption of traffic in major cities and roadways due to water logging in roads and poor visibility due to heavy rain leading to increased travel time and incidents
- Localized Landslides/Mudslides/landslips/mud slips/land sinks/mud sinks.
- Likely disruption of marine and inland water transportation like small boats and trawlers.
- ➤ It may lead to riverine flooding in some river catchments (for riverine flooding please visit Webpage of Central Water Commission)
- \* Action Suggested for districts of Odisha (Baleswar, Bhadrak, Kendrapara, Jajpur, Jagatsinghpur, Puri, Khorda, Mayurbhanj, Kendujhar, Cuttack, Dhenkanal) and West Bengal (South & North 24 Parganas, East & West Medinipur, Jhargram, Howrah, Hooghly, Kolkata & Bankura)
- > Total suspension of fishing operations during 24<sup>th</sup> to 25<sup>th</sup> Oct over Central and North Bay of Bengal.
- > Fishermen are advised not to venture into
  - ✓ Eastcentral Bay of Bengal on 24<sup>th</sup> October.
  - ✓ Adjoining areas of Westcentral Bay of Bengal on 24<sup>th</sup> Oct.
  - ✓ Northwest and adjoining northeast Bay of Bengal and along & off Odisha, West Bengal and Bangladesh coasts on 24<sup>th</sup> & 25<sup>th</sup> October morning.
- > Movement in motor boats unsafe
- > Coastal hutment dwellers to be moved to safer places.
- ➤ People in affected areas to remain indoors.
- > Judicious regulation of onshore/offshore, Port and maritime activities including shipping.
- > Judicious regulation of tourism activities in coastal areas.
- > Judicious regulation of surface transports including railways and roadways.
- ➤ Check for traffic congestion on your route before leaving for your destination.
- Follow any traffic advisories that are issued in this regard.
- Avoid going to areas that face the water logging problems often.
- ➤ Avoid staying in vulnerable structure.

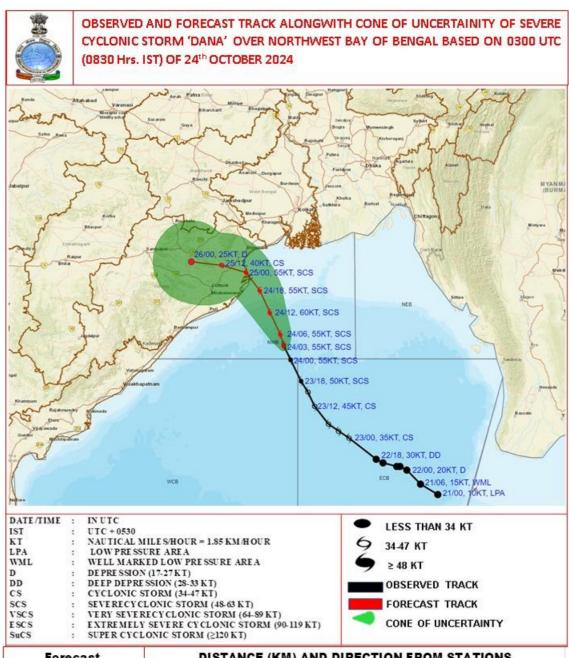
The system is under continuous surveillance. Next message will be sent at 1430 hrs IST of tomorrow, the 24<sup>th</sup> October, 2024.

Kindly visit <u>www.rsmcnewdelhi.imd.gov.in</u> and <u>www.mausam.imd.gov.in</u> for updates on the system.

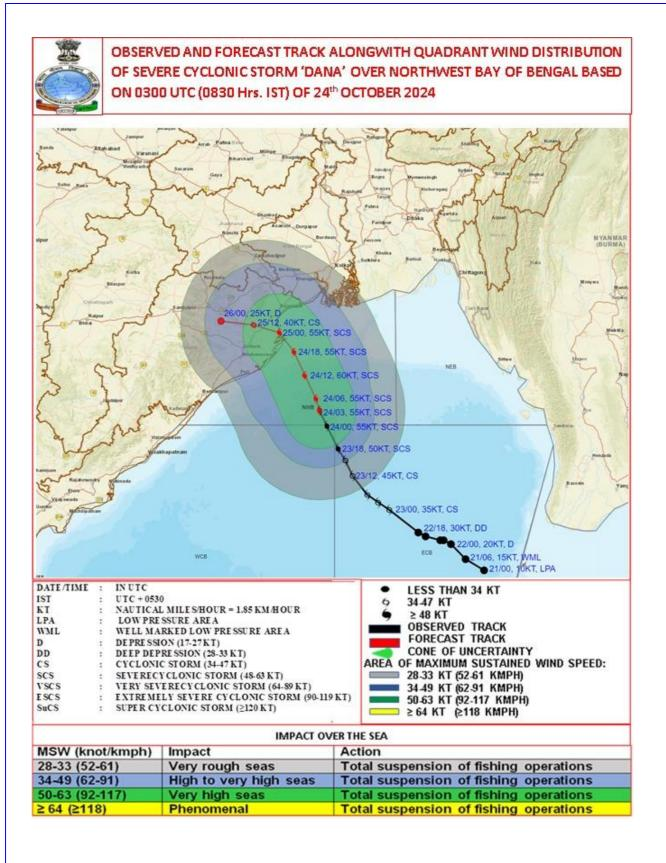


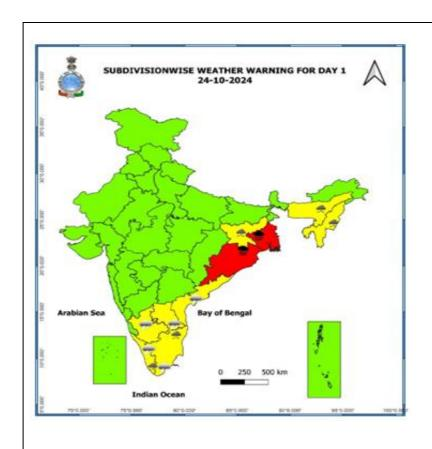
# Radar Image of Paradip at 1052 hrs IST 24th Oct 2024





| Forecast            | DISTANCE (KM) AND DIRECTION FROM STATIONS |          |              |  |  |
|---------------------|---|----------|--------------|--|--|
| Date and Time (UTC) | PARADIP (CWR)                             | DHAMARA  | SAGAR ISLAND |  |  |
| 24.10.24/0300       | 210, SE                                   | 240, SSE | 300, S       |  |  |
| 25.10.24/0000       | 80, NNE                                   | 20, N    | 150, SW      |  |  |
| 26.10.24/0000       | 180, NW                                   | 180, WNW | 290, W       |  |  |

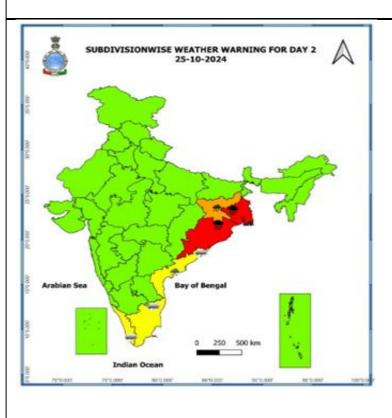


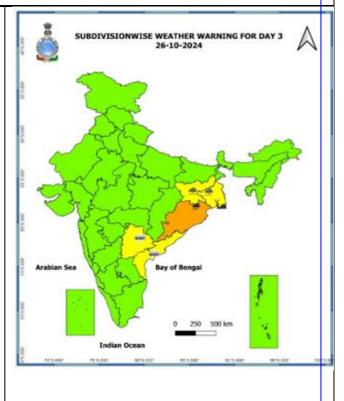


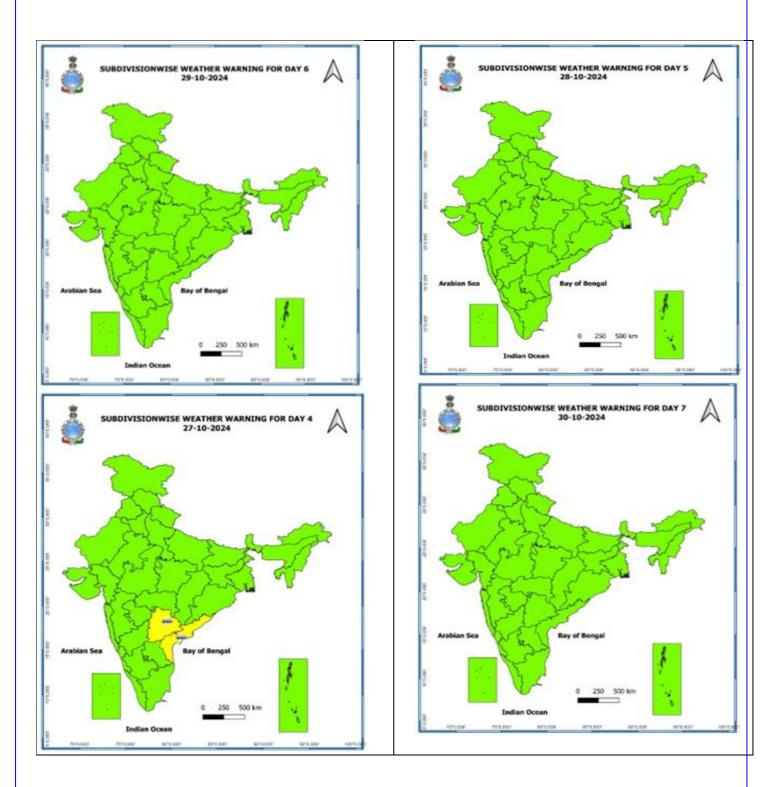


## **Probabilistic Forecast**

| Terms       | Probability of Occurrence (%) |  |  |
|-------------|-------------------------------|--|--|
| Unlikely    | < 25                          |  |  |
| Likely      | 25 - 50                       |  |  |
| Very Likely | 50 - 75                       |  |  |
| Most Likely | >75                           |  |  |

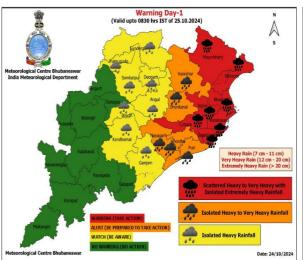


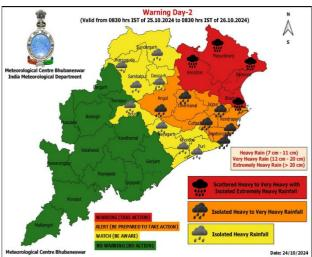


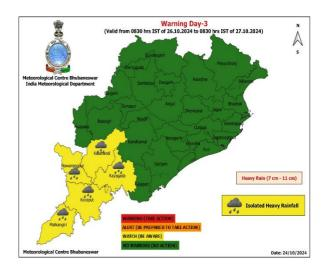


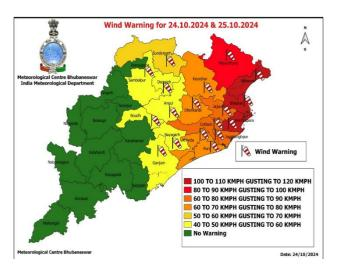
- Action may be taken based on **ORANGE** AND **RED** COLOUR warnings.
- Vulnerable regions likely urban and hilly areas action may be initiated for heavy rainfall warning.
- As the lead period increases forecast accuracy decreases.

# **District-wise Warning of Odisha**

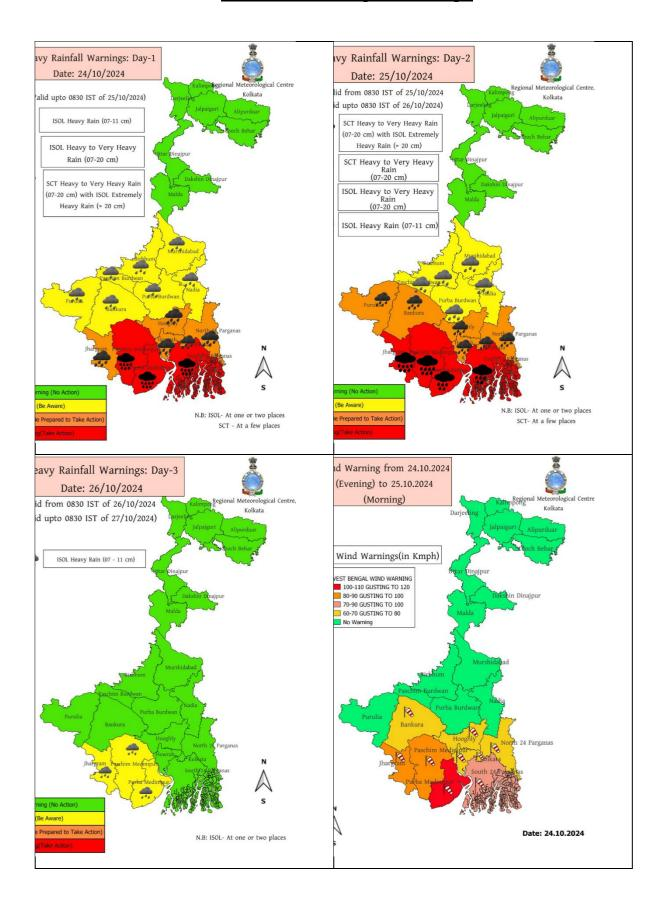




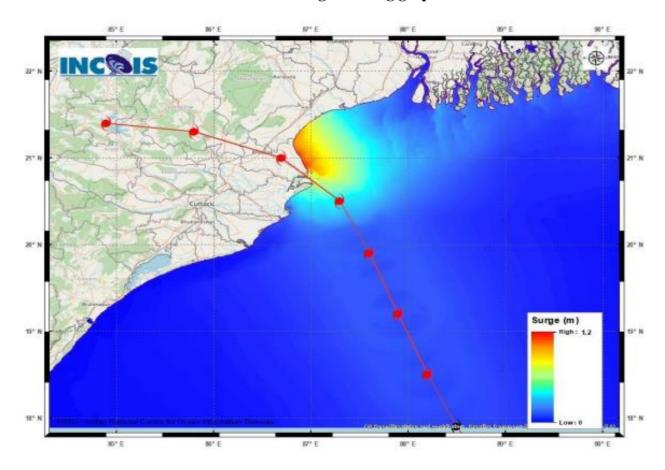




## **District-wise Warning of West Bengal**

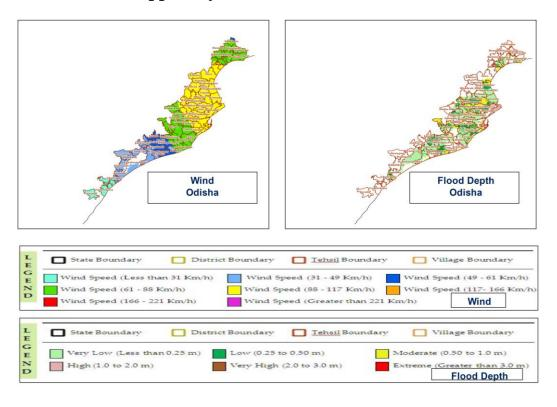


# **Storm Surge warning graphics**



| DISTRICT          | STATE / UNION<br>TERRITORY | NEAREST PLACE<br>OF HABITATION | STORM SURGE<br>(m) | EXPECTED<br>INUNDATION<br>EXTENT (km) |
|-------------------|----------------------------|--------------------------------|--------------------|---------------------------------------|
| Baleshwar         | Odisha                     | Kumbhirgari                    | 0.4-1.5            | Upto 0.92                             |
| Bhadrak           | Odisha                     | Mohanpur                       | 0.8-1.5            | Upto 0.82                             |
| Kendrapara        | Odisha                     | Tikayat Nagar                  | 0.2-1.0            | Upto 3.01                             |
| Purba Medinipur   | West Bengal                | Dakshin<br>Purushottampur      | 0.3-0.5            | Upto 0.98                             |
| South 24 Parganas | West Bengal                | Island                         | 0.4-0.5            | Upto 0.11                             |

# Impact Based Forecast by Web-Based Dynamic Composite Risk Atlas & Decision Support System (Web-DCRA & DSS)



#### 24 HOURS OUTLOOK FOR THE FLASH FLOOD RISK

# 24 hours Outlook for the Flash Flood Risk (FFR) till 0530 IST of 25-10-2024 :

Low to Moderate flash flood risk likely over few watersheds & neighbourhoods of following Met Sub-division during next 24 hours

Odisha - Baleshwar, Bhadrak, Gajapathi, Ganjam, Jagatsinghapur, Jajapur, Kendraparha, Kendujhar, Khordha, Mayurbhanj, Nayagarh and Puri districts.

Surface runoff/ Inundation may occur at some fully saturated soils & low-lying areas over AoC as shown in map due to expected rainfall occurrence in next 24 hours.

