

## India Meteorological Department (Ministry of Earth Sciences)

## HOURLY UPDATE ON SEVERE CYCLONIC STORM "DANA"

## **BULLETIN NO. 17**

DATE: 25-10-2024

TIME OF ISSUE: 1030 HRS IST


| DATE/TIME (IST) OF              | BASED ON 25-10-2024 (0930 HRS IST)   |
|---------------------------------|--|
| OBSERVATION                     |  |
| LOCATION<br>LATITUDE/LONGITUDE  | THE CYCLONIC STORM "DANA" (PRONOUNCED AS DANA)<br>MOVED NORTH-NORTHWESTWARDS WITH A SPEED OF 10<br>KMPH AND LAY CENTRED NEAR LATITUDE 21.25° N AND<br>LONGITUDE 86.70°E AT 0930 HRS IST OF TODAY, THE 25TH<br>OCTOBER, OVER NORTH COASTAL ODISHA, ABOUT 30 KM<br>NORTHEAST OF BHADRAK AND 50 KM NORTH-NORTHWEST OF<br>DHAMARA. |
| CURRENT INTENSITY<br>WIND SPEED | CYCLONIC STORM<br>75-85 KMPH GUSTING TO 95 KMPH  |
| FORECAST                        | IT IS LIKELY TO MOVE NORTHWESTWARDS ACROSS NORTH<br>ODISHA AND WEAKEN GRADUALLY INTO A DEEP DEPRESSION<br>DURING NEXT 06 HOURS.<br>THE SYSTEM IS UNDER CONTINUOUS SURVEILLANCE OF THE  |
|                                 | DOPPLER WEATHER RADAR AT PARADIP.  |

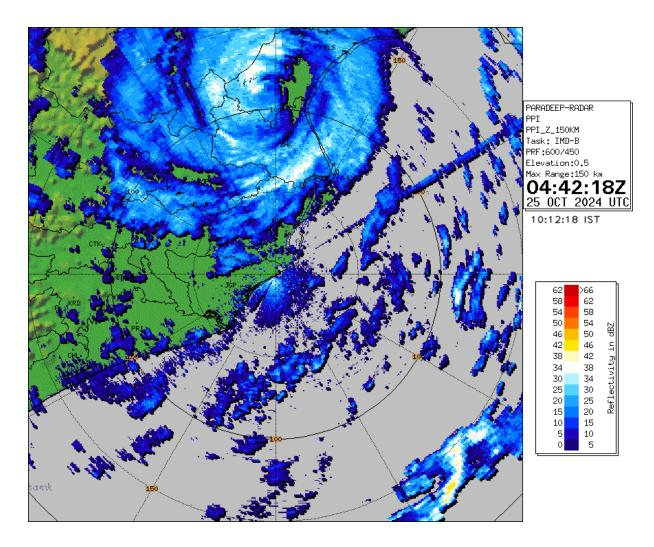
| DISTRICTS     | STATION          | RAINFALL |
|---------------|------------------|----------|
| BHADRAK       | CHANDBALI        | 158.6    |
| KENDRAPADA    | RAJKANIKA *      | 156.0    |
| BHADRAK       | BASUDEVPUR       | 110.0    |
| KENDRAPADA    | MARSHAGHAI       | 110.0    |
| BALASORE      | OUPADA           | 109.0    |
| KENDRAPADA    | RAJNAGAR         | 100.0    |
| KENDRAPADA    | MOHAKALAPADA     | 90.0     |
| KENDRAPADA    | AUL              | 80.0     |
| JAGATSINGHPUR | PARADEEP         | 76.4     |
| KENDRAPADA    | DERABIS          | 72.0     |
| BHADRAK       | BHADRAK          | 70.2     |
| BALASORE      | BALASORE         | 68.8     |
| JAJPUR        | JAJPUR (PTO)     | 68.2     |
| KENDRAPADA    | KENDRAPADA (PTO) | 67.2     |
| BALASORE      | NILGIRI *        | 67.0     |
| KENDRAPADA    | KENDRAPADA *     | 66.0     |
| KENDRAPADA    | PATAMUNDAI *     | 65.9     |
| BALASORE      | SORO             | 63.0     |
| JAJPUR        | BINJHARPUR       | 60.0     |
| JAJPUR        | JAJPUR           | 60.0     |
| MAYURBHANJ    | UDALA *          | 60.0     |
| MAYURBHANJ    | KUSUMI           | 57.0     |
| BHADRAK       | TIHIDI           | 56.0     |
| BALASORE      | BAHANGA          | 53.0     |
| JAJPUR        | BARI             | 52.0     |
| KENDRAPADA    | GARADPUR         | 52.0     |
| ANGUL         | TALCHER          | 52.0     |

Rainfall during past 24hours till 0830IST of today, 25.10.2024 over West Bengal is attached below:

| 93 |
|----|
| 91 |
| 90 |
| 88 |
| 80 |
| 69 |
| 67 |
| 65 |
| 58 |
| 56 |
| 52 |
| 43 |
| 42 |
| 37 |
| 35 |
| 30 |
| 29 |
|    |

## SATELLITE IMAGERY

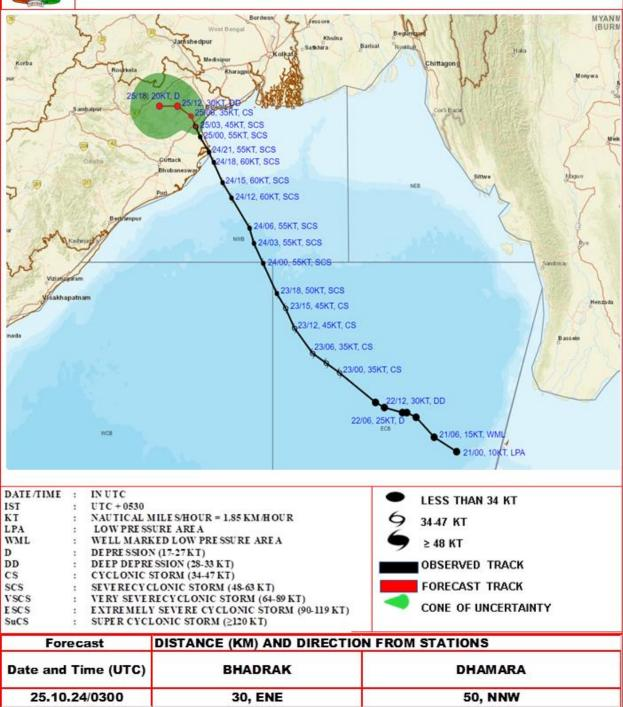




RADAR OBSERVATIONS (MAX\_Z) OF DWR PARADIP



OBSERVED AND FORECAST TRACK ALONGWITH CONE OF UNCERTAINITY OF CYCLONIC STORM 'DANA' OVER NORTH COASTAL ODISHA BASED ON 0300 UTC (0830 Hrs. IST) OF 25<sup>th</sup> OCTOBER 2024





OBSERVED AND FORECAST TRACK ALONGWITH QUADRANT WIND DISTRIBUTION OF CYCLONIC STORM 'DANA' OVER NORTH COASTAL ODISHA BASED ON 0300 UTC (0830 Hrs. IST) OF 25<sup>th</sup> OCTOBER 2024

