

# India Meteorological Department (Ministry of Earth Sciences)

## HOURLY UPDATE ON SEVERE CYCLONIC STORM "DANA"

### **BULLETIN NO. 6**

DATE: 24-10-2024


#### TIME OF ISSUE: 2315 HRS IST

DATE/TIME (IST) OF	BASED ON 24-10-2024 (2230 HRS IST)
OBSERVATION	
LOCATION LATITUDE/LONGITUDE	THE SEVERE CYCLONIC STORM "DANA" (PRONOUNCED AS DANA) OVER NORTHWEST BAY OF BENGAL MOVED NORTH- NORTHWESTWARDS WITH A SPEED OF 13 KMPH DURING PAST 3 HOURS AND LAY CENTRED AT 2230 HRS IST OF TODAY, THE 24TH OCTOBER, OVER THE SAME REGION, NEAR LATITUDE 20.30° N AND LONGITUDE 87.20°E, ABOUT 50 KM EAST OF PARADIP (ODISHA), 60 KM SOUTH-SOUTHEAST OF DHAMARA (ODISHA) AND 170 KM SOUTH-SOUTHWEST OF SAGAR ISLAND (WEST BENGAL).
CURRENT INTENSITY WIND SPEED	SEVERE CYCLONIC STORM 105-115 KMPH GUSTING TO 125 KMPH
FORECAST	IT IS VERY LIKELY TO CONTINUE TO MOVE NORTH- NORTHWESTWARDS AND CROSS NORTH ODISHA-WEST BENGAL COASTS BETWEEN PURI & SAGAR ISLANDS CLOSE TO BHITARKANIKA AND DHAMARA (ODISHA) DURING MID-NIGHT OF 24TH TO MORNING OF 25TH OCTOBER, 2024 AS A SEVERE CYCLONIC STORM WITH A WIND SPEED OF 100-110 KMPH GUSTING 120 KMPH.

#### **OBSERVED WEATHER:**

STATION	RAINFALL (MM) (0830- 2230 HRS IST)	WINDSPEED (KNOTS) AT 2230 HRS IST	STATION	RAINFALL (0830-2230 HRS IST)	WINDSPEED (KNOTS) AT 2230 HRS IST
BHUBANESWAR	15.1	8/NWLY	HALDIA	23.0	5/NELY
BALASORE	27.6	10/NELY	DIGHA	34.0	4/NELY
CHANDBALI	33.9	2/NLY	DUMDUM	8	8/NELY
PARADIP	40.6	15/W-NWLY	DIAMOND HARBOUR	17	4/ENELY
PURI	15.7	10/NNWLY			

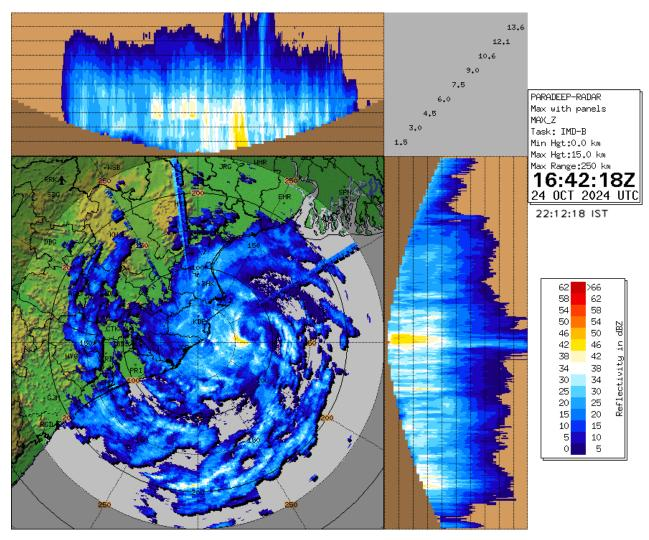
#### SATELLITE IMAGERY



-10

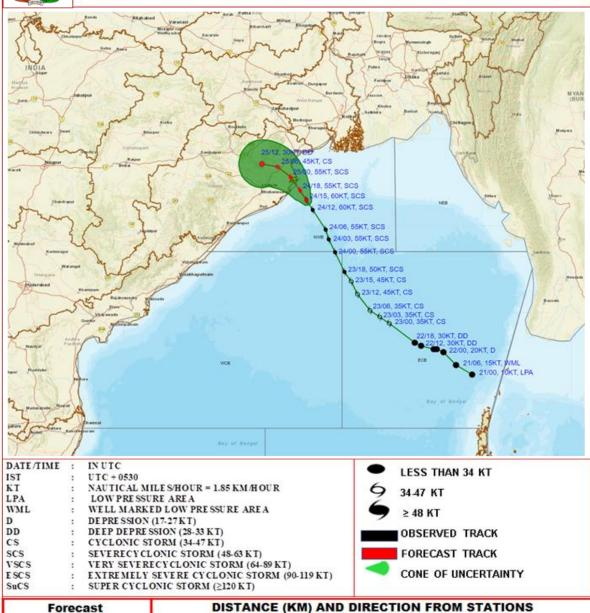
-70

#### RADAR OBSERVATIONS (MAX\_Z) OF DWR PARADIP





OBSERVED AND FORECAST TRACK ALONGWITH CONE OF UNCERTAINITY OF SEVERE CYCLONIC STORM 'DANA' OVER NORTHWEST BAY OF BENGAL BASED ON 1500 UTC (2030 Hrs. IST) OF 24<sup>th</sup> OCTOBER 2024



DISTANCE (RM) AND DIRECTION FROM STATIONS			
PARADIP (CWR)	DHAMARA	SAGAR ISLAND	
70, ESE	90, SSE	190, SSW	
130, NW	110, WNW	230, WSW	
	PARADIP (CWR) 70, ESE	PARADIP (CWR) DHAMARA 70, ESE 90, SSE	

## OBSERVED AND FORECAST TRACK ALONGWITH QUADRANT WIND DISTRIBUTION OF SEVERE CYCLONIC STORM 'DANA' OVER NORTHWEST BAY OF BENGAL BASED ON 1500 UTC (2030 Hrs. IST) OF 24<sup>th</sup> OCTOBER 2024

