

India Meteorological Department (Ministry of Earth Sciences)

BULLETIN NO.: 14 (BOB/02/2021)

TIME OF ISSUE: 1430 HOURS IST DATED: 25.05.2021

FROM: INDIA METEOROLOGICAL DEPARTMENT (FAX NO. 24643965/24699216/24623220)

TO: CONTROL ROOM, NDM, MINISTRY OF HOME AFFAIRS (FAX.NO. 23093750)

CONTROL ROOM NDMA (FAX.NO. 26701729)

CABINET SECRETARIAT (FAX.NO.23012284, 23018638)

PS TO HON'BLE MINISTER FOR S & T AND EARTH SCIENCES (FAX NO.23316745)

SECRETARY, MOES, (FAX NO. 24629777)

H.Q. (INTEGRATED DEFENCE STAFF AND CDS) (FAX NO. 23005137/23005147)

DIRECTOR GENERAL, DOORDARSHAN (23385843)

DIRECTOR GENERAL, AIR (23421105, 23421219)

PIB MOES (FAX NO. 23389042)

UNI (FAX NO. 23355841)

D.G. NATIONAL DISASTER RESPONSE FORCE (NDRF) (FAX NO. 26105912, 2436 3260)

DG COAST GUARD: (FAX NO:011-23383196)

DIRECTOR, PUNCTUALITY, INDIAN RAILWAYS (FAX NO. 23388503)

CHIEF SECRETARY, ANDAMAN & NICOBAR ISLANDS (FAX NO. 03192-232656)

CHIEF SECRETARY, WEST BENGAL (FAX NO. 033-22144328)

CHIEF SECRETARY, GOVT. OF ODISHA (FAX NO. 0674 -2536660)

CHIEF SECRETARY, ANDHRA PRADESH (FAX NO. 0863-2441029, 08645-246600)

CHIEF SECRETARY, TAMIL NADU (FAX NO. 044-25672304)

CHIEF SECRETARY, PUDUCHERRY (FAX NO. 0413-2337575, 2334145)

CHIEF SECRETARY, SIKKIM (FAX NO. 3592-222851)

CHIEF SECRETARY, JHARKHAND (FAX NO. 0651-2400255)

CHIEF SECRETARY, BIHAR (FAX NO. 0612-22217083/ 2217085)

CHIEF SECRETARY, ASSAM (FAX NO. 0361-2237200)

CHIEF SECRETARY, MEGHALAYA (FAX NO. 0364-2225978)

Sub: The Severe Cyclonic Storm 'Yaas' (pronounced as 'Yass') over northwest & adjoining west-central Bay of Bengal- (Cyclone Warning for Odisha - West Bengal coasts- (Orange Message).

The Severe Cyclonic Storm 'Yaas' (pronounced as 'Yass') over Westcentral and adjoining Eastcentral & north Bay of Bengal moved north-northwestwards with a speed of about 16 kmph during past 6 hours, and lay centred at 1130 hrs IST of today, the 25th May, 2021 over northwest & adjoining Westcentral Bay of Bengal near latitude 18.7°N and longitude 88.0°E, about 220 km south-southeast of Paradip (Odisha), 330 km south-southeast of Balasore (Odisha), 320 km south-southeast of Digha (West Bengal) and 320 kms south of Sagar Islands (West Bengal).

It is very likely to move north-northwestwards, intensify further into a **Very Severe Cyclonic Storm** during next 12 hours. It would continue to move north-northwestwards, intensify further and reach Northwest Bay of Bengal near north Odisha coast very close to Dhamra port by the early morning of Wednesday, the 26th May. It is very likely to cross north Odisha-West Bengal coasts between Paradip and Sagar Island close to north of Dhamra and south of Balasore, during noon of Wednesday, the 26th May as a Very Severe Cyclonic Storm.

Forecast track and intensity are given in the following table:

Date/Time(IST)	Position	Maximum sustained	Category of cyclonic
	(Lat. ⁰N/ long. ºE	surface	disturbance
		wind speed (Kmph)	
25.05.21/1130	18.7/88.0	105-115 gusting to 125	Severe Cyclonic Storm
25.05.21/1730	19.5/87.8	125-135 gusting to 150	Very Severe Cyclonic Storm
25.05.21/2330	20.1/87.6	145-155 gusting to 170	Very Severe Cyclonic Storm
26.05.21/0530	20.7/87.3	155-165 gusting to 185	Very Severe Cyclonic Storm
26.05.21/1130	21.2/86.9	155-165 gusting to 185	Very Severe Cyclonic Storm
26.05.21/2330	21.9/86.1	90-100 gusting to 110	Severe Cyclonic Storm
27.05.21/1130	22.6/85.4	55-65 gusting to 75	Deep Depression
27.05.21/2330	23.3/84.6	35-45 gusting to 55	Depression

Warnings:

(i) Rainfall:

North Coastal Andhra Pradesh: Light to moderate rainfall at many places with heavy to very heavy falls at isolated places on 25th May.

Odisha: Light to moderate rainfall at many places with heavy to very heavy rainfall and extremely heavy rainfall in Jagatsinghpur, Kendrapara, Bhadrak, Balasore districts, heavy to very heavy rainfall over Puri, Khurda, Cuttack, Jajpur, Mayurbhanj and heavy over Ganjam, Dhenkanal, Keonjhargarh districts on 25th, heavy to very heavy rains at a few places with extremely heavy falls at isolated places in Jagatsinghpur, Kendrapara, Jajpur, Bhadrak, Balasore, Mayurbhanj, Cuttack, Dhenkanal, Keonjhargarh and heavy falls at isolated places in Puri, Khurda, Angul, Deogarh, Sundergarh on 26th May and heavy falls at isolated places in north interior Odisha on 27th May.

West Bengal: Light to moderate rainfall at most places with heavy to very heavy rainfall over Medinipur, South 24 Parganas and heavy rainfall at isolated places in Howrah, Hooghly, Kolkata & north 24 Parganas districts on 25th, extremely heavy rainfall at isolated places over Medinipur and heavy to very heavy rainfall at isolated places over Jhargram, Bankura, south 24 Parganas and heavy falls at isolated places over Purulia, Nadia, Murshidabad, east Bardhaman, Howrah, Hooghly, Kolkata, north 24 Parganas, Haldia, Darjeeling, Kalimpong Districts on 26th May and heavy rain at isolated places in Jhargram, west Medinipur, Bankura, Purulia, west Bardhaman, Bhirbhum, Malda, Darjeeling, Kalimpong, Jalpaiguri on 27th May.

Jharkhand: Light to moderate rainfall at most places with heavy rainfall at isolated places on 25th May, heavy to very heavy rainfall and extremely heavy falls at isolated places on 26th & 27th May.

Bihar: Light to moderate rainfall at most places with heavy to very heavy rainfall and extremely heavy falls at isolated places on 27th May and isolated heavy to very heavy falls on 28th May.

Assam & Meghalaya: Light to moderate rainfall at most places with heavy to very heavy rainfall at isolated places on 25th & 26th May.

(ii) Wind warning:

- Gale winds speed reaching 105-115 kmph gusting to 125 kmph is prevailing over major parts of central Bay of Bengal and adjoining north Bay of Bengal and would increase gradually becoming 125-135 gusting to 140 kmph from today evening.
- Squally wind speed reaching 55-65 kmph gusting 75 kmph is prevailing over North Bay of Bengal and along and off north Andhra Pradesh-Odisha-West Bengal-Bangladesh coasts. It would further increase becoming 65-75 kmph gusting to 85 kmph over northwest Bay of Bengal and along & off north Odisha and adjoining West Bengal coasts including Jagatsinghpur, Kendrapara, Puri, Bhadrak, Balasore of Odisha and east Medinipur, south 24 Parganas, Kolkata districts of West Bengal from

- 25th May evening. Squally wind speed reaching 40-50 kmph gusting 60 kmph would prevail over Ganjam, Khurda, Cuttack, Jajpur & Mayurbhanj Districts of Odisha and Howrah, Hooghly, north 24 Parganas Districts of West Bengal from 25th evening.
- It would further increase becoming gale wind speed 155-165 kmph gusting to 185 kmph over northwest Bay of Bengal and along & off north Odisha and adjoining West Bengal coasts including Jagatsinghpur, Kendrapara, Bhadrak, from early morning of 26th May and will extend to Balasore district of Odisha from the forenoon of 26th May, 120-130 kmph gusting to 145 kmph over Mayurbhanj district of Odisha from early morning of 26th May. Gale wind speed reaching 80-90 kmph gusting to 100 kmph would prevail over Puri, Cuttack, Khurda, Jajpur and Nayagarh districts of Odisha during same period. The wind speed reaching 60-80 kmph gusting to 90 kmph would prevail along and off Ganjam and remaining interior districts of north Odisha
- Squally wind speed reaching 60-80 kmph gusting to 90 kmph would prevail over Ganjam, Dhenkanal and Keonjhar districts of Odisha and Bankura, Purulia, Howrah, Hooghly, Nadia & Burdhaman districts of Wet Bengal from 26th early hours. Squally wind speed reaching 50-60 kmph gusting to 70 kmph would prevail over Angul, Deogarh & Sundergarh districts of Odisha, Birbhum & Murshidabad districts of West Bengal and Srikakulam, Vijayanagaram & Vishakhapatnam districts of Andhra Pradesh during same period.
- 40-50 kmph gusting 60 kmph is very likely to prevail over south Jharkhand from 26th forenoon and increase gradually becoming 90-120 kmph gusting to 130 kmph over southeast Jharkhand and 70-80 kmph gusting to 90 kmph over southwest Jharkhand during 26th evening / night.
- Squally wind speed reaching 50-65 kmph gusting to 70 kmph would prevail over Kendrapara, Bhadrak, Balasore, Keonjhargarh, Mayurbhanj, Deogarh, Sundergarh Districts of Odisha and west Medinipur, Jhargram, Bankura, Purulia Districts of West Bengal on 27th.

(iii) Sea condition

 Sea condition is High to Very High over northwest & adjoining central Bay of Bengal. It is very likely to become Very High to Phenomenal over north & adjoining central Bay of Bengal, and along & off north Andhra Pradesh-Odisha–West Bengal-Bangladesh coasts from 25th evening to 26th May evening.

(iv) Fishermen Warning

 The fishermen are advised not to venture into central Bay of Bengal till 26th May afternoon and into north Bay of Bengal and along & off north Andhra Pradesh-Odisha-West Bengal-Bangladesh coasts during 25th – 26th May.

(v) Storm surge warning.

Tidal waves of height 2-4 meters above astronomical tide are likely to inundate low lying low laying areas of Balasore, Bhadrak and about 2 meters above astronomical tide are likely to inundate low lying areas of Medinipur, South 24 Parganas, Kendrapara & Jagatsinghpur Districts around the time of landfall.

<u>Damage Expected for coastal districts of North Odisha, West Bengal and adjoining interior districts of these states</u>:

- ❖ Total destruction of thatched houses/ extensive damage to kutcha houses. Some damage to pucca houses.
- Potential threat from flying objects.
- Bending/ uprooting of power and communication poles.
- Major damage to Kutcha and and Pucca roads.
- Flooding of escape routes.
- Disruption of railways, overhead power lines and signalling systems.
- Widespread damage to standing crops, plantations, orchards, falling of green coconuts and tearing of palm fronds.
- Blowing down of bushy trees like mango.
- Small boats, country crafts may get detached from moorings.

Visibility severely affected

Action Suggested for coastal districts of North Odisha, West Bengal and adjoining interior districts of these states:

- Suspension of fishing operation and movement of ships in disturbed areas.
- > Ports along the east coast of India may take necessary pre-cautions.
- Naval base operations may maintain necessary pre-cautions
- Tourism activities may be restricted over these areas.
- ➤ Mobilise evacuation from coastal areas of West Bengal & North Odisha.
- > Judicious regulation of rail and road traffic.
- > People in affected areas to remain indoors.
- Preparatory action before the cyclones

The next bulletin will be issued at 1730 hrs IST of today, the 25th May, 2021.

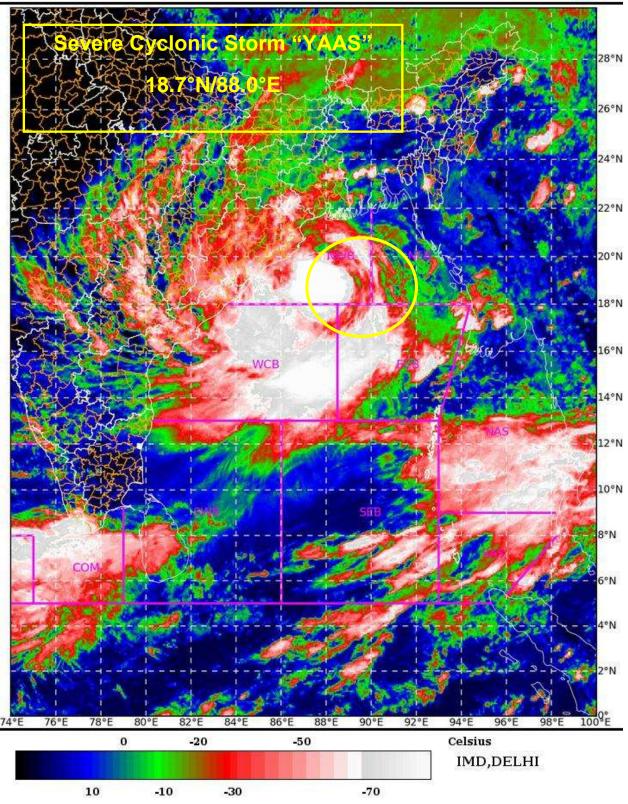
(Sunitha Devi. S) Scientist-F, RSMC, New Delhi

Copy to: ACWC Kolkata/ Chennai/ CWC Bhubaneswar/CWC Visakhapatnam

SAT : INSAT-3D IMG IMG_TIR1_TEMP 10.8 um 25-05-2021/(0800 to 0827) GMT 25-05-2021/(1330 to 1357) IST

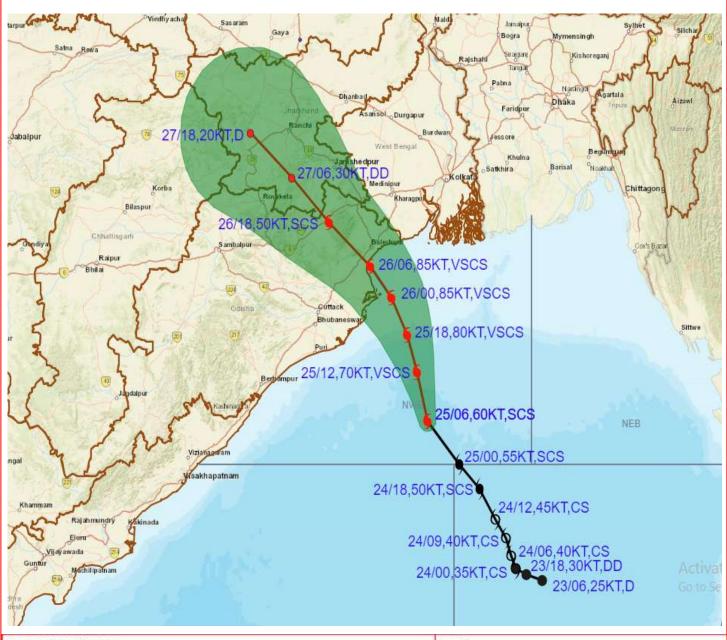


L1C Mercator





OBSERVED AND FORECAST TRACK ALONGWITH CONE OF UNCERTAINITY OF SEVERE CYCLONIC STORM "YAAS" OVER NORTHWEST & ADJOINING WESTCENTRAL BAY OF BENGAL BASED ON 0600 UTC OF 25th MAY, 2021



DATE/TIME IN UTC IST=UTC + 0530

L: LOW PRESSURE AREA

WML: WELL MARKED LOW PRESSURE AREA

D: DEPRESSION (17-27 KT)


DD: DEEP DEPRESSION (28-33 KT) CS: CYCLONIC STORM (34-47 KT)

SCS: SEVERE CYCLONIC STORM (48-63KT)

VSCS: VERY SEVERE CYCLONIC STORM (64-89 KT)

ESCS: EXTREMELY SEVERE CYCLONIC STORM (90-119 KT)

Sucs: SUPER CYCLONIC STORM (2 120 KT)

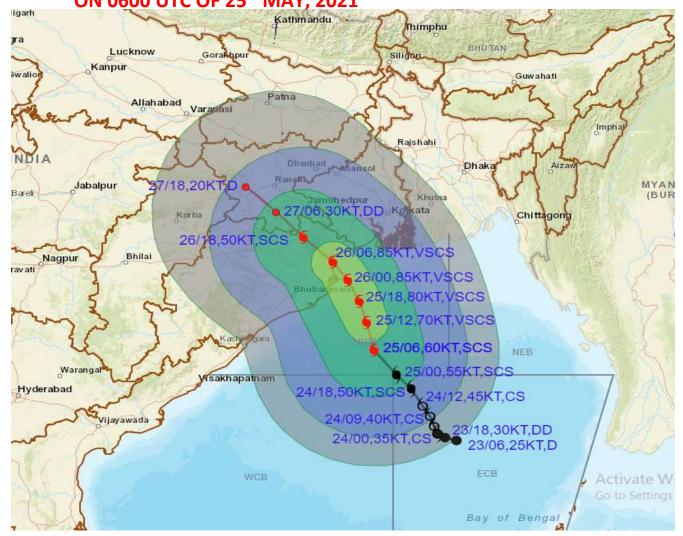


CONE OF UNCERTAINTY



OBSERVED AND FORECAST TRACK ALONGWITH QUADRANT WIND DISTRIBUTION OF SEVERE CYCLONIC STORM "YAAS" **OVFR** NORTHWEST & ADJOINING WESTCENTRAL BAY OF BENGAL BASED

ON 0600 UTC OF 25th MAY, 2021



DATE/TIME IN UTC IST=UTC + 0530

L: LOW PRESSURE AREA

WML: WELL MARKED LOW PRESSURE AREA

D: DEPRESSION (17-27 KT)

DD: DEEP DEPRESSION (28-33 KT) CS: CYCLONIC STORM (34-47 KT)

SCS: SEVERE CYCLONIC STORM (48-63KT)

VSCS: VERY SEVERE CYCLONIC STORM (64-89 KT)

ESCS: EXTREMELY SEVERE CYCLONIC STORM (90-119 KT)

Sucs: SUPER CYCLONIC STORM € 120 KT)

•	LESS THAN 34 KT
	34-47 KT
- 4	≥ 48 KT
	OBSERVED TRACK
	FORECAST TRACK
	CONE OF UNCERTAINTY
ARE	A OF MAXIMUM SUSTAINED WIND SPEE

ED:

28-33 KT (52-61 KMPH) 34-49 KT (62-91 KMPH)

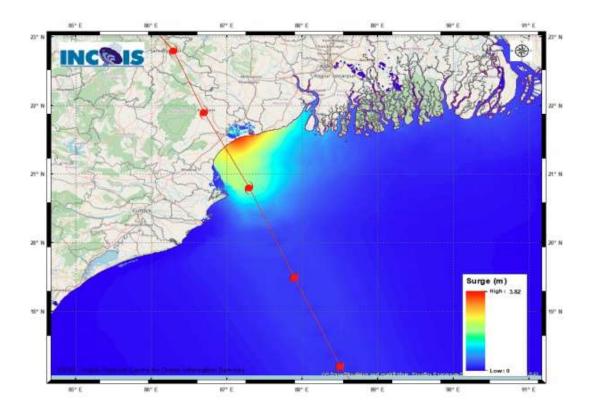
50-63 KT (92-117 KMPH)

≥ 64 KT (≥118 KMPH)

IMPACT	OVER	THE	SEA

MSW (knot/kmph)	Impact	Action		
28-33 (52-61)	Very rough seas	Total suspension of fishing operations		
34-49 (62-91)	High to very high seas	Total suspension of fishing operations		
50-63 (92-117)	Very high seas	Total suspension of fishing operations		
≥ 64 (≥118)	Phenomenal	Total suspension of fishing operations		

Storm Surge Forecast around the time of Landfall:



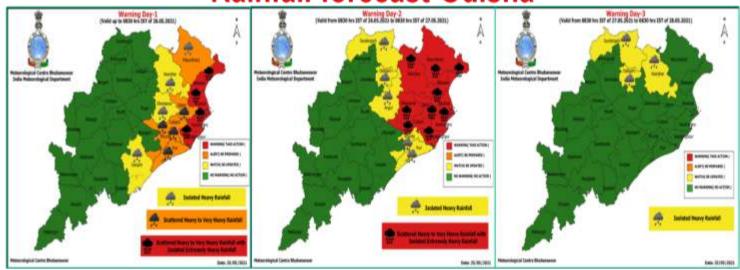
STORM SURGE HEIGHT INFORMATION:

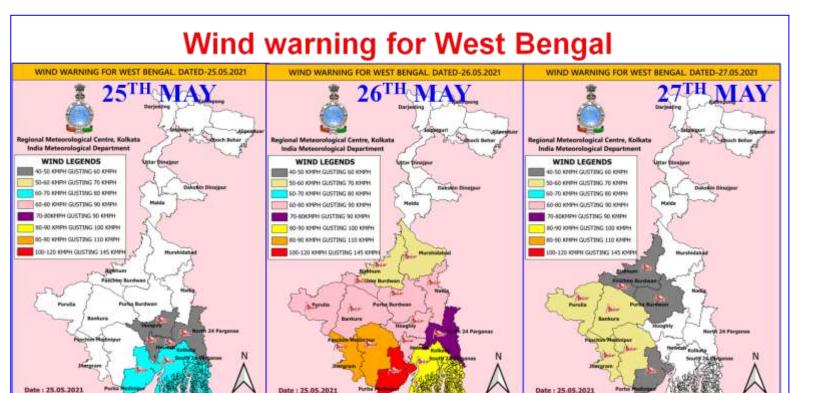
* The below listed surge heights are over and above astronomical tide.

MANDAL/TALUK	DISTRICT	STATE / UNION TERRITORY	NEAREST PLACE OF HABITATION	STORM SURGE (m)	EXPECTED INUNDATION EXTENT (km)
Baleshwar	Baleshwar	Odisha	Kumbhirgari	2.1-3.8	Upto 2.33
Basirhat	North 24 Parganas	West Bengal	Amlamethi	0.5-0.9	Upto 0.37
Bhadrak	Bhadrak	Odisha	Mohanpur	0.9-2.1	Upto 7.02
Diamond Harbour	South 24 Parganas	West Bengal	Pashchim Bhabanipur	0.5-1.1	Upto 0.78
Kanthi	Purba Medinipur	West Bengal	Safar Chata	0.5-2.9	Upto 1.50
Kendraparha	Kendrapara	Odisha	Tikayat Nagar	0.5-1.5	Upto 2.64
Tamluk	Purba Medinipur	West Bengal	Jamitta	0.5-1.3	Upto 0.42
Uluberiya	Haora	West Bengal	Orphuli	0.5-0.8	Upto 0.44



Rainfall forecast Odisha





Wind warning for Odisha

