

(Earth System Science Organisation, Ministry of Earth Sciences)

FROM: INDIA METEOROLOGICAL DEPARTMENT (Fax No. 24699216/24623220)

To: CONTROL ROOM, NDM, MINISTRY OF HOME AFFAIRS (FAX.NO. 23093750) CONTROL ROOM NDMA (FAX.NO. 26701729) CABINET SECRETARIAT (FAX.NO.23793144) PS TO HON'BLE MINISTER FOR S & T AND EARTH SCIENCES (FAX NO.23316745) SECRETARY, MoES, (Fax No. 24629777) SECRETARY, DST (Fax No. 26863847/-2418) H.Q. (INTEGRATED DEFENCE STAFF AND CDS) (FAX NO. 23005137/23005147) DIRECTOR GENERAL, DOORDARSHAN (23385843) **DIRECTOR GENERAL, AIR (25843825)** PIB MoES (FAX NO. 23389042) UNI (FAX NO. 23355841) D.G. NATIONAL DISASTER RESPONSE FORCE (NDRF) (FAX No. 26105912) CHIEF SECRETARY, GOVT. OF MAHARASTRA (FAX NO. 022- 22028594, 22822626) CHIEF SECRETARY, GOVT. OF GOA (FAX NO. 0832-2415201) CHIEF SECRETARY, GOVT. OF KARNATAKA (FAX NO. 080-22258913) CHIEF SECRETARY, GOVT. OF GUJARAT (FAX NO. 079-23250305) CHIEF SECRETARY, GOVT. OF KERALA (FAX NO.0471-2327176) ADMINISTRATOR, UNION TERRITORY OF LAKSHADWEEP (04896-262184) ADMINISTRATOR, UNION TERRITORY OF DAMAN & DIU AND DADRA NAGAR HAVELI (0260-2230775)

Time of issue: 1130 hours IST

Dated: 28.10.2015


Bulletin No.: ARB04/2015/01

Sub: Depression over southeast Arabian Sea.

Latest satellite imagery and available observations indicate that a **Depression** has formed over southeast Arabian Sea and adjoining areas of southwest and central Arabian sea and lay centered at 0830 hrs. IST of today, the 28th October 2015 near latitude 11.5°N and longitude 65.0°E about 1200 km southwest of Mumbai and about 1320 km southeast of Salalah (Oman). It would move north-northwest wards and intensify into a Deep depression during next 24 hrs. and into a cyclonic storm during subsequent 24 hrs. It would then move westwards towards Yemen and adjoining Oman coast.

As the system is expected to move away from the Indian coast, no adverse weather is expected along and off west coast of India. However, the fishermen over Lakshadweep area are advised to be cautious while venturing into the sea during next 24 hours.

Next bulletin will be issued at 2030 hrs IST of today, the 28th October, 2015







(Earth System Science Organisation, Ministry of Earth Sciences)

FROM: INDIA METEOROLOGICAL DEPARTMENT (Fax No. 24699216/24623220)

To: CONTROL ROOM, NDM, MINISTRY OF HOME AFFAIRS (FAX.NO. 23093750) CONTROL ROOM NDMA (FAX.NO. 26701729) CABINET SECRETARIAT (FAX.NO.23793144) PS TO HON'BLE MINISTER FOR S & T AND EARTH SCIENCES (FAX NO.23316745) SECRETARY, MoES, (Fax No. 24629777) SECRETARY, DST (Fax No. 26863847/-2418) H.Q. (INTEGRATED DEFENCE STAFF AND CDS) (FAX NO. 23005137/23005147) DIRECTOR GENERAL, DOORDARSHAN (23385843) **DIRECTOR GENERAL, AIR (25843825)** PIB MoES (FAX NO. 23389042) UNI (FAX NO. 23355841) D.G. NATIONAL DISASTER RESPONSE FORCE (NDRF) (FAX No. 26105912) CHIEF SECRETARY, GOVT. OF MAHARASTRA (FAX NO. 022- 22028594, 22822626) CHIEF SECRETARY, GOVT. OF GOA (FAX NO. 0832-2415201) CHIEF SECRETARY, GOVT. OF KARNATAKA (FAX NO. 080-22258913) CHIEF SECRETARY, GOVT. OF GUJARAT (FAX NO. 079-23250305) CHIEF SECRETARY, GOVT. OF KERALA (FAX NO.0471-2327176) ADMINISTRATOR, UNION TERRITORY OF LAKSHADWEEP (04896-262184) ADMINISTRATOR, UNION TERRITORY OF DAMAN & DIU AND DADRA NAGAR HAVELI (0260-2230775)

Time of issue: 1930 hours IST

Dated: 28.10.2015

Bulletin No.: ARB04/2015/02

Sub: Deep Depression over eastcentral and adjoining westcentral and south Arabian Sea.

The **Depression** over southeast Arabian Sea and adjoining areas of southwest and central Arabian Sea moved north-northwestwards and intensified into a **Deep Depression** and lay centered at 1730 hrs IST of today, the 28th October 2015 over east central and adjoining westcentral and south Arabian Sea near Latitude 12.5°N and longitude 64.7°E, about 1350 km southwest of Mumbai and about 1250 km southeast of Salalah (Oman). It would move north-northwestwards and intensify into a Cyclonic Storm during next 24 hours. It would then move westwards towards Yemen and adjoining Oman coast.

As the system is expected to move away from the Indian coast, no adverse weather is expected along and off west coast of India. However, the fishermen over Lakshadweep area are advised to be cautious while venturing into the sea during next 24 hours.

| Date/Time(IST) | Position (Lat. ⁰N/ long. ⁰E) | Maximum sustained surface wind speed (kmph) | Category of cyclonic disturbance |
|-----------------|---------------------------------|--|-------------------------------------|
| 28-10-2015/1730 | 12.5/64.7 | 50-60 gusting to 70 | Deep Depression |
| 28-10-2015/2330 | 12.7/64.5 | 55-65 gusting to 75 | Deep Depression |
| 29-10-2015/0530 | 13.0/64.3 | 60-70 gusting to 80 | Cyclonic Storm |
| 29-10-2015/1130 | 13.4/63.8 | 65-75 gusting to 85 | Cyclonic Storm |
| 29-10-2015/1730 | 13.8/63.4 | 70-80 gusting to 90 | Cyclonic Storm |
| 30-10-2015/0530 | 14.0/62.5 | 90-100 gusting to 110 | Severe Cyclonic Storm |
| 30-10-2015/1730 | 14.0/61.4 | 100-110 gusting to 120 | Severe Cyclonic Storm |
| 31-10-2015/0530 | 14.1/60.2 | 110-120 gusting to 130 | Severe Cyclonic Storm |
| 31-10-2015/1730 | 14.2/58.9 | 110-120 gusting to 130 | Severe Cyclonic Storm |
| 01-11-2015/0530 | 14.3/58.0 | 110-120 gusting to 130 | Severe Cyclonic Storm |
| 01-11-2015/1730 | 14.4/56.8 | 110-120 gusting to 130 | Severe Cyclonic Storm |

| 02-11-2015/0530 | 14.5/55.6 | 110-120 gusting to 130 | Severe Cyclonic Storm |
|-----------------|-----------|------------------------|-----------------------|
| 02-11-2015/1730 | 14.6/54.4 | 110-120 gusting to 130 | Severe Cyclonic Storm |

Next bulletin will be issued at 1130 hrs IST of 29th October, 2015





(Earth System Science Organisation, Ministry of Earth Sciences)

FROM: INDIA METEOROLOGICAL DEPARTMENT (Fax No. 24699216/24623220)

To: CONTROL ROOM, NDM, MINISTRY OF HOME AFFAIRS (FAX.NO. 23093750) CONTROL ROOM NDMA (FAX.NO. 26701729) CABINET SECRETARIAT (FAX.NO.23793144) PS TO HON'BLE MINISTER FOR S & T AND EARTH SCIENCES (FAX NO.23316745) SECRETARY, MoES, (Fax No. 24629777) SECRETARY, DST (Fax No. 26863847/-2418) H.Q. (INTEGRATED DEFENCE STAFF AND CDS) (FAX NO. 23005137/23005147) **DIRECTOR GENERAL, DOORDARSHAN (23385843) DIRECTOR GENERAL, AIR (25843825)** PIB MoES (FAX NO. 23389042) UNI (FAX NO. 23355841) D.G. NATIONAL DISASTER RESPONSE FORCE (NDRF) (FAX No. 26105912) CHIEF SECRETARY, GOVT. OF MAHARASTRA (FAX NO. 022- 22028594, 22822626) CHIEF SECRETARY, GOVT. OF GOA (FAX NO. 0832-2415201) CHIEF SECRETARY, GOVT. OF KARNATAKA (FAX NO. 080-22258913) CHIEF SECRETARY, GOVT. OF GUJARAT (FAX NO. 079-23250305) CHIEF SECRETARY, GOVT. OF KERALA (FAX NO.0471-2327176) ADMINISTRATOR, UNION TERRITORY OF LAKSHADWEEP (04896-262184) ADMINISTRATOR, UNION TERRITORY OF DAMAN & DIU AND DADRA NAGAR HAVELI (0260-2230775)

Time of issue: 0830 hours IST

Dated: 29.10.2015

Bulletin No.: ARB04/2015/03

Sub: Cyclonic storm 'Chapala' over eastcentral and adjoining westcentral & south Arabian Sea.

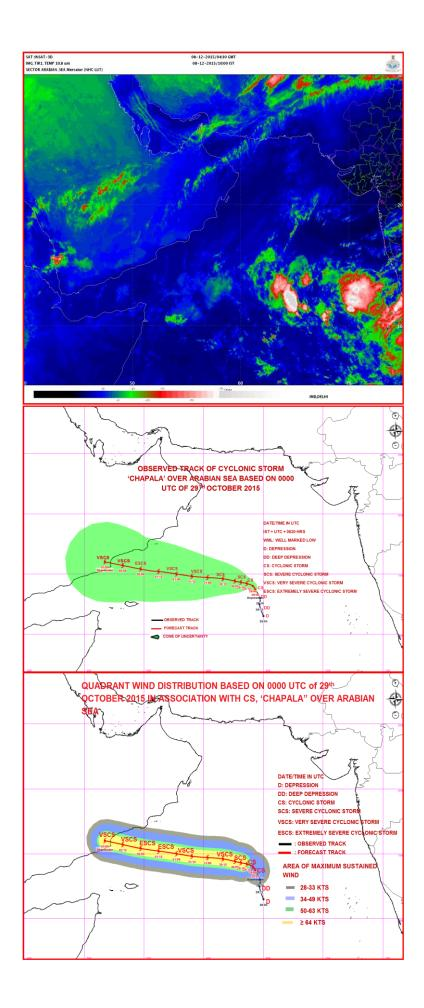
The **Deep Depression** over eastcentral and adjoining areas of westcentral and south Arabian Sea moved north-northwestwards with a speed of about 10kmph during past 12 hours and intensified into a **Cyclonic storm**, '**Chapala**' and lay centered at 0530 hrs IST of today, the 29th October 2015 over eastcentral and adjoining westcentral and south Arabian Sea near Latitude 13.7°N and longitude 64.3°E, about 1080 km southwest of Mumbai and about 1150 km east-southeast of Salalah (Oman). It would move north-northwestwards and intensify into a severe cyclonic Storm during next 24 hours. It would then move westwards towards Yemen and adjoining Oman coast.

As the system is expected to move away from the Indian coast, no adverse weather is expected along and off west coast of India.

| Date/time(IST) | Position | Maximum sustained surface | Category of cyclonic |
|-----------------|---|---------------------------|----------------------------|
| | (lat. ^⁰ N/ long. ^⁰ E) | Wind speed (kmph) | Disturbance |
| 29-10-2015/0530 | 13.7/64.3 | 60-70 gusting to 80 | Cyclonic storm |
| 29-10-2015/1130 | 14.0/64.1 | 70-80 gusting to 90 | Cyclonic storm |
| 29-10-2015/1730 | 14.2/63.6 | 80-90 gusting to 90 | Cyclonic storm |
| 29-10-2015/2330 | 14.3/63.1 | 90-100 gusting to 110 | Severe cyclonic storm |
| 30-10-2015/0530 | 14.4/62.6 | 100-110 gusting to 120 | Severe cyclonic storm |
| 30-10-2015/1730 | 14.6/61.6 | 120-130 gusting to 145 | Very severe cyclonic storm |
| 31-10-2015/0530 | 14.7/60.3 | 130-140 gusting to 155 | Very severe cyclonic storm |
| 31-10-2015/1730 | 14.8/59.0 | 150-160 gusting to 175 | Very severe cyclonic storm |
| 01-11-2015/0530 | 15.0/57.7 | 160-170 gusting to 185 | Very severe cyclonic storm |

| 01-11-2015/1730 | 15.2/56.2 | 170-180 gusting to 195 | Extremely severe cyclonic storm |
|-----------------|-----------|------------------------|---------------------------------|
| 02-11-2015/0530 | 15.4/54.7 | 170-180 gusting to 195 | Extremely severe cyclonic storm |
| 02-11-2015/1730 | 15.7/53.2 | 160-170 gusting to 185 | Very severe cyclonic storm |
| 03-11-2015/0530 | 16.0/51.7 | 140-150 gusting to 165 | Very severe cyclonic storm |

Next bulletin will be issued at 1130 hrs IST of 29th October, 2015





(Earth System Science Organisation, Ministry of Earth Sciences)

FROM: INDIA METEOROLOGICAL DEPARTMENT (Fax No. 24699216/24623220)

To: CONTROL ROOM, NDM, MINISTRY OF HOME AFFAIRS (FAX.NO. 23093750) CONTROL ROOM NDMA (FAX.NO. 26701729) CABINET SECRETARIAT (FAX.NO.23793144) PS TO HON'BLE MINISTER FOR S & T AND EARTH SCIENCES (FAX NO.23316745) SECRETARY, MoES, (Fax No. 24629777) SECRETARY, DST (Fax No. 26863847/-2418) H.Q. (INTEGRATED DEFENCE STAFF AND CDS) (FAX NO. 23005137/23005147) **DIRECTOR GENERAL, DOORDARSHAN (23385843) DIRECTOR GENERAL, AIR (25843825)** PIB MoES (FAX NO. 23389042) UNI (FAX NO. 23355841) D.G. NATIONAL DISASTER RESPONSE FORCE (NDRF) (FAX No. 26105912) CHIEF SECRETARY, GOVT. OF MAHARASTRA (FAX NO. 022- 22028594, 22822626) CHIEF SECRETARY, GOVT. OF GOA (FAX NO. 0832-2415201) CHIEF SECRETARY, GOVT. OF KARNATAKA (FAX NO. 080-22258913) CHIEF SECRETARY, GOVT. OF GUJARAT (FAX NO. 079-23250305) CHIEF SECRETARY, GOVT. OF KERALA (FAX NO.0471-2327176) ADMINISTRATOR, UNION TERRITORY OF LAKSHADWEEP (04896-262184) ADMINISTRATOR, UNION TERRITORY OF DAMAN & DIU AND DADRA NAGAR HAVELI (0260-2230775)

Time of issue: 1130 hours IST

Dated: 29.10.2015

Bulletin No.: ARB04/2015/04

Sub: Cyclonic storm 'Chapala' over eastcentral and adjoining westcentral & south Arabian Sea.


The **Cyclonic storm**, '**Chapala**' over eastcentral and adjoining areas of westcentral & south Arabian Sea moved northwestwards with a speed of about 10 kmph during past 6 hours and lay centered at 0830 hrs IST of today, the 29th October 2015 over eastcentral and adjoining westcentral & south Arabian Sea near Latitude 13.8°N and longitude 64.2°E, about 1090 km southwest of Mumbai and about 1140 km east-southeast of Salalah (Oman). It would move northwestwards during next 6 hours and then move westwards towards Yemen and adjoining Oman coast. It would intensify into a severe cyclonic Storm during next 24 hours and into a very severe cyclonic storm in subsequent 12 hours.

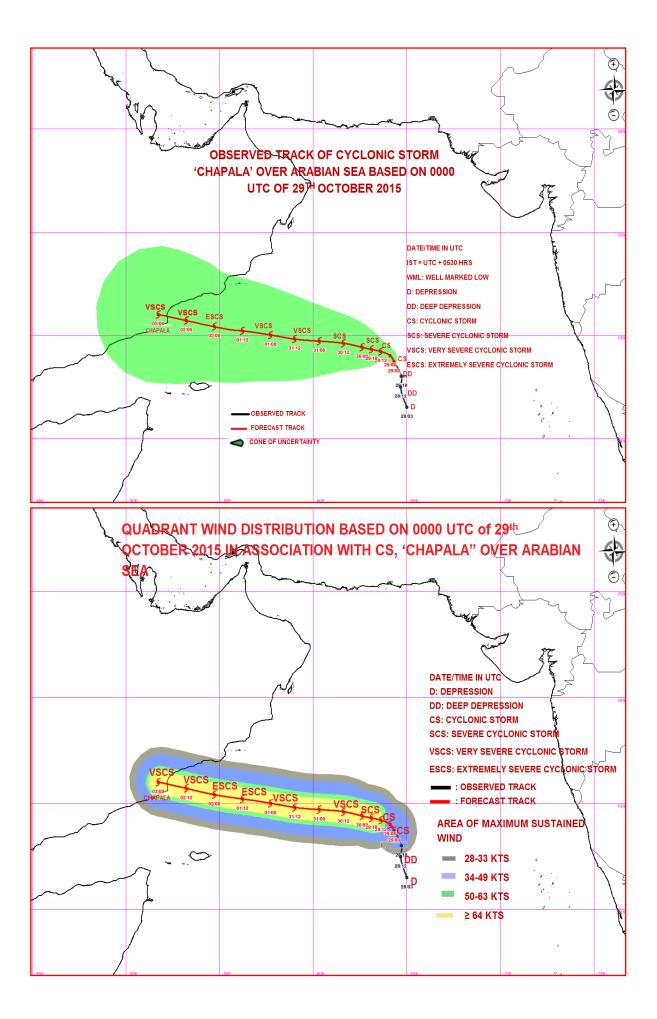
As the system is expected to move away from the Indian coast, no adverse weather is expected along and off west coast of India.

| Date/time(IST) | Position (lat. ⁰N/ long. ⁰E) | Maximum sustained surface Wind speed (kmph) | Category of cyclonic Disturbance |
|-----------------|---------------------------------|--|-------------------------------------|
| 29-10-2015/0830 | 13.8/64.2 | 60-70 gusting to 80 | Cyclonic storm |
| 29-10-2015/1130 | 14.0/64.1 | 70-80 gusting to 90 | Cyclonic storm |
| 29-10-2015/1730 | 14.2/63.6 | 80-90 gusting to 90 | Cyclonic storm |
| 29-10-2015/2330 | 14.3/63.1 | 90-100 gusting to 110 | Severe cyclonic storm |
| 30-10-2015/0530 | 14.4/62.6 | 100-110 gusting to 120 | Severe cyclonic storm |
| 30-10-2015/1730 | 14.6/61.6 | 120-130 gusting to 145 | Very severe cyclonic storm |
| 31-10-2015/0530 | 14.7/60.3 | 130-140 gusting to 155 | Very severe cyclonic storm |
| 31-10-2015/1730 | 14.8/59.0 | 150-160 gusting to 175 | Very severe cyclonic storm |
| 01-11-2015/0530 | 15.0/57.7 | 160-170 gusting to 185 | Very severe cyclonic storm |
| 01-11-2015/1730 | 15.2/56.2 | 170-180 gusting to 195 | Extremely severe cyclonic |

| | | | storm |
|-----------------|-----------|------------------------|----------------------------|
| 02-11-2015/0530 | 15.4/54.7 | 170-180 gusting to 195 | Extremely severe cyclonic |
| | | | storm |
| 02-11-2015/1730 | 15.7/53.2 | 160-170 gusting to 185 | Very severe cyclonic storm |
| 03-11-2015/0530 | 16.0/51.7 | 140-150 gusting to 165 | Very severe cyclonic storm |

Next bulletin will be issued at 2030 hrs IST of 29th October, 2015







(Earth System Science Organisation, Ministry of Earth Sciences)

FROM: INDIA METEOROLOGICAL DEPARTMENT (Fax No. 24699216/24623220)

To: CONTROL ROOM, NDM, MINISTRY OF HOME AFFAIRS (FAX.NO. 23093750) CONTROL ROOM NDMA (FAX.NO. 26701729) CABINET SECRETARIAT (FAX.NO.23793144) PS TO HON'BLE MINISTER FOR S & T AND EARTH SCIENCES (FAX NO.23316745) SECRETARY, MoES, (Fax No. 24629777) SECRETARY, DST (Fax No. 26863847/-2418) H.Q. (INTEGRATED DEFENCE STAFF AND CDS) (FAX NO. 23005137/23005147) DIRECTOR GENERAL, DOORDARSHAN (23385843) **DIRECTOR GENERAL, AIR (25843825)** PIB MoES (FAX NO. 23389042) UNI (FAX NO. 23355841) D.G. NATIONAL DISASTER RESPONSE FORCE (NDRF) (FAX No. 26105912) CHIEF SECRETARY, GOVT. OF MAHARASTRA (FAX NO. 022- 22028594, 22822626) CHIEF SECRETARY, GOVT. OF GOA (FAX NO. 0832-2415201) CHIEF SECRETARY, GOVT. OF KARNATAKA (FAX NO. 080-22258913) CHIEF SECRETARY, GOVT. OF GUJARAT (FAX NO. 079-23250305) CHIEF SECRETARY, GOVT. OF KERALA (FAX NO.0471-2327176) ADMINISTRATOR, UNION TERRITORY OF LAKSHADWEEP (04896-262184) ADMINISTRATOR, UNION TERRITORY OF DAMAN & DIU AND DADRA NAGAR HAVELI (0260-2230775)

Time of issue: 1930 hours IST

Dated: 29.10.2015

Bulletin No.: ARB04/2015/05

Sub: Severe Cyclonic storm 'Chapala' over westcentral and adjoining eastcentral Arabian Sea.


The **Cyclonic storm**, **'Chapala'** over westcentral and adjoining eastcentral Arabian Sea moved west-northwestwards with a speed of about 12 kmph during past 6 hours and intensified into a **Severe Cyclonic Storm** and lay centered at 1730 hrs IST of today, the 29th October 2015 over near Latitude 14.1°N and longitude 63.3°E, about 1150 km west-southwest of Mumbai and about 1040 km east-southeast of Salalah (Oman). It would move west-northwestwards and intensify into a very severe cyclonic storm during next 12 hours. It would cross north Yemen and adjoining Oman coast as a very severe cyclonic storm between Latitude 15.0°N and 17.0°N around 2330 hrs IST of 2 November.

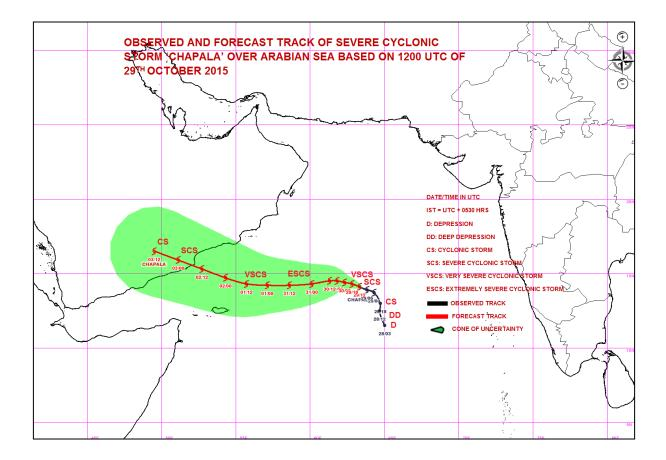
As the system would move away from the Indian coast, no adverse weather is expected along and off west coast of India.

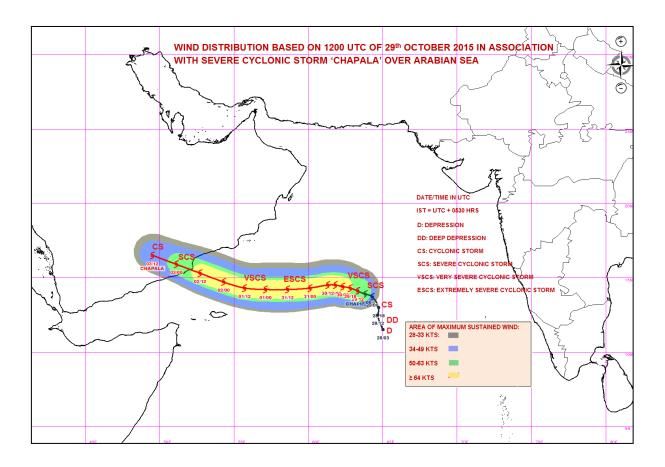
Maximum sustained surfac Date/time(IST) Position Category of cyclonic (lat. ⁰N/ long. ⁰E) Wind speed (kmph) Disturbance 29-10-2015/1730 14.1/63.3 95-105 gusting to 115 Severe Cyclonic storm 29-10-2015/2330 14.3/62.8 105-115 gusting to 125 Severe cyclonic storm 30-10-2015/0530 14.4/62.3 115-125 gusting to 140 Very severe cyclonic storm 30-10-2015/1130 14.5/61.8 125-135 gusting to 150 Very severe cyclonic storm 30-10-2015/1730 135-145 gusting to 160 Very severe cyclonic storm 14.5/61.3 31-10-2015/0530 155-165 gusting to 180 14.3/60.1 Very severe cyclonic storm 31-10-2015/1730 14.2/58.6 170-180 gusting to 195 Extremely severe cyclonic storm 01-11-2015/0530 170-180 gusting to 195 14.2/57.1 Extremely severe cyclonic storm 01-11-2015/1730 14.3/55.7 160-170 gusting to 185 Very severe cyclonic storm 02-11-2015/0530 14.7/54.3 150-160 gusting to 175 Very severe cyclonic storm

| 02-11-2015/1730 | 15.3/52.7 | 140-150 gusting to 165 | Very severe cyclonic storm |
|-----------------|-----------|------------------------|----------------------------|
| 03-11-2015/0530 | 15.9/51.1 | 110-120 gusting to 135 | Severe Cyclonic storm |
| 03-11-2015/1730 | 16.5/49.5 | 60-70 gusting to 80 | Cyclonic storm |

Next bulletin will be issued at 1130 hrs IST of 30th October, 2015









(Earth System Science Organisation, Ministry of Earth Sciences)

FROM: INDIA METEOROLOGICAL DEPARTMENT (Fax No. 24699216/24623220)

To: CONTROL ROOM, NDM, MINISTRY OF HOME AFFAIRS (FAX.NO. 23093750) CONTROL ROOM NDMA (FAX.NO. 26701729) CABINET SECRETARIAT (FAX.NO.23793144) PS TO HON'BLE MINISTER FOR S & T AND EARTH SCIENCES (FAX NO.23316745) SECRETARY, MoES, (Fax No. 24629777) SECRETARY, DST (Fax No. 26863847/-2418) H.Q. (INTEGRATED DEFENCE STAFF AND CDS) (FAX NO. 23005137/23005147) DIRECTOR GENERAL, DOORDARSHAN (23385843) **DIRECTOR GENERAL, AIR (25843825)** PIB MoES (FAX NO. 23389042) UNI (FAX NO. 23355841) D.G. NATIONAL DISASTER RESPONSE FORCE (NDRF) (FAX No. 26105912) CHIEF SECRETARY, GOVT. OF MAHARASTRA (FAX NO. 022- 22028594, 22822626) CHIEF SECRETARY, GOVT. OF GOA (FAX NO. 0832-2415201) CHIEF SECRETARY, GOVT. OF KARNATAKA (FAX NO. 080-22258913) CHIEF SECRETARY, GOVT. OF GUJARAT (FAX NO. 079-23250305) CHIEF SECRETARY, GOVT. OF KERALA (FAX NO.0471-2327176) ADMINISTRATOR, UNION TERRITORY OF LAKSHADWEEP (04896-262184) ADMINISTRATOR, UNION TERRITORY OF DAMAN & DIU AND DADRA NAGAR HAVELI (0260-2230775)

Time of issue: 1100 hours IST

Dated: 30.10.2015

Bulletin No.: ARB04/2015/06

Sub: Severe Cyclonic storm 'Chapala' intensified into Extremely Severe Cyclonic storm


The **severe cyclonic storm**, **'Chapala'** over westcentral and adjoining eastcentral Arabian Sea moved west-northwestwards, rapidly intensified into a **very severe cyclonic storm** at 2330 hours IST of 29th October and further into an **extremely severe cyclonic storm** at 0830 hrs IST of today, the 30th October 2015 and lay centered over westcentral Arabian Sea near latitude 14.3°N and longitude 61.5°E, about 1320 km west-southwest of Mumbai and about 850 km east-southeast of Salalah (Oman). It would move westwards, intensify further into a **super cyclonic storm** during next 24 hours and cross north Yemen and adjoining Oman coast between Latitude 15.0°N and 16.0°N around midnight of 2nd November, 2015. Due to entrainment of dry air and lower Ocean thermal energy over Gulf of Aden and adjoining westcentral Arabian Sea off Yemen and Oman coast, there is possibility of slight weakening of the system before the landfall over north Yemen and adjoining Oman coast.

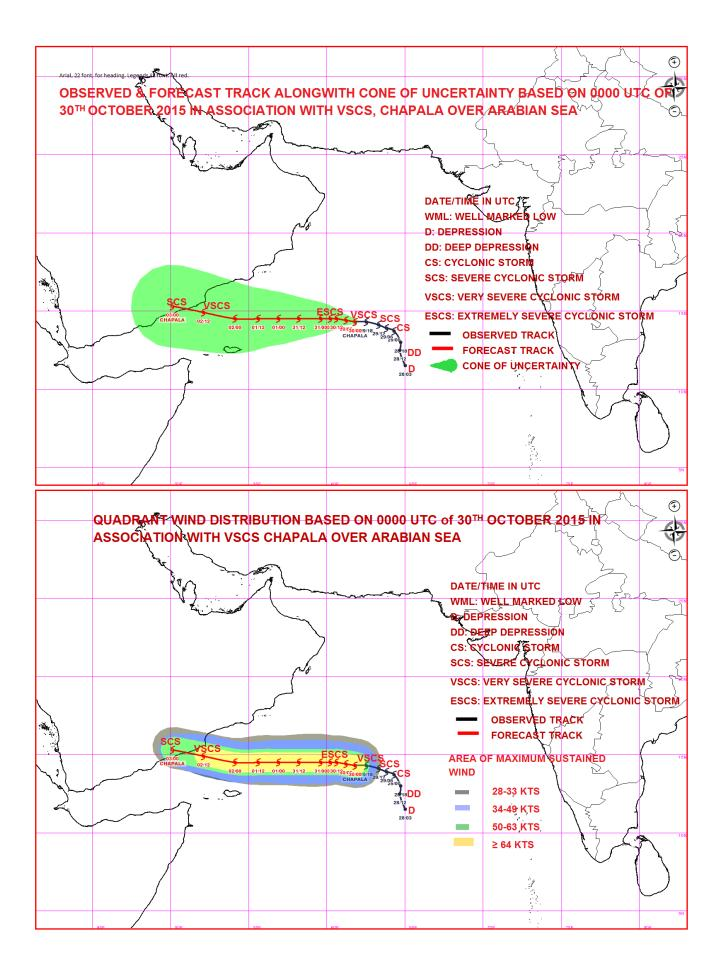
As the system would move away from the Indian coast, no adverse weather is expected along and off west coast of India.

| Date/time(IST) | Position (lat. ⁰N/ long. ⁰E) | Maximum sustained surface wind speed (kmph) | Category of cyclonic Disturbance |
|-----------------|---------------------------------|--|-------------------------------------|
| 30-10-2015/0830 | 14.3/61.5 | 190-200 gusting to 220 | Extremely severe cyclonic storm |
| 30-10-2015/1130 | 14.4/61.2 | 195-205 gusting to 225 | Extremely severe cyclonic storm |

| 30-10-2015/1730 | 14.5/60.6 | 205-215 gusting to 230 | Extremely severe cyclonic storm |
|-----------------|-----------|------------------------|---------------------------------|
| 30-10-2015/2330 | 14.5/60.2 | 210-220 gusting to 195 | Extremely severe cyclonic storm |
| 31-10-2015/0530 | 14.4/59.6 | 220-230 gusting to 250 | Super cyclonic storm |
| 31-10-2015/1730 | 14.2/58.2 | 220-230 gusting to 250 | Super cyclonic storm |
| 01-11-2015/0530 | 14.2/56.9 | 220-230 gusting to 250 | Super cyclonic storm |
| 01-11-2015/1730 | 14.3/55.6 | 180-190 gusting to 210 | Extremely severe cyclonic storm |
| 02-11-2015/0530 | 14.5/54.1 | 170-180 gusting to 200 | Extremely severe cyclonic storm |
| 02-11-2015/1730 | 14.9/52.1 | 150-160 gusting to 175 | Very severe cyclonic storm |
| 03-11-2015/0530 | 15.3/50.1 | 100-110 gusting to 120 | Severe cyclonic storm |
| 03-11-2015/1730 | 15.8/48.5 | 50-60 gusting to 70 | Depression |

Next bulletin will be issued at 2030 hrs IST of 30th October, 2015







(Earth System Science Organisation, Ministry of Earth Sciences)

FROM: INDIA METEOROLOGICAL DEPARTMENT (Fax No. 24699216/24623220)

To: CONTROL ROOM, NDM, MINISTRY OF HOME AFFAIRS (FAX.NO. 23093750) CONTROL ROOM NDMA (FAX.NO. 26701729) CABINET SECRETARIAT (FAX.NO.23793144) PS TO HON'BLE MINISTER FOR S & T AND EARTH SCIENCES (FAX NO.23316745) SECRETARY, MoES, (Fax No. 24629777) SECRETARY, DST (Fax No. 26863847/-2418) H.Q. (INTEGRATED DEFENCE STAFF AND CDS) (FAX NO. 23005137/23005147) DIRECTOR GENERAL, DOORDARSHAN (23385843) DIRECTOR GENERAL, AIR (25843825) PIB MoES (FAX NO. 23389042) UNI (FAX NO. 23355841) D.G. NATIONAL DISASTER RESPONSE FORCE (NDRF) (FAX No. 26105912) CHIEF SECRETARY, GOVT. OF MAHARASTRA (FAX NO. 022- 22028594, 22822626) CHIEF SECRETARY, GOVT. OF GOA (FAX NO. 0832-2415201) CHIEF SECRETARY, GOVT. OF KARNATAKA (FAX NO. 080-22258913) CHIEF SECRETARY, GOVT. OF GUJARAT (FAX NO. 079-23250305) CHIEF SECRETARY, GOVT. OF KERALA (FAX NO.0471-2327176) ADMINISTRATOR, UNION TERRITORY OF LAKSHADWEEP (04896-262184) ADMINISTRATOR, UNION TERRITORY OF DAMAN & DIU AND DADRA NAGAR HAVELI (0260-2230775)

Time of issue: 1945 hours IST

Dated: 30.10.2015

Bulletin No.: ARB04/2015/07

Sub: Extremely Severe Cyclonic storm 'Chapala' over westcentral Arabian Sea

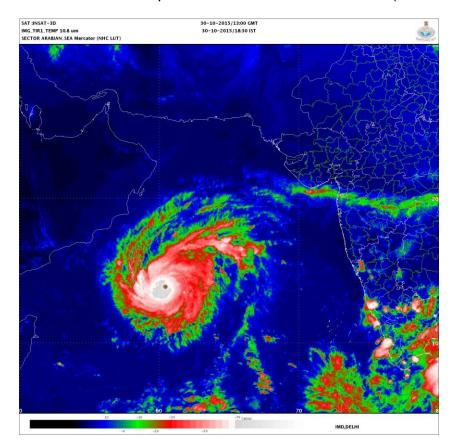
The extremely severe cyclonic storm, 'Chapala' over westcentral Arabian Sea moved west-southwestwards with a speed of about 12 kmph during past 6 hours, and lay centered at 1730 hrs IST of today, the 30th October 2015 near latitude 14.1°N and longitude 60.6°E, about 1410 km west-southwest of Mumbai and about 770 km east-southeast of Salalah (Oman). It would move westwards, intensify further during next 12 hours and cross Yemen and adjoining Oman coast between latitude 15.0°N and 16.0°N around midnight of 2nd November, 2015. Due to entrainment of dry air and lower ocean thermal energy over Gulf of Aden and adjoining westcentral Arabian Sea off Yemen and Oman coast, there is possibility of slight weakening of the system before the landfall and it would cross Yemen and adjoining Oman coast as a Very severe cyclonic storm.

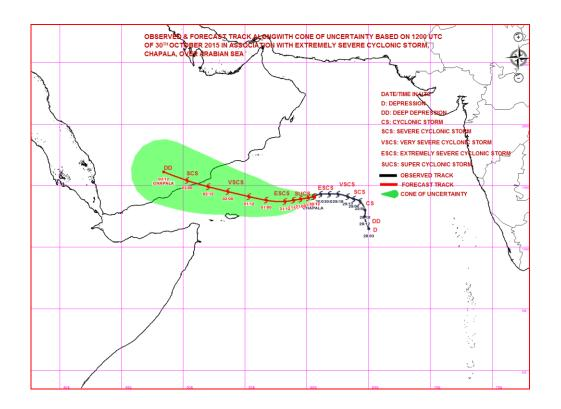
As the system would move away from the Indian coast, no adverse weather is expected along and off west coast of India.

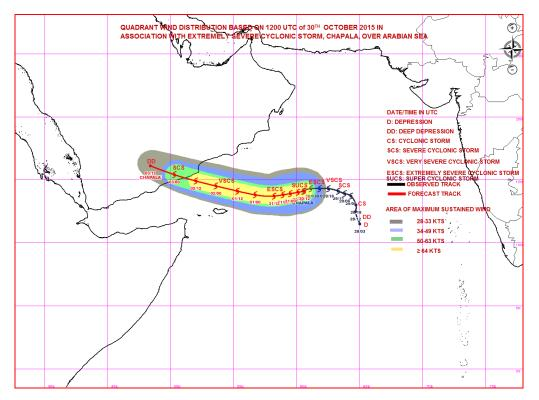
| Date/time(IST) | Position (lat. ⁰N/ long. ⁰E) | Maximum sustained surface wind speed (kmph) | Category of cyclonic Disturbance |
|-----------------|---------------------------------|--|-------------------------------------|
| 30-10-2015/1730 | 14.1/60.6 | 210-220 gusting to 235 | Extremely severe cyclonic storm |
| 30-10-2015/2330 | 14.0/60.1 | 220-230 gusting to 250 | Super cyclonic storm |
| 31-10-2015/0530 | 13.9/59.5 | 220-230 gusting to 250 | Super cyclonic storm |
| 31-10-2015/1130 | 13.8/58.9 | 220-230 gusting to 250 | Super cyclonic storm |

| 31-10-2015/1730 | 13.7/58.2 | 210-220 gusting to 235 | Extremely severe cyclonic storm |
|-----------------|-----------|------------------------|---------------------------------|
| 01-11-2015/0530 | 13.8/56.7 | 190-200 gusting to 220 | Extremely severe cyclonic storm |
| 01-11-2015/1730 | 14.1/55.3 | 170-180 gusting to 200 | Extremely severe cyclonic storm |
| 02-11-2015/0530 | 14.5/53.6 | 150-160 gusting to 175 | Very severe cyclonic storm |
| 02-11-2015/1730 | 14.9/52.0 | 140-150 gusting to 165 | Very severe cyclonic storm |
| 03-11-2015/0530 | 15.4/50.3 | 90-100 gusting to 115 | Severe cyclonic storm |
| 03-11-2015/1730 | 16.1/48.4 | 50-60 gusting to 70 | Deep Depression |

Next bulletin will be issued at 1130 hrs IST of 31st October, 2015











(Earth System Science Organisation, Ministry of Earth Sciences)

FROM: INDIA METEOROLOGICAL DEPARTMENT (Fax No. 24699216/24623220)

To: CONTROL ROOM, NDM, MINISTRY OF HOME AFFAIRS (FAX.NO. 23093750) CONTROL ROOM NDMA (FAX.NO. 26701729) CABINET SECRETARIAT (FAX.NO.23793144) PS TO HON'BLE MINISTER FOR S & T AND EARTH SCIENCES (FAX NO.23316745) SECRETARY, MoES, (Fax No. 24629777) SECRETARY, DST (Fax No. 26863847/-2418) H.Q. (INTEGRATED DEFENCE STAFF AND CDS) (FAX NO. 23005137/23005147) DIRECTOR GENERAL, DOORDARSHAN (23385843) **DIRECTOR GENERAL, AIR (25843825)** PIB MoES (FAX NO. 23389042) UNI (FAX NO. 23355841) D.G. NATIONAL DISASTER RESPONSE FORCE (NDRF) (FAX No. 26105912) CHIEF SECRETARY, GOVT. OF MAHARASTRA (FAX NO. 022- 22028594, 22822626) CHIEF SECRETARY, GOVT. OF GOA (FAX NO. 0832-2415201) CHIEF SECRETARY, GOVT. OF KARNATAKA (FAX NO. 080-22258913) CHIEF SECRETARY, GOVT. OF GUJARAT (FAX NO. 079-23250305) CHIEF SECRETARY, GOVT. OF KERALA (FAX NO.0471-2327176) ADMINISTRATOR, UNION TERRITORY OF LAKSHADWEEP (04896-262184) ADMINISTRATOR, UNION TERRITORY OF DAMAN & DIU AND DADRA NAGAR HAVELI (0260-2230775)

Time of issue: 0830 hours IST

Dated: 31.10.2015

Bulletin No.: ARB04/2015/08

Sub: Extremely Severe Cyclonic storm 'Chapala' over westcentral Arabian Sea

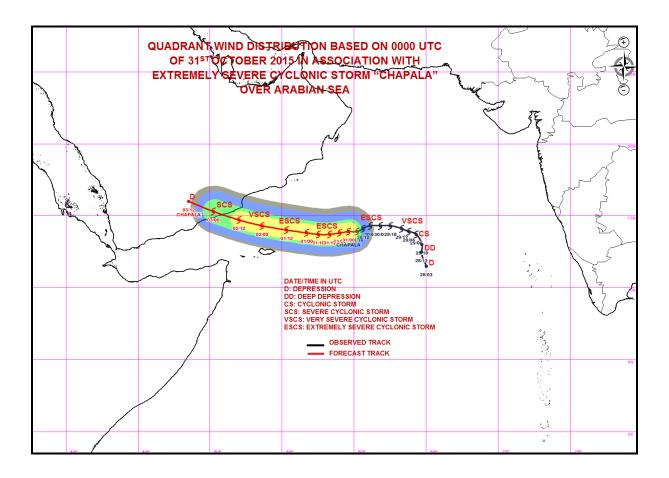
The **extremely severe cyclonic storm**, **'Chapala'** over westcentral Arabian sea moved westwards with a speed of about 10 kmph during past 6 hours and lay centered at 0530 IST of today, the 31th October 2015 near latitude 13.9°N and longitude 59.6°E, about 1530 km west-southwest of Mumbai and about 680 km east-southeast of Salalah (Oman). It would move nearly westwards during next 36 hours and then west-northwestwards and cross Yemen and adjoining Oman coast near latitude 15.0°N around midnight of 2nd November, 2015. Due to entrainment of dry air and lower ocean thermal energy over Gulf of Aden and adjoining westcentral Arabian sea off Yemen and Oman coast, the system would weaken gradually into a very severe cyclonic storm during next 24hours, further into a severe cyclonic storm in subsequent 24 hours and cross Yemen and adjoining Oman coast as a severe cyclonic storm.

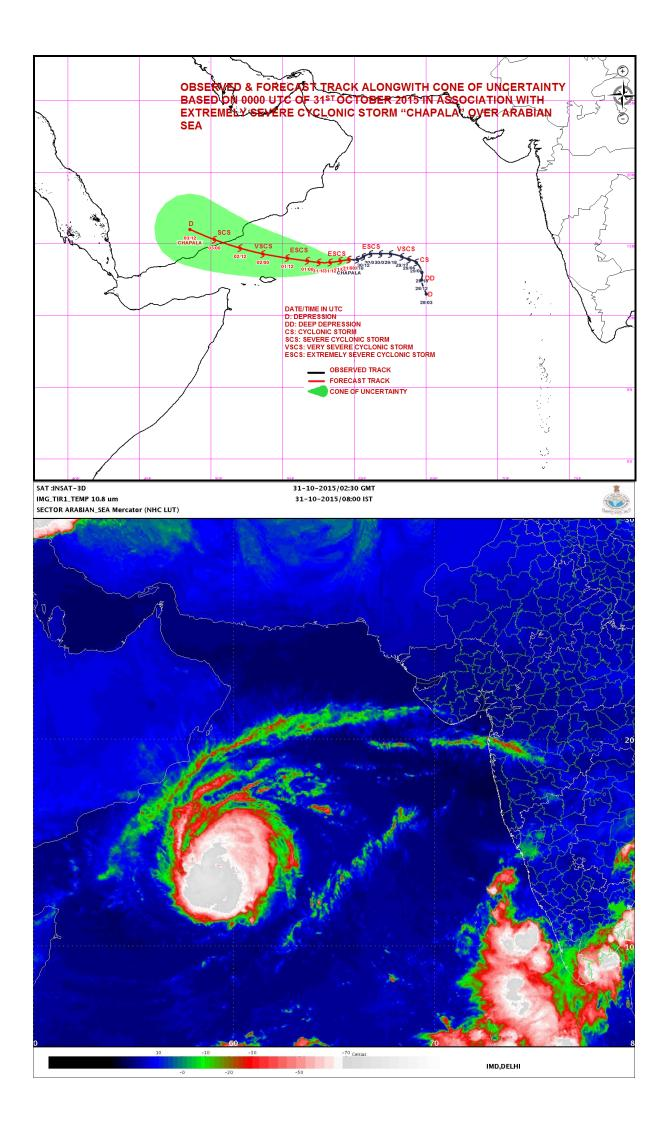
As the system is moving away from the Indian coast, no adverse weather is expected along and off west coast of India.

| Date/time(IST) | Position (lat. ⁰N/ long. ⁰E) | Maximum sustained surface wind speed (kmph) | Category of cyclonic Disturbance |
|-----------------|---------------------------------|--|-------------------------------------|
| 31-10-2015/0530 | 13.9/59.6 | 205-215 gusting to 235 | Extremely severe cyclonic storm |
| 31-10-2015/1130 | 13.8/59.0 | 190-200 gusting to 210 | Extremely severe cyclonic storm |
| 31-10-2015/1730 | 13.7/58.3 | 180-190 gusting to 200 | Extremely severe cyclonic storm |
| 31-10-2015/2330 | 13.7/57.5 | 165-175 gusting to 195 | Extremely severe cyclonic storm |
| 01-11-2015/0530 | 13.8/56.7 | 155-165 gusting to 185 | Very severe cyclonic storm |

| 01-11-2015/1730 | 14.0/55.3 | 135*145 gusting to 165 | Very severe cyclonic storm |
|-----------------|-----------|------------------------|----------------------------|
| 02-11-2015/0530 | 14.3/53.6 | 115-125 gusting to 140 | Very severe cyclonic storm |
| 02-11-2015/1730 | 14.7/52.0 | 110-110 gusting to 120 | Very severe cyclonic storm |
| 03-11-2015/0530 | 15.3/50.2 | 90-100 gusting to 115 | Severe cyclonic storm |
| 03-11-2015/1730 | 16.0/48.5 | 45-55 gusting to 65 | Depression |

Next bulletin will be issued at 1130 hrs IST of 31st October, 2015







(Earth System Science Organisation, Ministry of Earth Sciences)

FROM: INDIA METEOROLOGICAL DEPARTMENT (Fax No. 24699216/24623220)

To: CONTROL ROOM, NDM, MINISTRY OF HOME AFFAIRS (FAX.NO. 23093750) CONTROL ROOM NDMA (FAX.NO. 26701729) CABINET SECRETARIAT (FAX.NO.23793144) PS TO HON'BLE MINISTER FOR S & T AND EARTH SCIENCES (FAX NO.23316745) SECRETARY, MoES, (Fax No. 24629777) SECRETARY, DST (Fax No. 26863847/-2418) H.Q. (INTEGRATED DEFENCE STAFF AND CDS) (FAX NO. 23005137/23005147) DIRECTOR GENERAL, DOORDARSHAN (23385843) **DIRECTOR GENERAL, AIR (25843825)** PIB MoES (FAX NO. 23389042) UNI (FAX NO. 23355841) D.G. NATIONAL DISASTER RESPONSE FORCE (NDRF) (FAX No. 26105912) CHIEF SECRETARY, GOVT. OF MAHARASTRA (FAX NO. 022- 22028594, 22822626) CHIEF SECRETARY, GOVT. OF GOA (FAX NO. 0832-2415201) CHIEF SECRETARY, GOVT. OF KARNATAKA (FAX NO. 080-22258913) CHIEF SECRETARY, GOVT. OF GUJARAT (FAX NO. 079-23250305) CHIEF SECRETARY, GOVT. OF KERALA (FAX NO.0471-2327176) ADMINISTRATOR, UNION TERRITORY OF LAKSHADWEEP (04896-262184) ADMINISTRATOR, UNION TERRITORY OF DAMAN & DIU AND DADRA NAGAR HAVELI (0260-2230775)

Time of issue: 1130 hours IST

Dated: 31.10.2015

Bulletin No.: ARB04/2015/09

Sub: Extremely Severe Cyclonic storm 'Chapala' over westcentral Arabian Sea

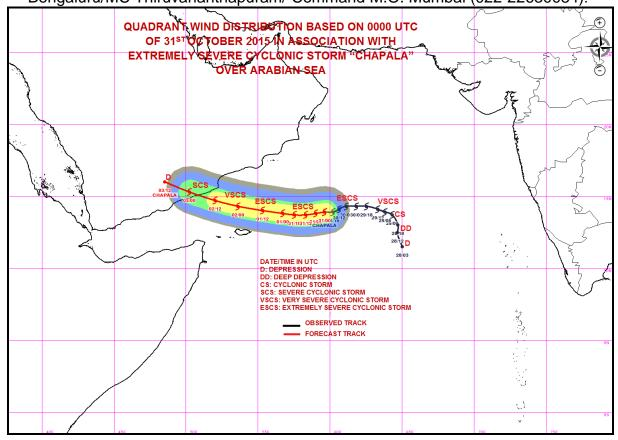
The **extremely severe cyclonic storm**, **'Chapala'** over westcentral Arabian Sea moved west-southwestwards with a speed of about 12 kmph during past 6 hours and lay centered at 0830 hours IST of today, the 31st October 2015 near latitude 13.8°N and longitude 59.2°E, about 1560 km west-southwest of Mumbai and about 650 km southeast of Salalah (Oman). It would move nearly westwards during next 24 hours and then west-northwestwards and cross Yemen and adjoining Oman coast near latitude 15.0°N around midnight of 2nd November, 2015. Due to entrainment of dry air and lower Ocean thermal energy to the west of the system, the ESCS would weaken gradually into a very severe cyclonic storm during next 24 hours, further into a severe cyclonic storm in subsequent 24 hours and cross Yemen and adjoining Oman coast as a severe cyclonic storm.

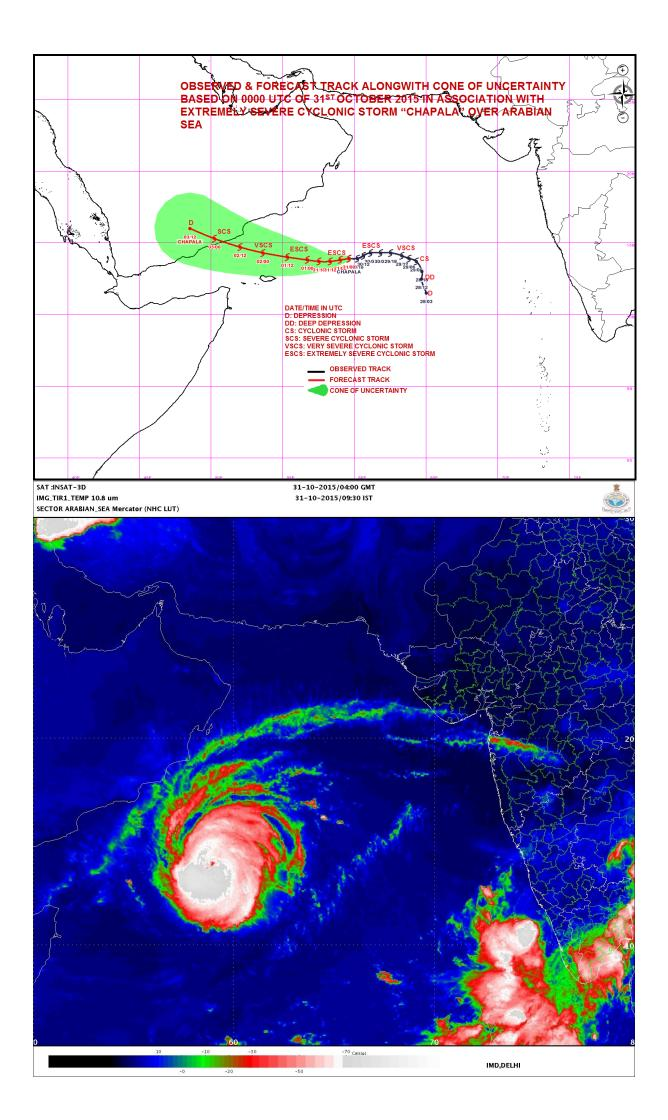
As the system is moving away from the Indian coast, no adverse weather is expected along and off west coast of India.

| Date/time(IST) | Position | Maximum sustained | Category of cyclonic |
|-----------------|---------------------|---------------------------|---------------------------------|
| | (lat. ⁰N/ long. ⁰E) | surface wind speed (kmph) | Disturbance |
| 31-10-2015/0830 | 13.8/59.2 | 200-210 gusting to 230 | Extremely severe cyclonic storm |

| 31-10-2015/1130 | 13.8/58.9 | 190-200 gusting to 210 | Extremely severe cyclonic storm |
|-----------------|-----------|------------------------|---------------------------------|
| 31-10-2015/1730 | 13.7/58.2 | 180-190 gusting to 200 | Extremely severe cyclonic storm |
| 31-10-2015/2330 | 13.7/57.5 | 165-175 gusting to 195 | Extremely severe cyclonic storm |
| 01-11-2015/0530 | 13.8/56.7 | 155-165 gusting to 185 | Very severe cyclonic storm |
| 01-11-2015/1730 | 14.0/55.3 | 135-145 gusting to 165 | Very severe cyclonic storm |
| 02-11-2015/0530 | 14.3/53.6 | 115-125 gusting to 140 | Very severe cyclonic storm |
| 02-11-2015/1730 | 14.7/52.0 | 100-110 gusting to 120 | Very severe cyclonic storm |
| 03-11-2015/0530 | 15.3/50.2 | 90-100 gusting to 115 | Severe cyclonic storm |
| 03-11-2015/1730 | 16.0/48.5 | 45-55 gusting to 65 | Depression |

Next bulletin will be issued at 2030 hrs IST of 31st October, 2015









(Earth System Science Organisation, Ministry of Earth Sciences)

FROM: INDIA METEOROLOGICAL DEPARTMENT (Fax No. 24699216/24623220)

To: CONTROL ROOM, NDM, MINISTRY OF HOME AFFAIRS (FAX.NO. 23093750) CONTROL ROOM NDMA (FAX.NO. 26701729) CABINET SECRETARIAT (FAX.NO.23793144) PS TO HON'BLE MINISTER FOR S & T AND EARTH SCIENCES (FAX NO.23316745) SECRETARY, MoES, (Fax No. 24629777) SECRETARY, DST (Fax No. 26863847/-2418) H.Q. (INTEGRATED DEFENCE STAFF AND CDS) (FAX NO. 23005137/23005147) **DIRECTOR GENERAL, DOORDARSHAN (23385843) DIRECTOR GENERAL, AIR (25843825)** PIB MoES (FAX NO. 23389042) UNI (FAX NO. 23355841) D.G. NATIONAL DISASTER RESPONSE FORCE (NDRF) (FAX No. 26105912) CHIEF SECRETARY, GOVT. OF MAHARASTRA (FAX NO. 022- 22028594, 22822626) CHIEF SECRETARY, GOVT. OF GOA (FAX NO. 0832-2415201) CHIEF SECRETARY, GOVT. OF KARNATAKA (FAX NO. 080-22258913) CHIEF SECRETARY, GOVT. OF GUJARAT (FAX NO. 079-23250305) CHIEF SECRETARY, GOVT. OF KERALA (FAX NO.0471-2327176) ADMINISTRATOR, UNION TERRITORY OF LAKSHADWEEP (04896-262184) ADMINISTRATOR, UNION TERRITORY OF DAMAN & DIU AND DADRA NAGAR HAVELI (0260-2230775)

Time of issue: 1930 hours IST

Dated: 31.10.2015

Bulletin No.: ARB04/2015/10

Sub: Extremely Severe Cyclonic storm 'Chapala' over westcentral Arabian Sea


The **extremely severe cyclonic storm**, **'Chapala'** over westcentral Arabian Sea moved westwards with a speed of about 15 kmph during past 6 hours and lay centered at 1730 hours IST of today, the 31st October 2015 near latitude 13.8°N and longitude 57.9°E, about 1690 km west-southwest of Mumbai and about 540 km southeast of Salalah (Oman). It would move nearly westwards during next 12 hours and then west-northwestwards and cross Yemen and adjoining Oman coast near latitude 15.0°N around midnight of 2nd November, 2015. Due to entrainment of dry air and lower Ocean thermal energy to the west of the system, the ESCS would weaken gradually into a very severe cyclonic storm during next 24 hours, further into a severe cyclonic storm in subsequent 24 hours and cross Yemen and adjoining Oman coast as a severe cyclonic storm.

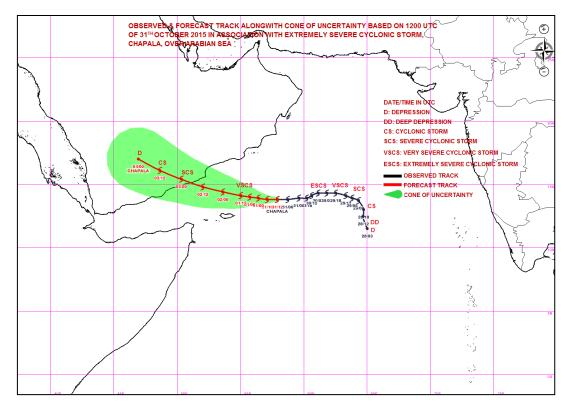
As the system is moving away from the Indian coast, no adverse weather is expected along and off west coast of India.

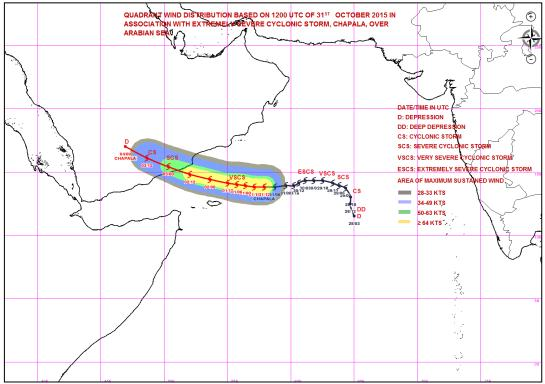
| Date/time(IST) | Position (lat. ⁰ N/ long. ⁰ E) | Maximum sustained surface wind speed (kmph) | Category of cyclonic Disturbance |
|-----------------|---|--|-------------------------------------|
| 31-10-2015/1730 | 13.8/57.9 | 190-200 gusting to 220 | Extremely severe cyclonic storm |
| 31-10-2015/2330 | 13.8/57.1 | 180-190 gusting to 210 | Extremely severe cyclonic storm |
| 01-11-2015/0530 | 13.9/56.4 | 170-180 gusting to 195 | Extremely severe cyclonic storm |
| 01-11-2015/1130 | 14.0/55.7 | 160-170 gusting to 185 | Extremely severe cyclonic storm |
| 01-11-2015/1730 | 14.1/55.0 | 150-160 gusting to 175 | Very severe cyclonic storm |
| 02-11-2015/0530 | 14.4/53.6 | 130-140 gusting to 155 | Very severe cyclonic storm |

| 02-11-2015/1730 | 14.8/52.0 | 110-120 gusting to 135 | Severe cyclonic storm |
|-----------------|-----------|------------------------|-----------------------|
| 03-11-2015/0530 | 15.4/50.3 | 100-110 gusting to 120 | Severe cyclonic storm |
| 03-11-2015/1730 | 16.1/48.6 | 65-75 gusting to 85 | Cyclonic storm |
| 04-11-2015/0530 | 17.0/46.9 | 40-50 gusting to 60 | Depression |

Next bulletin will be issued at 1130 hrs IST of 1st November, 2015









(Earth System Science Organisation, Ministry of Earth Sciences)

FROM: INDIA METEOROLOGICAL DEPARTMENT (Fax No. 24699216/24623220)

To: CONTROL ROOM, NDM, MINISTRY OF HOME AFFAIRS (FAX.NO. 23093750) CONTROL ROOM NDMA (FAX.NO. 26701729) CABINET SECRETARIAT (FAX.NO.23793144) PS TO HON'BLE MINISTER FOR S & T AND EARTH SCIENCES (FAX NO.23316745) SECRETARY, MoES, (Fax No. 24629777) SECRETARY, DST (Fax No. 26863847/-2418) H.Q. (INTEGRATED DEFENCE STAFF AND CDS) (FAX NO. 23005137/23005147) DIRECTOR GENERAL, DOORDARSHAN (23385843) **DIRECTOR GENERAL, AIR (25843825)** PIB MoES (FAX NO. 23389042) UNI (FAX NO. 23355841) D.G. NATIONAL DISASTER RESPONSE FORCE (NDRF) (FAX No. 26105912) CHIEF SECRETARY, GOVT. OF MAHARASTRA (FAX NO. 022- 22028594, 22822626) CHIEF SECRETARY, GOVT. OF GOA (FAX NO. 0832-2415201) CHIEF SECRETARY, GOVT. OF KARNATAKA (FAX NO. 080-22258913) CHIEF SECRETARY, GOVT. OF GUJARAT (FAX NO. 079-23250305) ADMINISTRATOR, UNION TERRITORY OF LAKSHADWEEP (04896-262184) ADMINISTRATOR, UNION TERRITORY OF DAMAN & DIU AND DADRA NAGAR HAVELI (0260-2230775)

Time of issue: 1100 hours IST

Dated: 01.11.2015

Bulletin No.: ARB04/2015/11

Sub: Extremely Severe Cyclonic storm 'Chapala' over westcentral Arabian Sea


The **extremely severe cyclonic storm**, **'Chapala'** over westcentral Arabian Sea moved west-southwestwards with a speed of about 14 kmph during past 6 hours and lay centered at 0830 hours IST of today, the 1st November 2015 near latitude 13.6°N and longitude 56.1°E, about 430 km south-southeast of Salalah (Oman), 740 km east-southeast of Riyan (Yemen) and 260 km east-northeast of Socotra Island (Yemen). Due to entrainment of dry air and lower Ocean thermal energy, the extremely severe cyclonic storm would weaken gradually into a very severe cyclonic storm during next 24 hours. It would move nearly westwards during next 12 hours, then west-northwestwards and cross Yemen coast as a very severe cyclonic storm near latitude 15.0°N (about 100 km northeast of Riyan) around early hours of 3rd November, 2015.

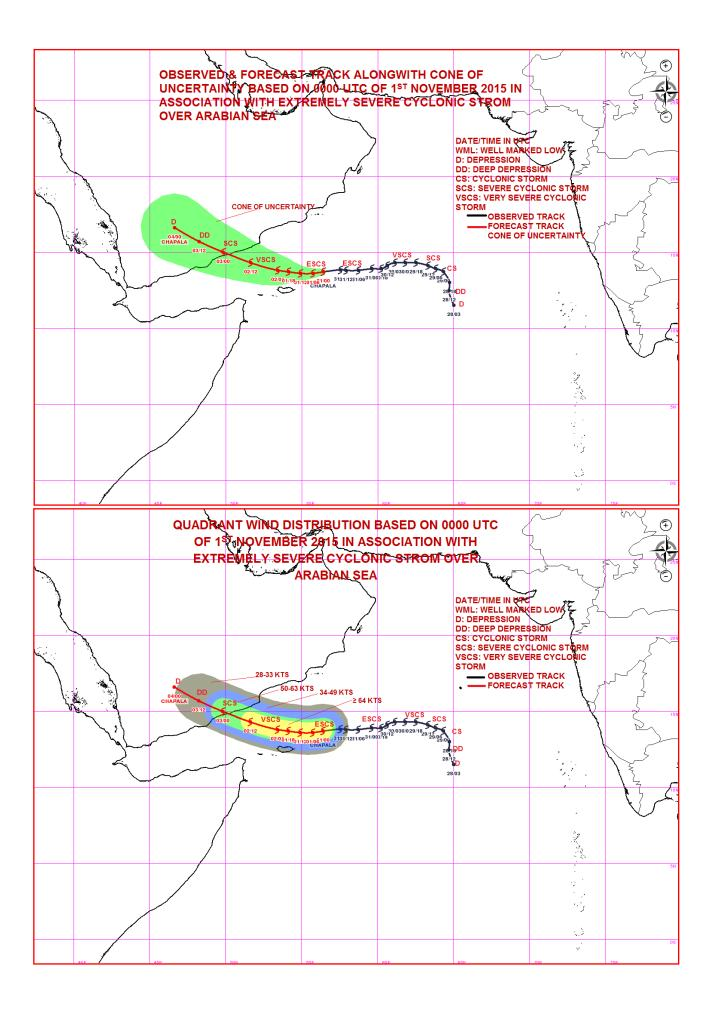
No adverse weather is expected along and off west coast of India.

Forecast track and intensity of the system are given in the table below:

| Date/time(IST) | Position (lat. ⁰N/ long. ⁰E) | Maximum sustained surface wind speed (kmph) | Category of cyclonic Disturbance |
|-----------------|---------------------------------|--|-------------------------------------|
| 01-11-2015/0830 | 13.6/56.1 | 190-200 gusting to 220 | Extremely severe cyclonic storm |
| 01-11-2015/1130 | 13.6/55.7 | 180-190 gusting to 210 | Extremely severe cyclonic storm |
| 01-11-2015/1730 | 13.6/54.9 | 160-170 gusting to 185 | Extremely severe cyclonic storm |
| 01-11-2015/2330 | 13.7/54.1 | 150-160 gusting to 175 | Very severe cyclonic storm |
| 02-11-2015/0530 | 13.8/53.4 | 135-145 gusting to 160 | Very severe cyclonic storm |
| 02-11-2015/1730 | 14.3/51.6 | 120-130 gusting to 145 | Very severe cyclonic storm |
| 03-11-2015/0530 | 15.0/49.8 | 100-110 gusting to 120 | Severe cyclonic storm |
| 03-11-2015/1730 | 15.7/48.2 | 55-65 gusting to 75 | Deep Depression |
| 04-11-2015/0530 | 16.6/46.6 | 40-50 gusting to 60 | Depression |

Next bulletin will be issued at 2030 hrs IST of 1st November, 2015







(Earth System Science Organisation, Ministry of Earth Sciences)

FROM: INDIA METEOROLOGICAL DEPARTMENT (Fax No. 24699216/24623220) To: CONTROL ROOM, NDM, MINISTRY OF HOME AFFAIRS (FAX.NO. 23093750) CONTROL ROOM NDMA (FAX.NO. 26701729) CABINET SECRETARIAT (FAX.NO.23793144) PS TO HON'BLE MINISTER FOR S & T AND EARTH SCIENCES (FAX NO.23316745) SECRETARY, MoES, (Fax No. 24629777) SECRETARY, DST (Fax No. 26863847/-2418) H.Q. (INTEGRATED DEFENCE STAFF AND CDS) (FAX NO. 23005137/23005147) DIRECTOR GENERAL, DOORDARSHAN (23385843) **DIRECTOR GENERAL, AIR (25843825)** PIB MoES (FAX NO. 23389042) UNI (FAX NO. 23355841) D.G. NATIONAL DISASTER RESPONSE FORCE (NDRF) (FAX No. 26105912) CHIEF SECRETARY, GOVT. OF MAHARASTRA (FAX NO. 022- 22028594, 22822626) CHIEF SECRETARY, GOVT. OF GOA (FAX NO. 0832-2415201) CHIEF SECRETARY, GOVT. OF KARNATAKA (FAX NO. 080-22258913) CHIEF SECRETARY, GOVT. OF GUJARAT (FAX NO. 079-23250305) ADMINISTRATOR, UNION TERRITORY OF LAKSHADWEEP (04896-262184) ADMINISTRATOR, UNION TERRITORY OF DAMAN & DIU AND DADRA NAGAR HAVELI (0260-2230775)

Sub: Extremely Severe Cyclonic storm 'Chapala' over westcentral Arabian Sea Bulletin No.: ARB04/2015/12

Dated: 01.11.2015

Time of issue: 1930 hours IST

The **extremely severe cyclonic storm**, **'Chapala'** over westcentral Arabian Sea moved westwards with a speed of about 18 kmph during past 6 hours and lay centered at 1730 hours IST of today, the 1st November 2015 near latitude 13.6°N and longitude 54.6°E, about 380 km south-southeast of Salalah (Oman), 590 km east-southeast of Riyan (Yemen) and 130 km north-northeast of Socotra Island (Yemen). Due to entrainment of dry air and lower Ocean thermal energy, the extremely severe cyclonic storm would weaken gradually into a very severe cyclonic storm during next 24 hours. It would move nearly westwards during next 12 hours, then west-northwestwards and cross Yemen coast near Riyan as a very severe cyclonic storm around early hours of 3rd November, 2015.

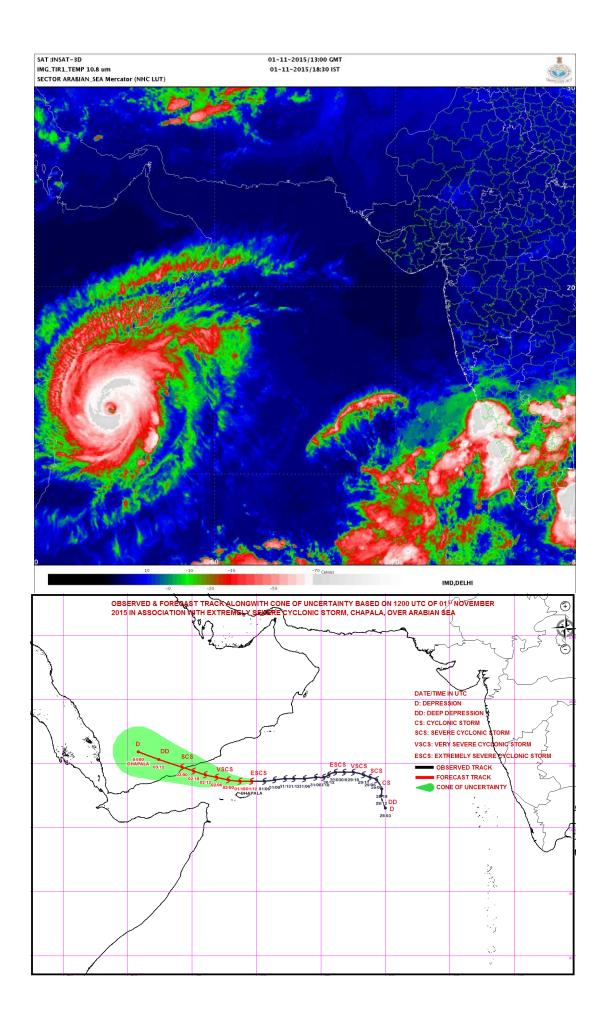
No adverse weather is expected along and off west coast of India.

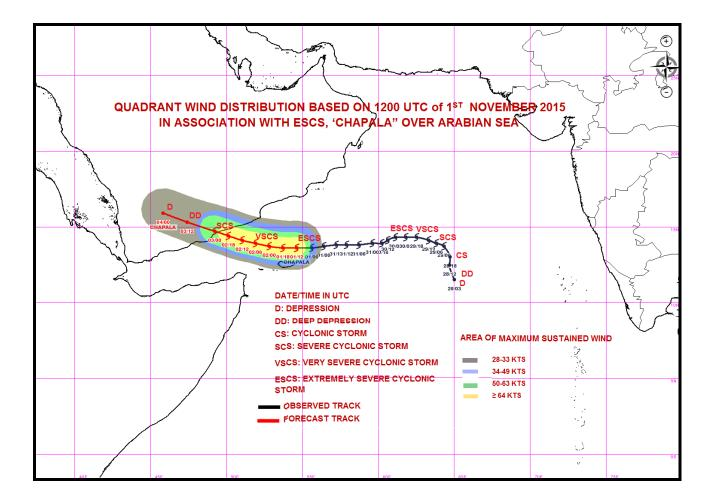
Forecast track and intensity of the system are given in the table below:

| Date/time(IST) | Position (lat. ⁰ N/ long. ⁰ E) | Maximum sustained surface wind speed (kmph) | Category of cyclonic Disturbance |
|-----------------|---|--|-------------------------------------|
| 01-11-2015/1730 | 13.6/54.6 | 180-190 gusting to 210 | Extremely severe cyclonic storm |
| 01-11-2015/2330 | 13.6/53.7 | 170-180 gusting to 200 | Extremely severe cyclonic storm |
| 02-11-2015/0530 | 13.7/52.8 | 160-170 gusting to 185 | Extremely severe cyclonic storm |
| 02-11-2015/1130 | 13.9/51.9 | 140-150 gusting to 165 | Very severe cyclonic storm |
| 02-11-2015/1730 | 14.1/51.0 | 125-135 gusting to 150 | Very severe cyclonic storm |
| 03-11-2015/0530 | 14.7/49.2 | 110-120 gusting to 130 | Severe cyclonic storm |
| 03-11-2015/1730 | 15.3/47.4 | 55-65 gusting to 75 | Deep Depression |
| 04-11-2015/0530 | 15.9/45.8 | 40-50 gusting to 60 | Depression |

Next bulletin will be issued at 1130 hrs IST of 2nd November, 2015

(M. Mohapatra) Scientist-F & Head







(Earth System Science Organisation, Ministry of Earth Sciences)



Extremely Severe Cyclonic storm 'Chapala' over westcentral Arabian Sea Bulletin No.: ARB04/2015/13

Dated: 02.11.2015

Time of issue: 1130 hours IST

The **extremely severe cyclonic storm**, **'Chapala'** over westcentral Arabian Sea moved west-southwestwards with a speed of about 20 kmph during past 6 hours and lay centered at 0830 hours IST of today, the 2nd November 2015 near latitude **13.2** degree North and longitude **52.2** degree East, about **470** km south-southwest of Salalah (Oman) (41316), **350** km southeast of Riyan (Yemen) (41443) and about **190** km west-northwest of Socotra Island (41494) (Yemen).it would weaken gradually into a very severe cyclonic storm during next 12 hours. It would move nearly westwards during next 12 hours, then west-northwestwards and cross Yemen coast south of Riyan as a very severe cyclonic storm around noon of 3rd November, 2015.

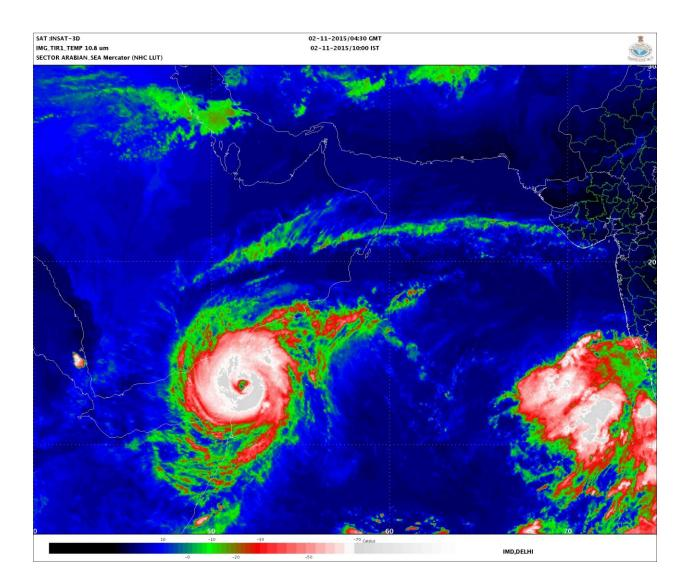
No adverse weather is expected along and off west coast of India.

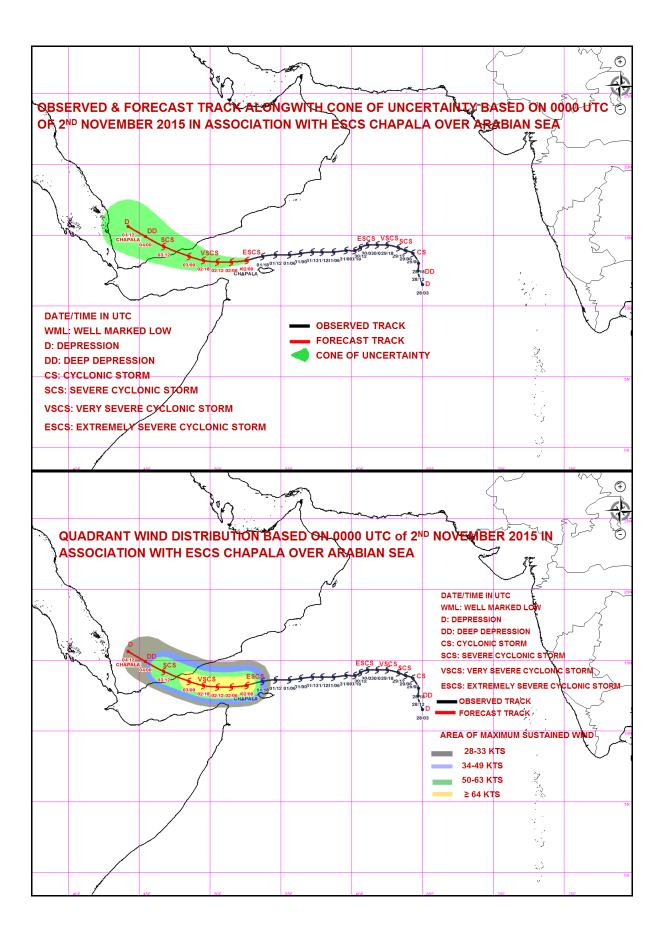
FORECAST FOR TRACK AND INTENSITY OF THE SYSTEM ARE GIVEN IN THE TABLE BELOW

| Date/time(IST) | Position (lat. ⁰N/ long. ⁰E) | Maximum sustained surface wind speed (kmph) | Category of cyclonic Disturbance |
|-----------------|---------------------------------|--|-------------------------------------|
| 02-11-2015/0830 | 13.2/52.2 | 170-180 gusting to 195 | Extremely severe cyclonic storm |
| 02-11-2015/1130 | 13.1/51.5 | 160-170 gusting to 185 | Extremely severe cyclonic storm |
| 02-11-2015/1730 | 13.1/50.5 | 150-160 gusting to 175 | Very severe cyclonic storm |
| 02-11-2015/2330 | 13.2/49.5 | 140-150 gusting to 155 | Very severe cyclonic storm |
| 03-11-2015/0530 | 13.5/48.5 | 130-140 gusting to 155 | Very severe cyclonic storm |
| 03-11-2015/1730 | 14.2/46.7 | 100-110 gusting to 120 | Severe cyclonic storm |
| 04-11-2015/0530 | 14.9/45.4 | 55-65 gusting to 75 | Deep Depression |
| 04-11-2015/1730 | 15.6/44.2 | 40-50 gusting to 60 | Depression |

Next bulletin will be issued at 1030 hrs IST of 2nd November, 2015

(M. Mohapatra) Scientist-F & Head RSMC Ph: 011-24631913, 24652484







(Earth System Science Organisation, Ministry of Earth Sciences)



Extremely Severe Cyclonic storm 'Chapala' over westcentral Arabian Sea weakened into Very sever cyclonic storm Bulletin No.: ARB04/2015/14

Dated: 02.11.2015

Time of issue: 2000 hours IST

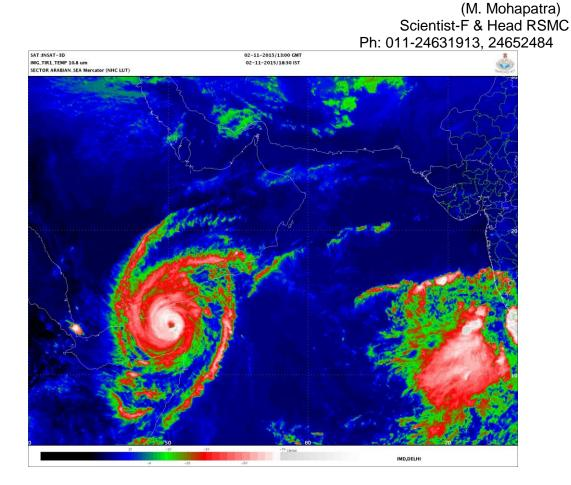
The **extremely severe cyclonic storm**, **'Chapala'** over westcentral Arabian Sea moved west-northwestwards with a speed of about 20 kmph during past 6 hours, weakened into a **very severe cyclonic storm** and lay centered at 1730 hours IST of today, the 2nd November 2015 over Gulf of Aden and adjoining westcentral Arabian Sea near latitude **13.4** degree North and longitude **50.5** degree East, about 180 km southeast of Riyan (Yemen) and 550 km southwest of Salalah (Oman). It would move west-northwestwards, weaken further and cross Yemen coast to the south of Riyan as a very severe cyclonic storm with maximum sustained wind speed of 120 to 130 kmph gusting to 145 kmph by noon of 3rd November, 2015.

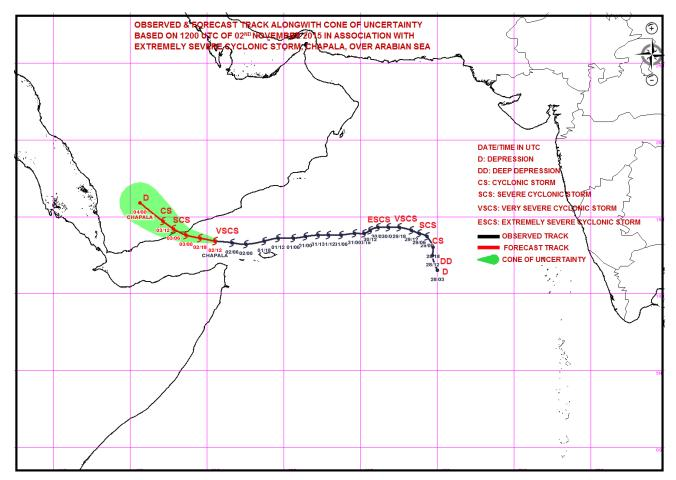
No adverse weather is expected along and off west coast of India.

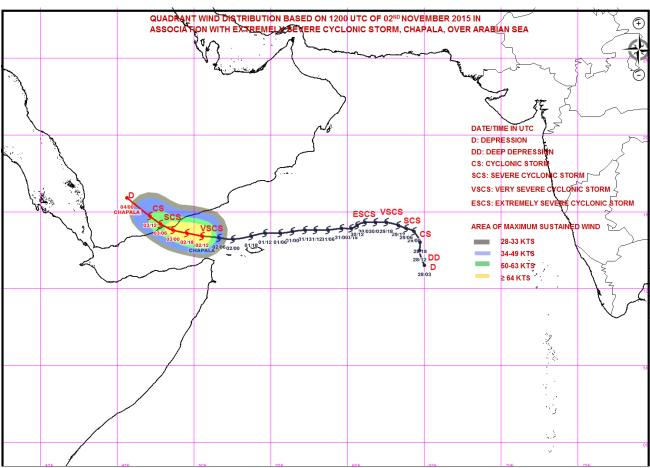
FORECAST FOR TRACK AND INTENSITY OF THE SYSTEM ARE GIVEN IN THE TABLE BELOW

| Date/time(IST) | Position (lat. ⁰N/ long. ⁰E) | Maximum sustained surface wind speed (kmph) | Category of cyclonic Disturbance |
|-----------------|---------------------------------|--|-------------------------------------|
| 02-11-2015/1730 | 13.4/50.5 | 150-160 gusting to 175 | Very severe cyclonic storm |
| 02-11-2015/2330 | 13.6/49.5 | 140-150 gusting to 165 | Very severe cyclonic storm |
| 03-11-2015/0530 | 13.8/48.6 | 130-140 gusting to 155 | Very severe cyclonic storm |
| 03-11-2015/1130 | 14.2/47.8 | 110-120 gusting to 135 | Severe cyclonic storm |
| 03-11-2015/1730 | 14.7/47.1 | 70-80 gusting to 90 | Cyclonic storm |
| 04-11-2015/0530 | 15.9/45.6 | 40-50 gusting to 60 | Depression |

Next bulletin will be issued at 1130 hrs IST of 3rd November, 2015









(Earth System Science Organisation, Ministry of Earth Sciences)



FROM: INDIA METEOROLOGICAL DEPARTMENT (Fax No. 24699216/24623220)

To: CONTROL ROOM, NDM, MINISTRY OF HOME AFFAIRS (FAX.NO. 23093750) CONTROL ROOM NDMA (FAX.NO. 26701729) CABINET SECRETARIAT (FAX.NO.23793144) PS TO HON'BLE MINISTER FOR S & T AND EARTH SCIENCES (FAX NO.23316745) SECRETARY, MoES, (Fax No. 24629777) SECRETARY, DST (Fax No. 26863847/-2418) H.Q. (INTEGRATED DEFENCE STAFF AND CDS) (FAX NO. 23005137/23005147) **DIRECTOR GENERAL, DOORDARSHAN (23385843) DIRECTOR GENERAL, AIR (25843825)** PIB MoES (FAX NO. 23389042) UNI (FAX NO. 23355841) D.G. NATIONAL DISASTER RESPONSE FORCE (NDRF) (FAX No. 26105912) CHIEF SECRETARY, GOVT. OF MAHARASTRA (FAX NO. 022- 22028594, 22822626) CHIEF SECRETARY, GOVT. OF GOA (FAX NO. 0832-2415201) CHIEF SECRETARY, GOVT. OF KARNATAKA (FAX NO. 080-22258913) CHIEF SECRETARY, GOVT. OF GUJARAT (FAX NO. 079-23250305) ADMINISTRATOR, UNION TERRITORY OF LAKSHADWEEP (04896-262184) ADMINISTRATOR, UNION TERRITORY OF DAMAN & DIU AND DADRA NAGAR HAVELI (0260-2230775)

Sub: Very Severe Cyclonic storm 'Chapala' crossed Yemen coast

Bulletin No.: ARB04/2015/15

Dated: 03.11.2015

Time of issue: 1130 hours IST

The Very Severe Cyclonic Storm, 'Chapala' over Gulf of Aden and adjoining westcentral Arabian Sea moved west-northwestwards, crossed Yemen coast to the southwest of Ryan, near latitude 14.1 degree north and longitude 48.65 degree east during 0630-0730 hrs IST of today as a very severe cyclonic storm with a maximum sustained wind speed of 120-130 kmph gusting to 145 kmph. It then continued to move west-northwestwards, weakened into a Severe Cyclonic Storm and lay centered at 0830 hrs IST of today, the 3rd November 2015 over Yemen, near latitude 14.2 degree north and longitude 48.4 degree east about 100 km southwest of Riyan (Yemen). It would move west-northwestwards and weaken further rapidly into a Cyclonic Storm and subsequently into a Depression during next 12 hours.

FORECAST FOR TRACK AND INTENSITY OF THE SYSTEM ARE GIVEN IN THE TABLE BELOW:

| Date/time(IST) | Position (lat. ⁰N/ long. ⁰E) | Maximum sustained surface wind speed (kmph) | Category of cyclonic Disturbance |
|-----------------|---------------------------------|--|-------------------------------------|
| 03-11-2015/0830 | 14.2/48.4 | 100-110 gusting to 125 | Severe cyclonic storm |
| 03-11-2015/1130 | 14.5/47.9 | 80-90 gusting to 100 | Cyclonic storm |
| 03-11-2015/1730 | 15.1/47.0 | 55-65 gusting to 75 | Deep Depression |
| 03-11-2015/2330 | 15.7/46.1 | 40-50 gusting to 60 | Depression |
| 04-11-2015/0530 | 16.4/45.2 | 20-30 gusting to 40 | Low Pressure Area |

This is the last bulletin on this system

