



REGIONAL SPECIALISED METEOROLOGICAL CENTRE-TROPICAL CYCLONES, NEW DELHI SPECIAL TROPICAL WEATHER OUTLOOK

DEMS-RSMC TROPICAL CYCLONES NEW DELHI DATED 25.09.2021

SPECIAL TROPICAL WEATHER OUTLOOK FOR NORTH INDIAN OCEAN (THE BAY OF BENGAL AND ARABIAN SEA) VALID FOR NEXT 120 HOURS ISSUED AT 0600 UTC OF 25.09.2021 BASED ON 0300 UTC OF 25.09.2021.

SUB:DEEP DEPRESSION OVER NORTHWEST & ADJOINING WEST-CENTRAL BAY OF BENGAL

THE DEEP DEPRESSION OVER NORTH AND ADJOINING CENTRAL BAY OF BENGAL MOVED WESTWARDS WITH A SPEED OF 14 KMPH IN LAST 6 HOURS AND LAY CENTERED AT 0300 UTC OF 25TH SEPTEMBER 2021, OVER NORTHWEST AND ADJOINING WESTCENTRAL BAY OF BENGAL NEAR LATITUDE 18.4°N AND LONGITUDE 89.3°E, ABOUT 470 KM EAST-SOUTHEAST OF GOPALPUR (43049) & 540 KM EAST-NORTHEAST OF KALINGAPATNAM (43105).

IT IS LIKELY TO INTENSIFY INTO A CYCLONIC STORM DURING NEXT 06 HOURS. IT IS LIKELY TO MOVE NEARLY WESTWARDS AND CROSS NORTH ANDHRA PRADESH - SOUTH ODISHA COASTS BETWEEN VISHAKHAPATNAM (43149) & GOPALPUR (43049) AROUND KALINGAPATNAM (43105) BY EVENING OF 26^{TH} SEPTEMBER, 2021.

FORECAST TRACK AND INTENSITY ARE GIVEN IN THE FOLLOWING TABLE:

DATE/TIME	POSITION	MAXIMUM SUSTAINED SURFACE	CATEGORY OF CYCLONIC
(UTC)	(LAT. ⁰ N/ LONG. ⁰ E)	WIND SPEED (KMPH)	DISTURBANCE
25.09.21/0300	18.4/89.3	55-65 gusting to 75	Deep Depression
25.09.21/1200	18.5/87.8	65-75 gusting to 85	Cyclonic Storm
26.09.21/0000	18.6/86.1	75-85 gusting to 95	Cyclonic Storm
26.09.21/1200	18.6/84.4	70-80 gusting to 90	Cyclonic Storm
27.09.21/0000	18.8/82.8	50-60 gusting to 70	Deep Depression
27.09.21/1200	19.0/81.2	40-50 gusting to 60	Depression

AS PER INSAT-3D IMAGERY AT 0300 UTC OF 25^{TH} SEP., THERE IS GRADUAL ORGANISATION OF CONVECTION DURING PAST SIX HOURS. THE INTENSITY OF THE SYSTEM IS CATEGORISED AS T 2.0. CLOUDS ARE ORGANISED IN CDO PATTERN. MINIMUM CLOUD TOP TEMPERATURE IS -93°C. TOTAL PRECIPITABLE WATER CONTENT IMAGERY AT $25^{TH}/0130$ UTC INDICATES GOOD WARM MOIST AIR INCURSION INTO THE CORE OF SYSTEM. ASSOCIATED BROKEN LOW AND MEDIUM CLOUDS WITH EMBEDDED INTENSE TO VERY INTENSE CONVECTION LAY OVER NORTH AND ADJONING CENTRAL BAY OF BENGAL BETWEEN LATITUDE 16.0° N & 20.0° N AND LONGITUDE 87.0° E & 91.5° E .

THE ESTIMATED MAXIMUM SUSTAINED WIND SPEED IS 30 KNOTS GUSTING TO 40 KNOTS. THE SEA CONDITION IS VERY ROUGH OVER NORTH & ADJOINING CENTRAL BOB AROUND SYSTEM CENTRE. THE ESTIMATED CENTRAL PRESSURE IS 998 HPA.

A BUOY LOCATED NEAR LAT 17.5° N/LONG 89.1° E OBSERVED MEAN SEA LEVEL PRESSURE OF 1004.0 HPA AND WINDS OF $290^{\circ}/20$ KTS.

STORM SURGE GUIDANCE: TIDAL WAVE OF ABOUT 0.5 M HEIGHT ABOVE THE ASTRONOMICAL TIDE LIKELY TO INUNDATE LOW LYING AREAS OF SRIKAKULAM, VIZIANAGARAM, GANJAM DISTRICTS DURING THE TIME OF LANDFALL.

PROBABILITY OF CYCLOGENESIS (FORMATION OF DEPRESSION):NIL: 0%, LOW: 1-25%, FAIR: 26-50%, MODERATE: 51-75% AND HIGH: 76-100% This is a guidance Bulletin for the WMO/ESCAP Panel Member countries,. Please visit respective National websites for Country specific Bulletins

REMARKS:

SEA SURFACE TEMPERATURE (SST) OF ABOUT 28-29°C OVER CENTRAL & ADJOINING NORTH BAY OF BENGAL (BOB), TROPICAL CYCLONE HEAT POTENTIAL (TCHP) IS ABOUT 80-100 KJ/CM² OVER THE SAME AREA WITH SLIGHT DECREASE TOWARDS THE EAST COAST OF INDIA. MADDEN JULIAN OSCILLATION (MJO) INDEX IS LYING IN PHASE 4 WITH AMPLITUDE CLOSE TO 1, THEREAFTER IT WILL MOVE TO PHASE 4 WITH AMPLITUDE BECOMING MORE THAN 1 FOR NEXT 5 DAYS. A ZONE OF POSITIVE LOW LEVEL VORTICITY (100X10⁻⁶S⁻¹) LIES TO THE SOUTHEAST OF SYSTEM CENTRE WITH VERTICAL EXTENSION UPTO 500 HPA LEVEL. A ZONE OF POSITIVE LOWER LEVEL CONVERGENCE OF 20 X10⁻⁵S⁻¹ LIES TO THE SOUTHEAST OF SYSTEM CENTRE. POSITIVE UPPER LEVEL DIVERGENCE OF 30 X10⁻⁵S⁻¹ IS ALSO SEEN AROUND THE SYSTEM CENTRE. MODERATE VERTICAL WIND SHEAR (VWS) IS ABOUT (15-20 KTS) OVER NORTHWEST AND ADJOINING CENTRAL BOB. UNDER THESE FAVOURABLE SEA AND ENVIRONMENTAL CONDITIONS, THE SYSTEM IS LIKELY TO INTENSIFY INTO A CYCLONIC STORM DURING NEXT 06 HOURS. THE SUB-TROPICAL RIDGE IS SEEN ALONG LAT. 24°N. EASTERLY TO EAST-SOUTHEASTERLY WINDS PREVAILING TO THE SOUTH OF THE RIDGE WOULD STEER THE SYSTEM NEARLY WESTWARDS DURING NEXT 48 HOURS.


NUMERICAL MODEL GUIDANCE SHOW GOOD CONSENSUS W.R.T. TRACK AND LANDFALL OF THE SYSTEM. HOWEVER, THERE IS DIVERGENCE AMONG VARIOUS MODELS W.R.T. INTENSIFICATION OF THE SYSTEM.

THE NEXT BULLETIN WILL BE ISSUED AT 0900 UTC OF 25TH SEPTEMBER, 2021.

(SUNITHA DEVI S.) SCIENTIST-F, RSMC, NEW DELHI SAT : INSAT-3D IMG IMG_TIR1_TEMP 10.8 um 25-09-2021/(0400 to 0426) GMT 25-09-2021/(0930 to 0956) IST

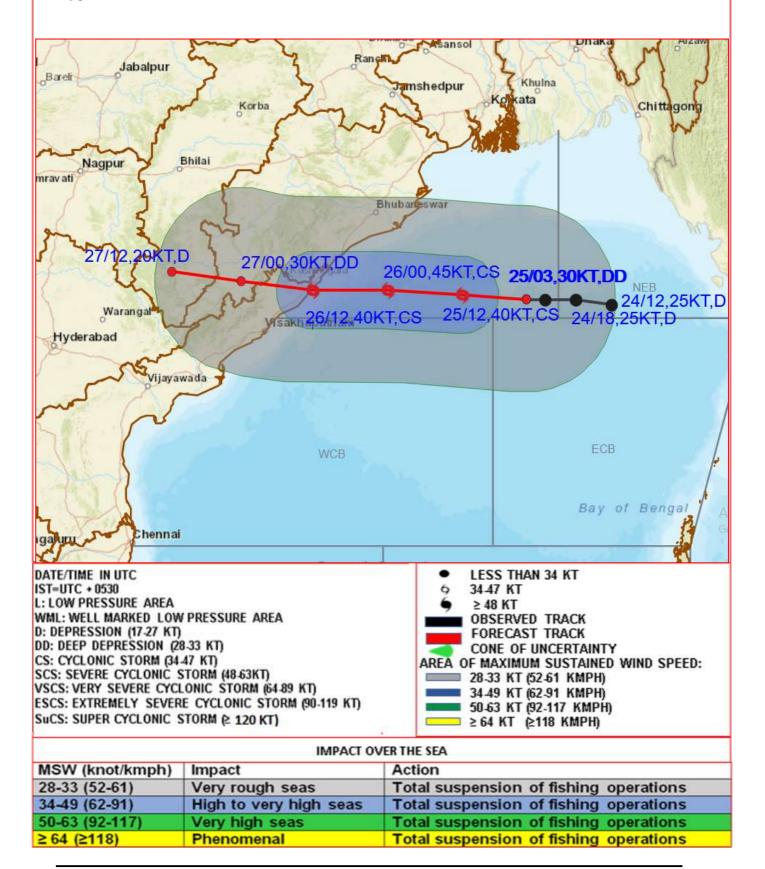


L1C Mercator



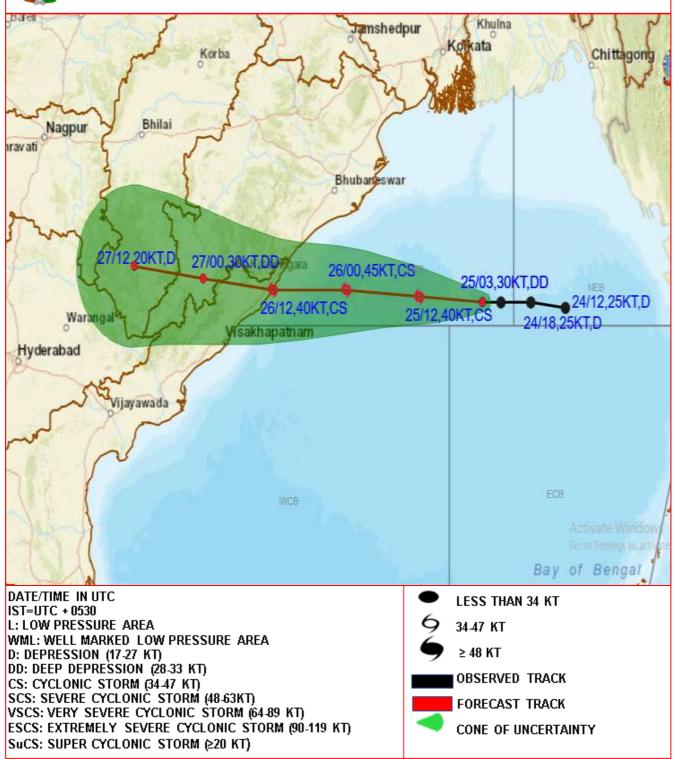


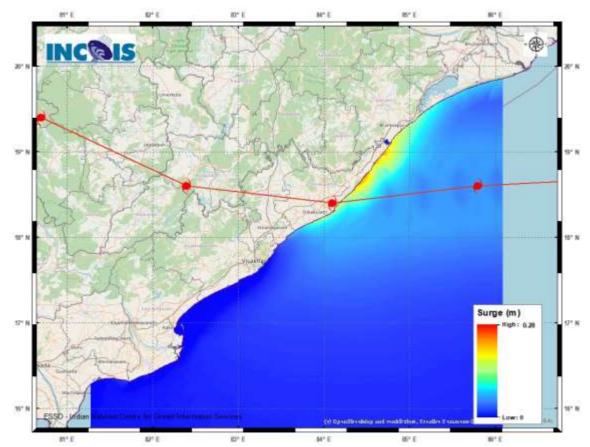
OBSERVED AND FORECAST TRACK ALONGWITH QUADRANT WIND DISTRIBUTION OF DEEP DEPRESSION OVER NORTHWEST & ADJOINING WESTCENTRAL BAY OF BENGAL BASED ON 0300 UTC OF 25TH SEPTEMBER, 2021





OBSERVED AND FORECAST TRACK OF DEEP DEPRESSION OVER NORTHWEST & ADJOINING WESTCENTRAL BAY OF BENGAL BASED ON 0300 UTC OF 25TH SEPTEMBER, 2021





Storm surge graphic from INCOIS for the current depression (BoB/04/2021)

Peak storm surge of upto 0.5m over and above the astronomical tide near Tekkali, Srikakulam, Andhra Pradesh .