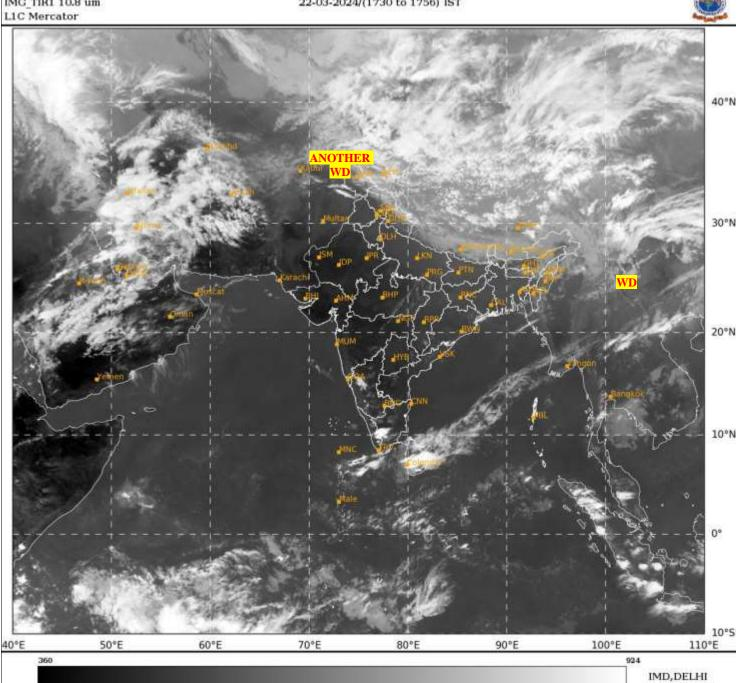


# भारत मौसम विज्ञान विभाग पृथ्वी विज्ञान मंत्रालय India Meteorological Department Ministry of Earth Sciences



# SATELLITE BULLETIN BASED ON SATELLITE IMAGERIES AND PRODUCTS 22.03.2024 TIME 1200 UTC

SAT: INSAT-3D IMG IMG\_TIR1 10.8 um L1C Mercator 22-03-2024/(1200 to 1226) GMT 22-03-2024/(1730 to 1756) IST



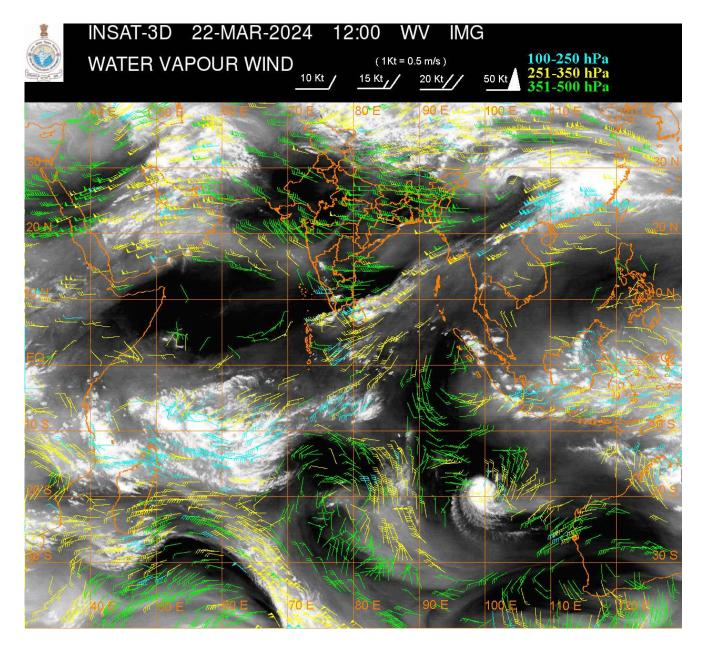
TCIN50 DEMS 221200 SATELLITE BULLETIN BASED ON INSAT-3D PIC OF 221200 UTC (.) REGION COVERED BETWEEN LAT 50.0°N TO 35.0°S AND LONG 30.0°E TO 125.0°E (.)

# **SALIENT FEATURES:-**

## **WESTERN DISTURBANCE:-**

SCT MULTILAYERED CLOUDS OVER NORTH-EAST STATES N MYANMAR & N/HOOD IN ASSW WD OVER THE AREA (.)

SCT MULTILAYERED CLOUDS OVER N PAK LADAKH J&K HP PJB N HARY IN ASSW ANOTHER WD OVER THE AREA (.)



#### **CLOUDS DESCRIPTION WITHIN INDIA:**

### **NORTH:-**

SCT LOW/MED CLOUDS WITH EMBDD MOD TO INT CONVTN OVER LADAKH NE UTRKND AND WK TO MOD CONVTN OVER J&K N HP N PJB NW UTRKND (.) SCT LOW/MED CLOUDS OVER S HP S UTRKND E UP (.)

#### **EAST:-**

SCT LOW/MED CLOUDS WITH EMBDD MOD TO INT CONVTN OVER EXT E ORS AND ISOL WK TO MOD CONVTN OVER NORTH SHWB SKM ARUPR ASSAM NAGA (.) SCT LOW/MED CLOUDS OVER CHTGH REST ORS REST NE STATES (.)

## **WEST:-**

SCT LOW/MED CLOUDS OVER W RAJ E MP MAHA (.)

## **SOUTH:-**

SCT LOW/MED CLOUDS WITH EMBDD ISOL WK TO MOD CONVTN OVER S KER WC COTL NW NIK EXT N COTL AP (.) SCT LOW/MED CLOUDS OVER TLNGN REST KRNTK RYLSM REST COTL AP N KER REST TN ANDAMAN ILS (.)

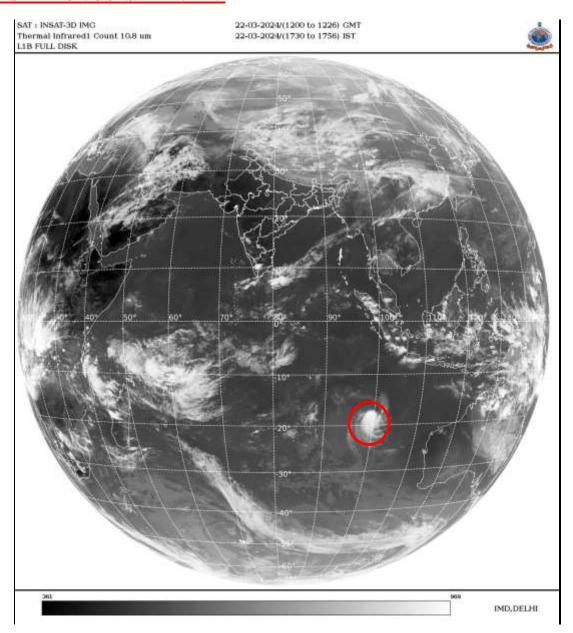
## **ARABIAN SEA:-**

SCT LOW/MED CLOUDS WITH EMBDD MOD TO INT CONVTN OVER COMORIN AREA (.)

## **BAY OF BENGAL & ANDAMAN SEA:-**

SCT LOW/MED CLOUDS WITH EMBDD MOD TO INT CONVTN OVER SW BAY AND ISOL WK TO MOD CONVTN OVER SE ADJ EC BAY (.)

#### **CLOUDS DESRIPTION OUTSIDE INDIA:**



## **VORTEX (NEVILLE) OVER SOUTH INDIAN OCEAN:-**

VORTEX (NEVILLE) OVER SOUTH INDIAN OCEAN (AREA G25) CENTERED NEAR 18.3S / 99.6E (.) INTENSITY T5.0/6.0 (.) ASSOCIATED MAXIMUM SUSTAINED WINDS OF 90-119 KTS (.) ASSTD BKN LOW/MED CLOUDS WITH EMBDD INT TO V INT CONVTN OVER AREA BET LAT 16.5S TO 22.0S LONG 97.0E TO 103.0E (.)

SCT LOW/MED CLOUDS WITH EMBDD MOD TO INT CONVTN OVER SRI LANAK TIBET CHINA MYANMAR W CAMBODIA SUMATRA MALAYSIA BORNEO JAVA ILS & SEA CELEBES ILS & SEA MADAGASCAR MOZAMBIQUE CHANNEL AND OVER INDIAN OCEAN BET EQ TO LAT 30.0S LONG 40.0E TO 90.0E (.)

TOO 22/1830 HRS IST=

NNNN

## **LEGEND:-**

	NORTH	J&K HP PJB HARY DLH UP UTRKND
REGION	EAST	BHR JHRKND CHTGH ORS WB SKM NORTH- EAST STATES
	WEST	RAJ MP GUJ MAHA GOA
	SOUTH	TLNGN AP KRNTK KER TN LKSDP ANDAMAN & NICOBAR ILS

	ISOL	ISOLATED (LESS THAN 25%)
CLOUD DISTRIBUTION	SCT	SCATTERED (25 TO 50%)
	BKN	BROKEN (51 TO 75%)
	SLD	SOLID (GREATER THAN 75%)
CLOUDS TOP	CTT	CLOUD TOP TEMPERATURE
TEMPERATURE	WK CONVTN	WEAK CONVECTION (CTT GREATER THAN –25□C)
CONVECTION	MOD CONVTN	MODERATE CONVECTION
	INT CONVTN	(CTT BETWEEN -25□C TO -40□C) INTENSE CONVECTION
	V INT CONVTN	
METEOROLOGICAL	ARUPR	(CTT LESS THAN -70□C) ARUNACHAL PRADESH
SUB- DIVISIONS, STATES & UNION TERITORIES	BHR	BIHAR
	СНТСН	CHHATTISGARH
TERITORIES	COTL AP	COASTAL ANDHRA PRADESH
	COTL KRNTK	COASTAL KARNATAKA
	COTL ORS	COASTAL ORISSA
	GUJ	GUJARAT
	GWB	GANGETIC WEST BENGAL
	HARY	HARYANA
	DLH	DELHI
	HP	HIMACHAL PRADESH
	J&K	JAMMU AND KASHMIR
	JHRKND	JHARKHAND
	KER	KERALA
	KKN	KONKAN
	LKSDP	LAKSHADWEEP
	M MAHA	MADHYA MAHARASHTRA
	MAHA	MAHARASHTRA
	MANI	MANIPUR
	MEGHA	MEGHALAYA
	MIZO	MIZORAM
	MP	MADHYA PRADESH
	MRTHWD	MARATHWADA
	NAGA	NAGALAND
	N COTL AP	NORTH COASTAL ANDHRA
	NIK	PRADESH NORTH INTERIOR KARNATAKA
	ORS	ORISSA
	PJB	PUNJAB
	RAJ	RAJASTHAN
	RYLSM	RAYALASEEMA
	SAU & KUTCH	SAURASHTRA & KUTCH
	SHWB	SUB-HIMALAYAN WEST BENGAL
	SIK	SOUTH INTERIOR KARNATAKA
	SKM	SIKKIM

	TLNGN	TELANGANA
	TN	TAMIL NADU
	TRP	TRIPURA
	UP	UTTAR PRADESH
	UTRKND	UTTARAKHAND
	VID	VIDHARBHA
	SHWB	SUB HIMALAYAN WEST BENGAL
	GWB	GANGETIC WEST BENGAL
	ARSEA	ARABIAN SEA
	ILS	ISLANDS
MISCELLANEOUS	ASSW	IN ASSOCIATION WITH
	ASSTD	ASSOCIATED
	LLC	LOW LEVEL CIRCULATION
	EMBDD	EMBEDDED
	N/HOOD	NEIGHBOURHOOD
	EXT	EXTREME